

Risk MAP: Wolf River Watershed Floodplain Update FEMA Region V

Watershed Map Update Kick-Off Meeting October 10, 2023





Meeting Agenda

- Introductions
- Risk MAP Overview
- Watershed Map Update Project Scope
- NFIP Overview
- Mitigation Overview
- Individual questions/discussion
- Close





Introductions

Zoom reminder

Risk MAP Project Team, Wisconsin Department of Natural Resources (WDNR)

- Fritz Statz- Project Lead
- Chris Olds Floodplain Engineer
- Emily Szajna Cooperating Technical Partner (CTP) Coordinator
- Sarah Rafajko NFIP (National Flood Insurance Program) Coordinator
- Ryan Pichler Regional Engineer, Outagamie County
- Hanna Johnson Regional Engineer, Waupaca County

Wisconsin Emergency Management (WEM)

Heather Thole– State Hazard Mitigation Officer



Introductions

- Federal Emergency Management Agency (FEMA)
 - Munib Ahmad Region V Engineer
 - Gabriel Jackson Region V Senior NFIP Specialist
 - Meghan Cuneo Region V Community Planner





The Vision for Risk MAP

FEMA's Risk Mapping, Assessment, and Planning (Risk MAP) program involves collaboration with State, Local, and Tribal entities to deliver <u>quality data</u> that increases <u>public awareness</u> and leads to <u>action that</u> <u>reduces risk</u> to life and property







Countywide Map Update Timeline Wolf River Watershed

- January 20, 2010: Waupaca Current Effective Mapping
 - Countywide Map Modernization Project
- July 22, 2010: Outagamie Current Effective Mapping
 - Countywide Map Modernization Project
- February 4 & 5, 2015: Discovery Meetings
 - Discussions on mapping needs
- October 10, 2023: Kick-off Meeting
 - Revisions to zone A and AE studies
- Estimated early 2027: Flood Risk Review Meeting
 - Hydraulic Modeling Completed, draft data made available to community officials
- Future efforts (yet to be funded) would include preliminary and final countywide FIRMS



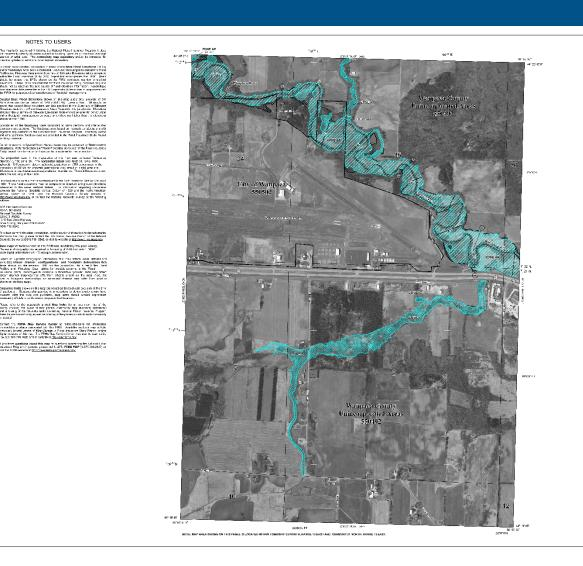


Current Floodplains

Surface Water Data Viewer

<u>FEMA's National</u> <u>Flood Hazard Layer</u> (NFHL) Viewer

FEMA Flood Map Service Center







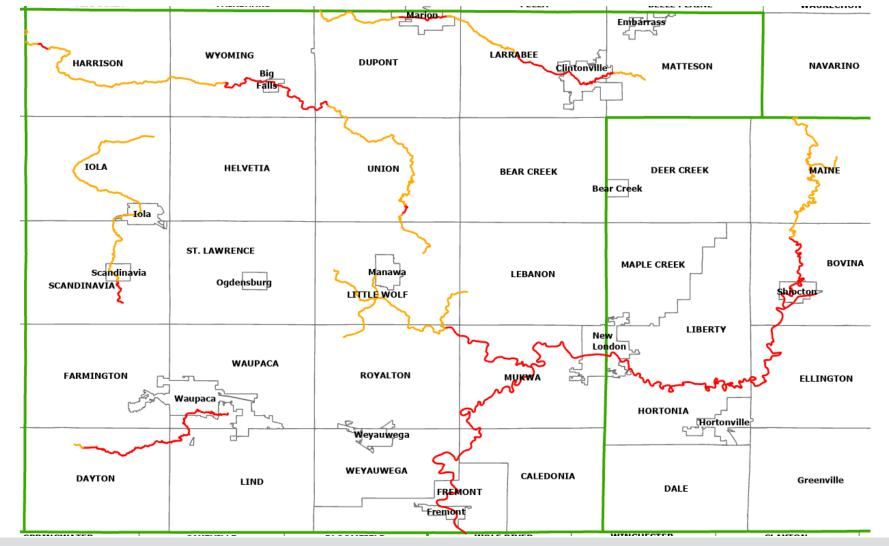
Countywide Map Update: Wolf River Watershed

- Areas on the existing Flood Insurance Rate Maps (FIRMs) will be updated. Goals are to:
 - Incorporate updated topographic data
 - Update current floodplain studies where needs were identified in discovery or where current studies are no longer valid.
 - Share updated work map products digitally with communities to identify potential issues prior to preliminary mapping.



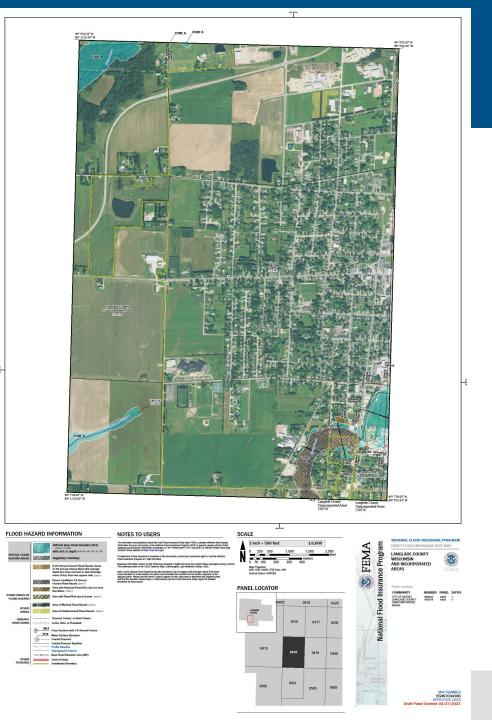
Studied Streams

- Updated approximate (Zone A) streams : 90.9 miles
- Updated detailed (Zone AE) streams: 94.8 miles





Work map example

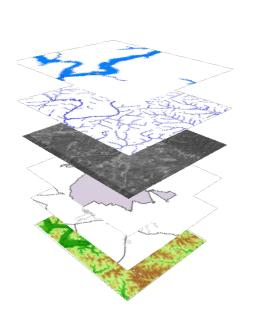






What data are we looking for from you?

Data listed below:



Transportation Layers	High Water Marks
Political Boundaries	Areas of Mitigation Interest





National Flood Insurance Program (NFIP)


- A voluntary program based on a mutual agreement between the Federal government and the local community:
 - In exchange for adopting and enforcing floodplain management ordinances, Federally-backed flood insurance is made available to community property owners and disaster assistance.

- NFIP Goals:
 - Reduce the loss of life and property caused by flooding
 - Reduce rising disaster relief costs caused by flooding
 - Maintain the natural and beneficial functions of the floodplains
 - Minimize business interruptions and other economic disruptions





Flood Insurance



- All buildings can experience flooding
- Homeowner policies do not cover flooding
- Floods are caused by many sources

Floodplains | Wisconsin DNR





National Flood Insurance Program (NFIP)-Participating/Non-Participating Communities

What kind of assistance or support would you benefit from related to the NFIP?

CID	Community Name	Init FHBM	Init FIRM	Current Effective Map Date	Reg-Emer Date
550493	BIG FALLS, VILLAGE OF	08/30/1974	01/20/2010	01/20/2010	08/24/2012
550494	CLINTONVILLE, CITY OF	07/30/1976	09/19/1984	01/20/2010	09/19/1984
550495	EMBARRASS, VILLAGE OF	12/17/1973	06/17/1986	01/20/2010	06/17/1986
550496	FREMONT, VILLAGE OF	11/30/1973	06/15/1977	01/20/2010	06/15/1977
550529	HORTONVILLE, VILLAGE OF	11/29/1974	07/02/1981	07/22/2010	07/02/1981
550497	IOLA, VILLAGE OF	06/07/1974	09/04/1985	01/20/2010	09/04/1985
550498	MANAWA, CITY OF	11/30/1973	05/04/1988	01/20/2010	05/04/1988
550499	MARION, CITY OF	06/07/1974	05/04/1988	01/20/2010	05/04/1988
550308	NEW LONDON, CITY OF	11/09/1973	03/15/1977	07/22/2010	03/15/1977
550302	OUTAGAMIE COUNTY *	01/31/1975	09/30/1977	01/20/2016	09/30/1977
550501	SCANDINAVIA, VILLAGE OF	08/30/1974	01/20/2010	01/20/2010	10/18/2017
550309	SHIOCTON, VILLAGE OF	05/31/1974	07/16/1981	07/22/2010	07/16/1981
550492	WAUPACA COUNTY*	08/15/1977	02/17/1978	01/20/2010	08/15/1977
550502	WAUPACA, CITY OF	12/28/1973	08/03/1989	01/20/2010	08/03/1989





National Flood Insurance Program (NFIP)-Participating/Non-Participating Communities

What kind of assistance or support would you benefit from related to the NFIP?

CID	Community	Policies	Insurance In Force	Total Paid Losses	Total Paid Amount
550493	BIG FALLS, VILLAGE OF	0	\$0	0	\$0
550494	CLINTONVILLE, CITY OF	5	\$1,217,000	8	\$95,949
550495	EMBARRASS, VILLAGE OF	1	\$1,000,000	0	\$0
550496	FREMONT, VILLAGE OF	11	\$2,053,000	10	\$3,767
550529	HORTONVILLE, VILLAGE OF	4	\$1,009,000	1	\$0
550497	IOLA, VILLAGE OF	0	\$0	0	\$0
550498	MANAWA, CITY OF	3	\$153,000	0	\$0

CID	Community	Policies	Insurance In Force	Total Paid Losses	Total Paid Amount
550499	MARION, CITY OF	2	\$207,000	0	\$0
550308	NEW LONDON, CITY OF	50	\$6,346,000	42	\$28,240
550302	OUTAGAMIE COUNTY *	57	\$16,399,000	19	\$144,887
550501	SCANDINAVIA, VILLAGE OF	0	\$0	0	\$0
550309	SHIOCTON, VILLAGE OF	20	\$2,529,000	8	\$6,527
550492	WAUPACA COUNTY*	43	\$6,999,000	29	\$93,064
550502	WAUPACA, CITY OF	2	\$271,000	0	\$0



Hazard Mitigation Planning Status

- Outagamie County's current All Hazards Mitigation Plan: 2017-2022
- Waupaca County's current All Hazards Mitigation Plan: 2021 -2026
- Benefits of mitigation planning
- Do you desire support with planning in the future?
 - FEMA, DNR and WEM can help
 - Hazard Mitigation Assistance Grants | FEMA.gov

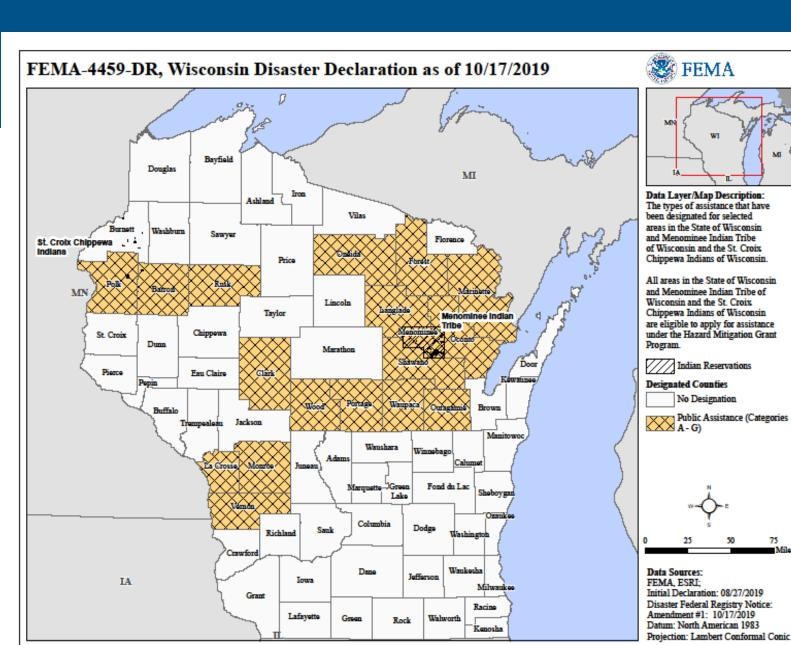




Disaster Assistance

Presidential Disaster
 Declarations resulting
 in Individual Assistance
 and/or Public Assistance
 being made available:

• 08/27/2019 : DR-4459

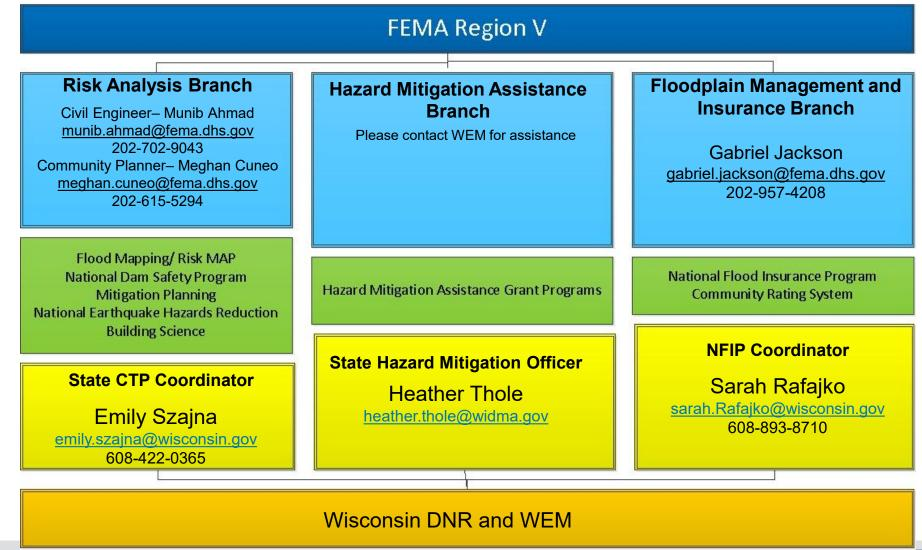


MapID 6fce5f6fcb61017191539hqprod





FEMA and State Contacts







Discussion & Questions

Engineering Methods materials and 30-day comment period

Questions



