# **SDWLP Environmental Review Guide**

Direct environmental review questions to <u>DNRCFELEnvironmentalReview@wisconsin.gov</u> Learn about the Environmental Loans programs and find guidance at <u>dnr.wi.gov/aid/eif.html</u>

The online Environmental Review (ER) module has been created to provide an efficient area for external applicants to provide and receive information related to the <u>National Environmental Policy Act</u> (NEPA)-like environmental review. The NEPA-like ER is a required aspect of receiving funding from the Safe Drinking Water Loan Program (SDWLP). The information below is an instructional walk through of the online ER module and additional information about the NEPA requirements.

#### Why SDWLP Requires an Environmental Review

The NEPA compliance SDWLP projects are, in part, federally funded; therefore, federal requirements apply. For SDWLP projects receiving Drinking Water State Revolving Funds (DWSRFs), the SDWLP must document the potential environmental impacts of projects and activities receiving assistance (40 CFR §35.3580 Environmental Review Requirements). For this reason, projects causing ground disturbance or building restoration, including siding or roof repair, must undergo a NEPA or "NEPA-like" review.

The SDWLP will accept a review completed by another federal funding source or regulatory agency. If one has not been previously conducted, the SDWLP requires that the applicant includes with or prior to the application, project site information and maps for all disturbance areas and staging areas. All standard SDWLP project maps should be as detailed as possible, be consistent with the plans and specifications, and clearly show the disturbance footprint(s) and surrounding area.

#### **Previously Conducted Environmental Review**

If another federal agency such as Community Development Block Grant, Rural Development, or the U.S. Department of Transportation is involved in funding any part of a project, their ER will satisfy SDWLP requirements for all or part of the project. If the previous review does not encompass the entire SDWLP project footprint, the remaining portion of the project must undergo the DNR's SDWLP environmental review process.

• Proof of any review completed by another federal funding agency or regulatory agency and its findings, along with support documentation including maps, must be attached in Section 1 of the ER module.

#### **DNR Review**

If another ER has not been completed, the applicant must fill out and submit all questions and materials listed in the online ER module in order to meet the requirement of a complete form. Once the ER has been submitted, the SDWLP will begin the DNR's review. If additional information is needed, the ER specialist will contact the applicant's consulting engineer or will notify the applicant and engineer of completion of the review. Once the review is complete, the SDWLP will publish a public notice and allow for public comment prior to funding the project.

#### Access

An applicant can access the ER module within the <u>online application system</u> once the Intent to Apply (ITA) has been approved. The ER module is submitted separately from the online loan application and allows for status updates.

#### Additional Permits

If your project exceeds one contiguous acre, a <u>construction site storm water permit</u> may be required. Please be aware of this potential requirement, and utilize the link provided to learn more about these permits and how they relate to your project.

DNR, Environmental Loans Section—CF/2, 101 S. Webster Street, PO Box 7921, Madison, WI 53707-7921 Page 1/16 PUB-CF-060 04/2024 Wisconsin DNR Environmental Loans Section CWFP 608-358-3330 SDWLP 608-720-0802 Program implementation details are outlined in chs. <u>NR 162</u> and <u>NR 166</u>. Wisc Adm. Code. <u>Legal notice</u>: This document is intended solely as guidance and does not contain any mandatory requirements except where requirements found in federal and <u>NR 162</u> and <u>NR 166</u>. Wisc Adm. Code. <u>Legal notice</u>: This document is intended solely as guidance and does not contain any mandatory requirements except where requirements found in federal and <u>NR 162</u> and <u>NR 166</u>. Wisc Adm. Code. <u>Legal notice</u>: This document is intended solely as guidance and does not contain any mandatory requirements except where requirements found in federal and <u>NR 162</u> and <u>NR 166</u>. Wisc Adm. Code. <u>Legal notice</u>: This document is intended solely as guidance and does not contain any mandatory requirements found in federal and <u>NR 162</u>. The total and <u>NR 162</u> and <u>NR 164</u> and <u>NR 164</u>



regulations or state statutes or administrative rules are referenced. Any regulatory decisions made by the Department of Natural Resources in any matter addressed by this guidance will be made by applying the governing federal regulations and state statutes and administrative rules to the relevant facts. The Wisconsin Department of Natural Resources provides equal opportunity in its employment, programs, services, and functions under an Affirmative Action Plan. If you have any questions, please write to Equal Opportunity Office, Department of Interior, Washington, D.C. 20240. This publication is offered in other formats upon request, call 608-267-9481.



#### Additional Permits cont'd

If project construction intersects a <u>waterway</u> or <u>wetland</u> you may need a permit for your project. Please be aware of this potential requirement and utilize the links provided to learn more about these permits and how they relate to your project.

#### Lead Service Line (LSL) Replacement Projects

All LSL projects should submit an ER through the online system. Any emergency replacements that would otherwise be an eligible replacement that was not included in the original submission should be sent directly to the SDWLP ER Team (<u>DNRCFELEnvironmentalReview@wisconsin.gov</u>) prior to breaking ground. Any replacement accomplished prior to an approved ER may be ineligible for reimbursement. It is helpful to include in the subject line if the ER is in relation to an emergency replacement.

#### **Contact Information**

Direct Safe Drinking Water Loan Program (SDWLP) environmental review questions to <u>DNRCFELEnvironmentalReview@wisconsin.gov</u>.

## **Starting an Environmental Review**

Select 'Environmental Review' in the top right menu.

 Wisconsin Department of Natural Resources

 Financial Assistance Application System

 Application
 Environmental Review
 Log Out

If you are just starting the environmental review process, select the 'Start a New Environmental Review' button.

🖍 Start New Environmental Review

If you are creating a new Environmental Review you need to have an Intent to Apply (ITA) submitted for the project. You can search for and select an existing ITA project in the interface.

Select Project				
Municipalities:	MILWAUKEE MSD	~	Program Type:	~
Project #:				
Q Search	C Clear			
Total record found:1			Refi	ine Search:

Once you have found the ITA you want to create an Environmental Review for, select the 'Add Project' button. This will take the user to the ER module.

Action	Municipality	Project No 12	SFY	Program type	Project Description	
+ Add Project	MILWAUKEE MSD	B222	2023	SDW	two two	

If a review already exists, you may select a review you've already created and edit an existing Environmental Review from the search list.

Action	Municipality	Program type 12	SFY	Status	Project No	Project Description	Start Date	Submitted on
Ø	MILWAUKEE MSD	SDWLP	2023	DRAFT	Proje	ects - 1	03-03-2022	
					B222	two two		
ß	MILWAUKEE MSD	SDWLP	2022	DRAFT	Proje	ects - 1	02-28-2022	
					3210-03	Testing		
Ø	MILWAUKEE MSD	SDWLP	2022	DRAFT	Proje	ects - 1	02-28-2022	
					123	TESTING		
Ø	MILWAUKEE MSD	SDWLP	2023	SUBMITTED	Proje	ects - 1	12-29-2021	12-29-2021 7:03 PM
					88889	9999		

#### **Environmental Review Form**

The ER module will display the project number, project description, and construction start and end dates associated with the Environmental Review. The questions within **Section 1: Project Information** are utilized to categorize and frame the Environmental Review of the project. The questions are used to further classify project activities as well as provide an opportunity to upload a completed NEPA-like review for some or part of the project area, if one has been conducted. The information in these questions is also collected in part during the NHI Public Portal Preliminary Assessment.

#### Section 1: Project Information screen:

Section 1: P	Project Information							
Municipality	MILWAUKEE MSD							
Program	CWF	Year 2022	Status	DRAFT				
							+	Add Project
Project No	Project Description					Construction Start Date	Construction End Date	Delete
3100-05	testing email template					02/26/2021	02/26/2022	
Does this project involve ground, siding or roof disturbance? <ul> <li>YES NO</li> <li>YES NO</li> <li>Will there be tree removal?</li> <li>YES NO</li> </ul>								
Has a state or federal agency, or certified firm, conducted a NEPA or NEPA-like environmental review for all or part of the project disturbance								
Was the review completed for the entire project disturbance footprint or only a portion of it?								
Please submit	the results of that review along v MB Max): Choose File N		tion.				① Upload I	Tile
Select put (50%	Choose File N						o opidad i	iic ii

In part A of **Section 2: Environmental Review**, the applicant is able to confine the scope of the project to broad categories to better define the review determination. Similarly, in part B of Section 2 the applicant is able to describe aspects of the project. However, if any areas within part B are not selected, because of anticipated "significant effect" or "significant controversy" then the project may need to go through an <u>environmental impact statement (EIS)</u> process, following the procedures set forth in <u>s. NR 150.30</u>, Wis. Adm. Code.

#### Section 2: Environmental Review

For step-by-step guidance on the Environmental Review Process please visit the SDWLP Environmental Review Guide.

\*Please note if your project exceeds one contiguous acre, a construction site storm water permit may be required. Please be aware of this potential requirement, and utilize the link provided to learn more about these permits and how they relate to your project.

A. The project(s) type is eligible for a Categorical Exclusion:

- i. C Rehabilitation of existing facilities,
- ii. 

  Replacement of existing water lines,
- iii.  $\Box$  Construction of ancillary facilities adjacent to or on the same property as existing facilities,
- iv. 🗆 Construction of new or minor ancillary facilities adjacent to or on the same property as existing facilities.

B. The municipality has indicated that all of the following are true:

i. 🗆 Project(s) that did not or are not expected to have a significant adverse effect on the quality of the human environment, individually or cumulatively.

- ii. Project(s) that did not or are not expected to have a significant adverse effect on any community including minority, low-income, and or any Federallyrecognized Indian tribe.
- iii. D Project(s) that did not or are not expected to cause significant public controversy.

#### **Section 3: Project Site Information**

Fill in locational information as well as a description of the land-use and habitat available. The habitat and land-use descriptions can be useful when reviewing the applicability of crosscutters for a project as well as for creating guidance for applicable crosscutters. Click the to add Activity, Town, Range and Section information.

Section 3: Project Site In	nformation				
Locations					
Provide the disturbance footp	print(s) location.			+	
Activity		Town	Range	Section	Delete
		N	East 🗸		×
Current Land Use Description:					
Habitat Description:					
Total Area (acres):	Enter acres				

#### Section 4: Environmental Impact Summary

Section 4 is a collection of NEPA crosscutters that are commonly utilized. If the information to be entered is not displayed, Click the +.

Section 4: Environmental Impact Summary

#### **Required (\*) Environmental Review Documentation**

All SDWLP projects causing **any** ground disturbance or building restoration (as described above) that have not undergone the environmental review process with another federal or regulatory agency, **must submit the following four (4) items** in the ER module.

The **Biological Resources** (\*) part in Section 4 is a representation of the Endangered Species Act and associated crosscutters. The evaluation of the impacts to Endangered Species can be initiated through the <u>Natural Heritage</u> <u>Inventory (NHI) Public Portal</u> or requesting an <u>Endangered Resources Review</u> by a professional within the Endangered Resources Review Program. The documents generated from these reviews can be uploaded as well as any other related documents.

Biological Resources				
	ublic Portal and it comes back with "A nd upload the pdf of the response.	An ER Review is needed to ensure compliance" send that repo	ort to	+
		ion for Planning and Consultation review (IPaC) through the U attached link to complete this action: IPaC: Home (fws.gov).	J.S. Fish and Wildlife Service	
Documentation				Delete
O NHI Public Portal				
Portal Review #				
Endangered Resource I	eview			
Endangered Resources Re	riew - Submit the NHI Public Portal Pre	eliminary Assessment Results. NHI portal		
Select pdf (50MB Max):	Choose File test.pdf		O Upload	File
File			De	elete
test.pdf				3

#### Item 1. Endangered Species Review

The required documentation is an Endangered Resources Preliminary Assessment. If the applicant has completed an Endangered Resources Review, the results will be accepted as well. Note: Endangered Species Reviews (including Preliminary Assessments) **are time sensitive**.

#### Required: either (A or B) and C

#### A. Endangered Resources Preliminary Assessment - Recommended

The <u>Natural Heritage Inventory (NHI) Public Portal</u> (guidance for use included below) allows municipalities to determine whether federally protected resources exist within the project area, online and free of charge

• Attach a PDF of the NHI Assessment summary in Section 4: Environmental Impact Summary – Biological Resources.

\*\*If the NHI Assessment results say "An ER Review is needed to ensure compliance" send the assessment to <u>DNRERReview@wi.gov</u> and attach the response to section 4.

#### B. Endangered Resources Review (ERR)

Requesting an <u>Endangered Resources Review (ERR)</u> is an option for projects that have known federally protected resources in or near the project site. Municipalities that are aware of existing resources may choose to skip the Preliminary Assessment (via the NHI Public Portal) and submit the <u>ERR Request (Form 1700-047)</u> to the department instead.

- The SDWLP Environmental Review Specialist will need a copy of this submitted form **and its corresponding response**, including any construction requirements, prior to closing.
- Attach in Section 4: Environmental Impact Summary Biological Resources.
- AND

#### C. Information for Planning and Consultation review (IPAC) – NEW – Guidance is below

Because this project is federally funded Information for Planning and Consultation review (IPaC) through the U.S. Fish and Wildlife Service is **required** to be submitted by the applicant. Please utilize the attached link to complete this action: <u>IPaC: Home (fws.gov)</u>

• Attach PDF in Section 4: Environmental Impact Summary – Biological Resources.

The **Historic Resources** (\*) **section** covers archaeological and historic crosscutters. The evaluation of these crosscutters often begins with the provision of a topographic map (which can be created on the Surface Water Data Viewer mapping tool [guidance for use included below]) with the project areas delineated on the map that is then submitted to the Wisconsin DNR Archaeologist. Additional relevant documentation can be uploaded to assist with the review or as a result of the review.

Historic Resources		
		+
Documentation		Delete
DNR Approval		
SHPO Approval		
Archaeological/Historical Rev	ew - Submit a 7.5 minute, 1:24,000 max scale USGS topo map(s) clearly delineating the disturbance footprint(s). Su	urface Water Data Viewer
Select pdf (50MB Max):	Choose File test.pdf	O Upload File
File		Delete
test.pdf		×

#### Item 2. Archeological/Historical Review

#### A. United States Geological Survey Topographic (USGS Topo) Map - Recommended

The municipality is advised to create and submit a USGS Topo map(s) to the DNR with or prior to the SDWLP Application submittal. Use the Surface Water Data Viewer mapping tool (guidance for use included <u>below</u>) to create a USGS Topo map(s).

• Submit in PDF format USGS 1:24,000 (max scale), 7.5 minute topo map(s) in Section 4: Environmental Impact Summary – Historical Resources section.

AND/OR

#### B. Cultural Resource Management (CRM) Firm

A cultural resource management firm can also be consulted instead of submitting a USGS Topo map, or at the request of the DNR archeologist.

• If a CRM firm is utilized, please consult with the Wisconsin Historical Society (WHS) or the SDWLP Environmental Review Specialist for a list of approved firms.

The **Important Farmland section** is tied to the Farmland Protection Policy Act, Pub. L. 97-98 NEPA crosscutter. This crosscutter targets "important farmlands, including lands identified with soils that are prime, unique, or statewide or locally important farmland, are subject to the provisions of the Farmland Protection Policy Act". This crosscutter is only applicable if your project is occurring on existing farmland that is considered prime, unique, or state and locally import farmlands and causes the farmland to be irreversibly converted. The <u>USDA Farmland Protection Policy Act (FPPA)</u> website for Wisconsin provides a guide to the applicability of this crosscutter to your project and how to develop the necessary project documentation. Check NA if this crosscutter does not apply to your project.

Important Farmland		
	ted occur within existing farmland, it is advisable to utilize the U.S. Department of Agriculture Farmland Protection Policy Act guidance provides that no action is required, please make sure to mark N/A.	+
Documentation		Delete
NRCS Map Farmland Conservation NA	Impact Rating	
Upload File. Select pdf (50MB Max):	Choose File test.pdf	load File
File test.pdf		Delete

The **Air Quality section** of this module is tied to the Clean Air Act crosscutter within NEPA. The application of this crosscutter is closely aligned with construction on facilities that require an <u>Air Permit</u>. This information is not applicable for most projects, however a <u>link</u> is provided with information about situations which may qualify. Check NA if this crosscutter does not apply to your project.

Air Quality		
	o construct, reconstruct, modify, relocate or replace an air pollution source, a Construction Permit from the Wisconsin DNR may provides that no action is required, please make sure to mark N/A.	+
Documentation		Delete
□ Air Permit		
Upload File.		
Select pdf (50MB Max):	Choose File test.pdf	oad File
File		Delete
test.pdf		×

The Environmental Justice Executive Order 12898 crosscutter as well as other crosscutters are addressed in this section. The **Socio-Economic Issues section** of this module can be better understood and summarized by EPA's <u>Environmental Justice Screening and Mapping Tool</u> (Version 2.0). This mapping tool captures a number of metrics within and near the project area.

Attach in Section 4: Environmental Impact Summary – Socio-Economic Issues

Socio-Economic Issues			
Utilize EPA's EJ Screen Map	ping tool to better understand environmental and demographic indicators for the project area.		+
Documentation		D	elete
Enter Text			
Upload File.			
Select pdf (50MB Max):	Choose File No file chosen	Opload File	•
File		Delete	9
ejscreen_SOE.pdf		×	
0			
Comment:			

The **Floodplains/Waterway/Wetland** (\*) **section** can be linked to a number of crosscutters within NEPA. These crosscutters include Wild and Scenic Rivers Act, Protection of Wetlands, Executive Order 11990, Flood Plain Management as well as pertinent Wisconsin rules and requirements related to floodplains, waterways and wetlands. The documents required in this section can be created on the Surface Water Data Viewer mapping tool (guidance for use included below) and uploaded to the ER module. The proximity of a project to a waterway, wetland, or floodplain may activate <u>permitting requirements</u> within the Wisconsin DNR as well as incorporate specific guidance to avoid damaging these resources. This mapping tool captures a number of metrics within and near the project area.

Floodplains/waterway/w	suariu		
	rrsects a Waterway or Wetland you may need a permit for your project. Please be aware of this potential requirement a o learn more about these permits and how they relate to your project.	and	+
Documentation		De	elete
Surface Water Data View Other	er Map		
Submit a wetlands/waterway	s map(s) clearly delineating the disturbance footprint(s). Surface Water Data Viewer		
Select pdf (50MB Max):	Choose File No file chosen	Opload File	
Submit a floodplain map(s)	elearly delineating the disturbance footprint(s). Surface Water Data Viewer		
Select pdf (50MB Max):	Choose File No file chosen	Opload File	

#### Items 3. & 4. Floodplain and Waterway/Wetland Review

Use the Surface Water Data Viewer (SWDV) mapping tool (guidance for use included below) to make wetland and floodplain maps.

 Attach a PDF of the maps in Section 4: Environmental Impact Summary – Floodplains/Waterway/Wetland section.

The **Section 5: News Release** portion of the review module is intended to satisfy the public involvement requirement of NEPA. If you have a connection of another funding source or another NEPA review a news release with affidavit or evidence of other forms of outreach can be uploaded, otherwise the environmental review specialist will create a news release.

Section 5: News Release							
If a news release has not been created for this project, a release will be created by DNR staff, published on the DNR Office of Communications website, and dispatched by the GovDelivery system.							
Public Notice Date	mm/dd/yyyy	Comment Period?	$\odot$ yes $\odot$ no				
Duration	$\odot$ 14 Days $\odot$ 30 Days	Comment Received?	$^{\circ}$ yes $^{\circ}$ no				
Public Notice Comment							
Select pdf (50MB Max): Choose File No file ch	osen		Upload File				

## **DNR Environmental Review**

The **Categorical Exclusion: Review Determination** portion of Section 2 is only able to be entered by Wisconsin DNR staff and will only be displayed after DNR staff complete their review. This is the final categorization of the project based on the information supplied by the applicant.

#### **Categorical Exclusions**

Many of the projects funded through the SDWLP, are considered "Categorically Excluded" because the project requires the replacement and or minor upgrade of existing infrastructure; however, a preliminary review is required to eliminate the possibility of extraordinary circumstances. If there are extraordinary circumstances, a more thorough review may be needed. For instance, if the replacement of existing infrastructure coincides with endangered species habitat or archeological/historical resources, the project may not be considered categorically excluded.

**Review Determination:** 

- i Exempt (Categorical Exclusion Type 1:6.204(a)(2)(iii) and/OR(iv).)
- ii. Categorical Exclusion (Categorical Exclusion Type 2:6.204(a)(1).)-No Construction Requirements
- iii. 🗆 Categorical Exclusion (Categorical Exclusion Type 2:6.204(a)(1).)-Construction Requirements
- iv. 🗆 Finding of No Significant Impact (FONSI)(Environmental assessments. 6.205)-No Construction Requirements
- v. 
  Finding of No Significant Impact (FONSI)(Environmental assessments. 6.205)-Construction Requirements
- vi. 
  Denvironmental Impact Statement(EIS) WDNR Environmental Analysis and Sustainability program(EAS)

The 'Resources Present' and 'Actions' drop-down menus as well as any guidance are only able to be entered by Wisconsin DNR staff and will only be displayed after DNR staff have completed their review. Once review is complete, the applicant can go back into the online ER module and view the Environmental Review required and recommended actions for the project. An email will be sent when the Environmental Review is complete giving the findings.

#### **Review Determination**

#### Categorically Excluded (CE):

A range of projects from no ground disturbance to projects involving the replacement or minor upgrade of existing infrastructure (Definition: 40 CFR 1508.4) that do not include extraordinary circumstances (6.204(b)(1-10)), Under 40 CFR Chapter 6: (6.204(a)(1)(i-v)(2)(i-x) and Subpart L – Drinking Water State Revolving Funds 35.3580€.

Environmental Assessment (EA):

All projects that cause ground disturbance and do not fall under a categorical exclusion, either because of the activities involved or because of any extraordinary circumstance, must submit an Environmental Information Document (EID) (Definition under 6.102 Title 40 Subchapter A Part 6).

• Finding of No Significant Impact (FONSI) An Environmental Assessment determining no significant environmental impact.

Environmental Impact Statement (EIS)

Projects with discovered (during the Environmental Assessment) or known impacts or are controversial.

## **Using the NHI Public Portal for SDWLP Funded Projects**

Endangered Species Reviews (including Preliminary Assessments) are time sensitive—some projects may be required to resubmit updated documentation.

#### **Endangered Resources Preliminary Assessment**

To do a review using the <u>Natural Heritage Inventory (NHI) Public Portal</u> that is online and free of charge, you will need to answer a few questions, **click YES for federal funding**, and create a polygon for the **entire disturbance footprint**.

• Standard SDWLP projects involving multiple disturbance footprints should conduct a review with a footprint that covers each disturbance footprint.

#### Results

The NHI Public Portal will pull data for the selected polygon(s) to determine if state or federally listed endangered species, habitats, or both are present and then return the findings. Include the results with the online ER module (including applications for LSL projects).

#### Further actions will be required to ensure compliance if the portal returns this message:

Results	
Endangered resources are present and th protected. Further actions are required Wisconsin's Endangered Species Law (s. Federal Endangered Species Act (16 USt should request an Endangered Resource	to ensure compliance with 29.604 Wis. Stats.) and the C ss 1531-43). Therefore you
Print/Save Results	Start over

## Using the Surface Water Data Viewer to Create Topo Maps and Surface Water Maps

The Surface Water Data Viewer (SWDV) is available at <u>dnr.wi.gov/topic/surfacewater/swdv/</u>.

### To draw a polygon for the project's disturbance footprint(s):

- 1. Click on the "Draw & Measure" tab then locate the "Draw on Map" tool and expand its list
- 2. Click the drop down on the "Draw" Tab to select the "Polygon"
- 3. Draw a custom shape on the map consistent with the plans and specs
- 4. Double click to finish the shape

Surface Water Data Viewer		Search	Q
Maps & Data Basic Tools Loc	cate & Identify Draw & Measure Additional Resources		
Show Layers Pan Print Por Basic Tools Dr Layers	T 1 2 Point Text Line Freehand C 0 0 0		2
+ Grant Locations	Freehand Shape Ellipse Circle Polygon Superior	PERMICHIGAN	land get

### To create a U.S. Geological Survey Topographic (USGS Topo) map:

1. Click "Show Layers" to access its list



- Check the box for "Administrative, Political & Cadastral and expand its list
- 5. Check the box for "PLSS" and expand its list, ensure that "Township and Section" checked

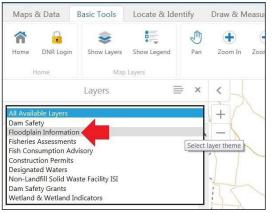
— 🕜 Administrative, Political & Cada	astral
— 🕑 PLSS	
🗹 🔲 Township	>
Section	>
Quarter-Quarter	>

- 2. Check the box for "Base Maps" and expand its list
- 3. Check the boxes for "Digital Topographic Map"

	Cities, Roads & Boundaries	_
	Surface Water	
	Public Lands	:[
	🖉 Digital Topographic Map	
+	Air Photos	

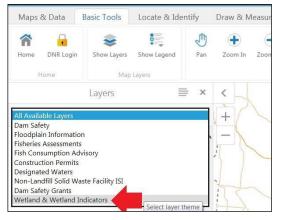
### To create a Floodplain map:

- 1. Click "Show Layers" to access its list
- 2. Click "All Available Layers" menu to expand its list
- 3. Select "Floodplain Information" layer



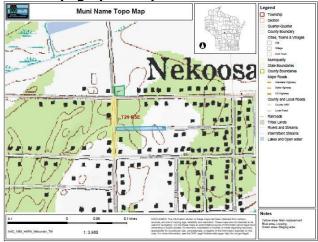
### To create a Wetland/Waterway map:

- 1. Click "Show Layers" to access its list
- 2. Click "All Available Layers" menu to expand its list
- 3. Select "Wetland & Wetland Indicators" layer

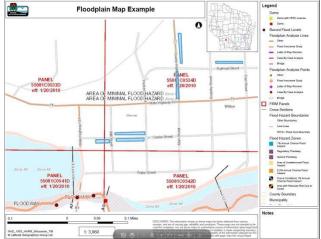


## **Examples of Completed Surface Water Data Viewer Maps**

#### USGS Topographic Map



#### Floodplain Map



#### Wetland Map



## **Using IPaC to Create Species Document**

The Information for Planning and Consultation system is located: https://ipac.ecosphere.fws.gov/

You will need to create an account with IPaC – Click the 'log in' button and then the 'log in with login.gov' button.



LOG IN WITH **UOGIN.GOV** 

You can create an account – you can use this log in for multiple municipalities and future years.

#### 1. Find your city



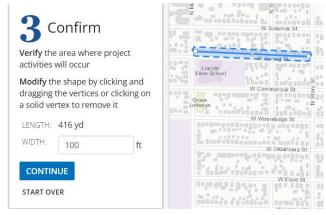
#### 2. Define area

Pick what works for your project and draw your project area (to end drawing you can double click) or select upload shape file if you have one.



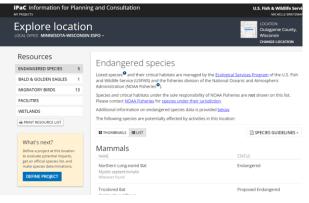
#### 3. Confirm

After you have your area drawn select Continue.



#### 4. Explore Location

This will bring up what endangered species may be in the area, select Define Project.



## **5. Define your project, then Save** Define project

0
g of this project.

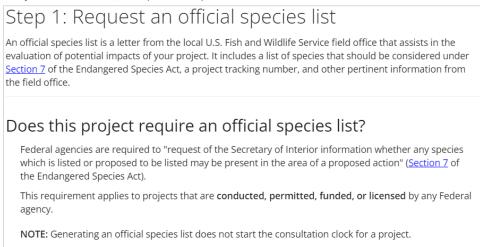
#### 6. Click Start Review

T HOME REGULATORY REVIEW	LOCAL OFFICE MINNESOTA-WISCONSIN ESFO
opleton	What's next?
Street Project	ESA REVIEW Review this project's effects on listed
	species <sup>9</sup> pursuant to the Endangered Species Act (ESA), as part of the overall regulatory review.
No. of the second secon	START REVIEW
Linch Linch 2111 States and States	SPECIES LIST To request an official species list, including
W.Comerca St. St. Statute and St.	updated lists, please select the 'Start Review' button.

#### 7. Click Continue to complete steps 1, 2, and 4. You can skip step 3.

### Step-by-step consultation process

#### Step 1. Select 'Yes, Request A Species List'



YES, REQUEST A SPECIES LIST SKIP / DOES NOT APPLY

#### Some information to help answer some of the questions:

The project is being funded by a federal agency and the special project authorities is:

~

☑ BIPARTISAN INFRASTRUCTURE LAW (BIL) (OTHER)

### Tell us about the lead agency for the project

What kind of organization is the lead agency for this project?

State Agency

#### Who is the lead agency?

Wisconsin Department of Natural Resources

#### When selecting a project type most SDWLP projects start with 'Water Supply...'

elect your project type	
elect the broad category or "purpose" for doing the work (e.g., housing, transportation, etc.) that is m	iost applicable to you
roject. Details about on-the-ground activities should be provided in the project description box.	
water sup <mark></mark> oly Facility - Desalination Plant Ops	REQUIRED
Water Supply Facility - Desalination Plant Ops	
Water Supply Facility - Diversions	
Water Supply Facility - Maintenance / Modification	
Water Supply Facility - New Constr	
Water Supply Facility - Withdrawal - Groundwater	
Water Supply Facility - Withdrawal - Surface	
Water Supply Pipeline - Maintenance/Modification - Above Ground	
Water Supply Pipeline - Maintenance/Modification - Below Ground	
Water Supply Pipeline - New Constr - Above Ground	
Water Supply Pipeline - New Constr - Below Ground	

NEXT STEP: DETERMINATION KEYS

Step 2. Answer the questions based on your project.

Step 2: Evaluate determination keys

You only need to complete the following 2 keys:

- Minnesota-Wisconsin Federal Endangered Species Determination Key
- Northern Long-eared Bat Range-wide Determination Key

#### **Contact Information**

Direct Safe Drinking Water Loan Program (SDWLP) environmental review questions to <u>DNRCFELEnvironmentalReview@wisconsin.gov</u>