

Wisconsin Department of Natural Resources

Mr. Matt Thompson 1300 W. Clairmont Avenue Eau Claire, WI 54701









Subject:

Post Closure Modification Notification Wausau Center Mall – Former 301 Washington Street, Wausau, WI BRRTS#03-37-587769

Dear Matt:

The above referenced site was closed by the WDNR on April 7, 2022, with continuing obligations. The case closure letter from WDNR included as Attachment A noted the following:

- Soil contamination remains on the property. If soil in the location(s) identified is excavated in the future, the property owner or right of way holder at the time of excavation must sample and analyze the excavated soil. If sampling confirms that contamination is present, the property owner or right of way holder at the time of excavation will need to determine if the material is considered solid waste and ensure that any storage, treatment or disposal complies with applicable standards and rules. Contaminated soil may be managed under Wis. Admin. Code ch.NR 718. In addition, all current and future property owners, occupants and right of way holders need to be aware that excavation of the contaminated soil may pose an inhalation and direct contact hazard; special precautions may be needed to prevent a threat to human health.
- The site was closed with a barrier or cover. This impervious barrier shall be maintained in compliance with the enclosed maintenance plan, dated December 28, 2021. The purpose of the cover is to minimize the infiltration of water through contaminated soil and prevent direct contact with residual soil contamination that might otherwise pose a threat to human health

The closure letter required notification to the WDNR for any proposed changes to the barrier or cover. REI on behalf of WOZ, Inc. is notifying WDNR that there is an intent to make changes to the property. Specifically, WOZ, Inc. will be redeveloping the former Wausau Center Mall. The property has been re-platted for the redevelopment of streets and parcels. The property to be redeveloped back into the streets has been dedicated to the City upon recording of the plat. The first portion of this re-development is the transfer of ownership of Lot 4, Alexander Davis Plat. The plat map included as Attachment B reveals the Lots of the former parcel as well as proposed streets which were dedicated to the public.



RESPONSIVE. EFFICIENT. INNOVATIVE.

4080 N. 20th Avenue Wausau, WI 54401 715-675-9784 REIengineering.com Attachment C is a rendering from the City's engineer, Becher Hoppe which is a 30% complete plan rendering showing the phases of the development along with the schedule for reconstruction of utilities and streets. WOZ, Inc. is working with a construction company to remove the concrete surface of the former mall in Lot 4 and a portion of Lot 5 along with 2nd, 3rd, and Jackson Streets. Construction start date will be on or after March 27, 2023.

After the concrete cap is removed, portions of Lot3, Lot 4 and Lot 6 will be excavated Lot 4 will be the first part of the work to excavate and begin the construction of the Foundry on 3rd Street to be built by T. Wall Enterprises Management and improvements to HOM Furniture building by the Ghidorzi team. This property transfer has not yet taken place and thus WOZ, Inc. is still the owner of the mall property other than the property re-dedicated to the City for reestablishment of streets.

Attachment D identifies the areas for proposed removal of concrete cap for the Lot 3, 4, 6, and streets redevelopment. Once the site redevelopment is completed, there will be updated documentation including cap maintenance plans for the individual parcels that will be owned by T. Wall Enterprises Management, LLC, The City of Wausau, and parcels remaining in WOZ, Inc. ownership at this time. The soil management plans being finalized as we learn more about the construction impacts. REI will conduct oversight of the management of impacted soils. Sampling will be completed to verify soil conditions. Some portion of contaminated soil will be stockpiled on concrete on Lot 3 to be used for backfill once building foundations for Lot 4 have been constructed. The majority of contaminated soil is planned to be transported to the Marathon County solid waste landfill. However, due to the large quantity of soil to be removed, some soil may also be transported to Lincoln County landfill depending on timing. Clean soil will be stockpiled on Lot 5 and will be used for backfilling during construction.

Attachment E is the soil erosion control plan mapping completed by Becher Hoppe for the City of Wausau.

Once the site work is completed, REI will provide a post construction documentation report including soil management and updated cover conditions. Thank you for your assistance and please contact REI with any questions you may have at (715) 675-9784 or klassa@reiengineering.com

Sincerely,

REI Engineering, Inc.

famely lasse

Ken Lassa, P.S.

Senior Consultant/Vice President

Attachments

cc: WOZ, Inc., Mr. Dave Eckmann

WOZ, Inc., Chuck Ghidorzi

City of Wausau, Mr. Eric Lindman

T. Wall Enterprises Management, Inc., Mr. Nick Patterson

State of Wisconsin Department of Natural Resources PO Box 7921, Madison WI 53707-7921 dnr.wi.gov

Technical Assistance, Environmental Liability Clarification or Post-Closure Modification Request

Form 4400-237 (R 12/18)

Page 1 of 7

Notice: Use this form to request a written response (on agency letterhead) from the Department of Natural Resources (DNR) regarding technical assistance, a post-closure change to a site, a specialized agreement or liability clarification for Property with known or suspected environmental contamination. A fee will be required as is authorized by s. 292.55, Wis. Stats., and NR 749, Wis. Adm. Code., unless noted in the instructions below. Personal information collected will be used for administrative purposes and may be provided to requesters to the extent required by Wisconsin's Open Records law [ss. 19.31 - 19.39, Wis. Stats.].

Definitions

- "Property" refers to the subject Property that is perceived to have been or has been impacted by the discharge of hazardous substances.
- "Liability Clarification" refers to a written determination by the Department provided in response to a request made on this form. The response clarifies whether a person is or may become liable for the environmental contamination of a Property, as provided in s. 292.55, Wis. Stats.
- "Technical Assistance" refers to the Department's assistance or comments on the planning and implementation of an environmental investigation or environmental cleanup on a Property in response to a request made on this form as provided in s. 292.55, Wis. Stats.
- "Post-closure modification" refers to changes to Property boundaries and/or continuing obligations for Properties or sites that received closure letters for which continuing obligations have been applied or where contamination remains. Many, but not all, of these sites are included on the GIS Registry layer of RR Sites Map to provide public notice of residual contamination and continuing obligations.

Select the Correct Form

This from should be used to request the following from the DNR:

- Technical Assistance
- Liability Clarification
- Post-Closure Modifications
- Specialized Agreements (tax cancellation, negotiated agreements, etc.)

Do not use this form if one of the following applies:

- Request for an **off-site liability exemption or clarification** for Property that has been or is perceived to be contaminated by one or more hazardous substances that originated on another Property containing the source of the contamination. Use DNR's Off-Site Liability Exemption and Liability Clarification Application Form 4400-201.
- Submittal of an Environmental Assessment for the Lender Liability Exemption, s 292.21, Wis. Stats., if no response or review by DNR is requested. Use the Lender Liability Exemption Environmental Assessment Tracking Form 4400-196.
- Request for an exemption to develop on a historic fill site or licensed landfill. Use DNR's Form 4400-226 or 4400-226A.
- Request for closure for Property where the investigation and cleanup actions are completed. Use DNR's Case Closure GIS Registry Form 4400-202.

All forms, publications and additional information are available on the internet at: dnr.wi.gov/topic/Brownfields/Pubs.html.

Instructions

- 1. Complete sections 1, 2, 6 and 7 for all requests. Be sure to provide adequate and complete information.
- 2. Select the type of assistance requested: Section 3 for technical assistance or post-closure modifications, Section 4 for a written determination or clarification of environmental liabilities; or Section 5 for a specialized agreement.
- 3. Include the fee payment that is listed in Section 3, 4, or 5, unless you are a "Voluntary Party" enrolled in the Voluntary Party Liability Exemption Program **and** the questions in Section 2 direct otherwise. Information on to whom and where to send the fee is found in Section 8 of this form.
- 4. Send the completed request, supporting materials and the fee to the appropriate DNR regional office where the Property is located. See the map on the last page of this form. A paper copy of the signed form and all reports and supporting materials shall be sent with an electronic copy of the form and supporting materials on a compact disk. For electronic document submittal requirements see: http://dnr.wi.gov/files/PDF/pubs/rr/RR690.pdf

The time required for DNR's determination varies depending on the complexity of the site, and the clarity and completeness of the request and supporting documentation.

Technical Assistance, Environmental Liability Clarification or Post-Closure Modification Request Form 4400-237 (R 12/18) Page 2 of 7

Section 1. Contact and Reci	pient Information				
Requester Information					
			e modification review, that his or her liability b 7. DNR will address its response letter to this		
Last Name	First	MI	Organization/ Business Name		
Lindman	Eric		City of Wausau		
Mailing Address	•		City	State	ZIP Code
407 Grant Street			Wausau	WI	54403-4783
Phone # (include area code)	Fax # (include area code)		Email		
(715) 261-6745			Eric.Lindman@ci.wausau.wi.us		
The requester listed above: (sele	ect all that apply)				
Is currently the owner		İ	Is considering selling the Property		
Is renting or leasing the Property			Is considering acquiring the Property		
Is a lender with a mortgag	ee interest in the Property				
Other. Explain the status of	of the Property with respect to	o the a	applicant:		
			-establishment of Streets. A separate su nce plan once redevelopment is complete		l will be sent
Contact Information (to be	contacted with questions	about	this request)	ct if sar	me as requester
Contact Last Name	First	MI	Organization/ Business Name		
Lindman	Eric		City of Wausau		_
Mailing Address			City	State	ZIP Code
407 Grant Street			Wausau	WI	54403-4783
Phone # (include area code)	Fax # (include area code)		Email		
(715) 261-6745		Eric.Lindman@ci.wausau.wi.us			
Environmental Consultan					
Contact Last Name	First	MI	Organization/ Business Name		
Lassa	Kenneth	J	REI Engineering, Inc.	T	T=-= - ·
Mailing Address			City	State	ZIP Code
4080 N. 20th Avenue			Wausau	WI	54401
Phone # (include area code)	Fax # (include area code)		Email		
(715) 675-9784	(715) 675-4060		klassa@reiengineering.com		
Property Owner (if different			One or in attent Descines and Name		
Contact Last Name	First	MI	Organization/ Business Name		
Eckmann	David		WOZ, Inc.	TO4 1	Tain o
Mailing Address			City	State	ZIP Code
209 W. Washington Street	I= ""		Wausau	WI	54403
Phone # (include area code)	Fax # (include area code)		Email		
(715) 845-6231			deckmann@wausauchamber.com		

Form 4400-237 (R 12/18) Page 3 of 7

Section 2. Property Inform	ation		I=	
Property Name			FID No. (if	known)
Wausau Center Mall - For			73705346	50
BRRTS No. (if known)		Parcel Identification	on Number	
02-37-587769			ies - see attached	
Street Address		City		State ZIP Code
301 Washington Street		Wausau		WI 54403
County	Municipality where the Property is loca		Property is composed of:	Property Size Acres
Marathon		au	Single tax Multiple to parcels	37
 Is a response needed by a plan accordingly. 	specific date? (e.g., Property closing d	late) Note: Most re	quests are completed with	in 60 days. Please
○ No				
Date request	ed by:03/27/2023			
con	OZ, Inc. is planning to remove conc taminated soil for building on Bloo provements for Children's Imaginar	ck 4 and 2nd, 3rd	l and Jackson Streets an	d area of
2. Is the "Requester" enrolled	as a Voluntary Party in the Voluntary F	Party Liability Exer	nption (VPLE) program?	
No. Include the fee th	at is required for your request in Sec	ction 3, 4 or 5.		
I	separate fee. This request will be bille	•	gh the VPLE Program.	
Section 3. Technical A Section 4. Liability Cla	n Section 3, 4 or 5 which correspond ssistance or Post-Closure Modificati rification; or Section 5. Specialized Achical Assistance or Post-Closure	ions; Agreement.	request:	
	ssistance requested: [Numbers in bra		ONR Use]	
No Further Action I to an immediate ac	_etter (NFA) (Immediate Actions) - NR tion after a discharge of a hazardous s	708.09, [183] - Ir ubstance occurs. (nclude a fee of \$350. Use Generally, these are for a d	for a written response one-time spill event.
	stigation Work Plan - NR 716.09, [135]		•	•
Review of Site Inve	stigation Report - NR 716.15, [137] - I	nclude a fee of \$	1050.	
Approval of a Site-S	Specific Soil Cleanup Standard - NR 72	0.10 or 12, [67] -	Include a fee of \$1050.	
Review of a Remed	dial Action Options Report - NR 722.13,	[143] - Include a	a fee of \$1050.	
Review of a Remed	dial Action Design Report - NR 724.09,	[148] - Include a	fee of \$1050.	
Review of a Remed	dial Action Documentation Report - NR	724.15, [152] - I n	clude a fee of \$350	
Review of a Long-te	erm Monitoring Plan - NR 724.17, [25]	- Include a fee o	f \$425.	
Review of an Opera	ation and Maintenance Plan - NR 724.1	3, [192] - Include	e a fee of \$425.	
Other Technical Assistance	ce - s. 292.55, Wis. Stats. [97] (For requ	uest to build on an	abandoned landfill use Fo	orm 4400-226)
Schedule a Technical Assistance Meeting - Include a fee of \$700. Hazardous Waste Determination - Include a fee of \$700.				
	sistance - Include a fee of \$700. Expl		an attachment.	
Post-Closure Modification	s - NR 727, [181]			
	fications: Modification to Property boun e GIS Registry. This also includes remo			
Include a fee of	\$300 for sites with residual soil contam	nination; and		
☐ Include a fee of obligations.	f \$350 for sites with residual groundwat	er contamination,	monitoring wells or for vap	or intrusion continuing

Attach a description of the changes you are proposing, and documentation as to why the changes are needed (if the change to a Property, site or continuing obligation will result in revised maps, maintenance plans or photographs, those documents may be submitted later in the approval process, on a case-by-case basis).

Page 4 of 7

Form 4400-237 (R 12/18)

Skip Sections 4 and 5 if the technical assistance you are requesting is listed above and complete Sections 6 and 7 of this

Section 4 Pequest for Liability Clarification
Section 4 Request for Liability Clarification

Section 4. Request for Liability Clarification
Select the type of liability clarification requested. Use the available space given or attach information, explanations, or specific questions that you need answered in DNR's reply. Complete Sections 6 and 7 of this form. [Numbers in brackets are for DNR Use]
"Lender" liability exemption clarification - s. 292.21, Wis. Stats. [686]
❖ Include a fee of \$700.
Provide the following documentation:
(1) ownership status of the real Property, and/or the personal Property and fixtures;
(2) an environmental assessment, in accordance with s. 292.21, Wis. Stats.;
(3) the date the environmental assessment was conducted by the lender;
(4) the date of the Property acquisition; for foreclosure actions, include a copy of the signed and dated court order confirming the sheriff's sale.
(5) documentation showing how the Property was acquired and the steps followed under the appropriate state statutes.
(6) a copy of the Property deed with the correct legal description; and,
(7) the Lender Liability Exemption Environmental Assessment Tracking Form (Form 4400-196).
(8) If no sampling was done, please provide reasoning as to why it was not conducted. Include this either in the accompanying environmental assessment or as an attachment to this form, and cite language in s. 292. 21(1)(c)2.,hi., Wis. Stats.:
h. The collection and analysis of representative samples of soil or other materials in the ground that are suspected of being contaminated based on observations made during a visual inspection of the real Property or based on aerial photographs, or other information available to the lender, including stained or discolored soil or other materials in the ground and including soil or materials in the ground in areas with dead or distressed vegetation. The collection and analysis shall identify contaminants in the soil or other materials in the ground and shall quantify concentrations.
i. The collection and analysis of representative samples of unknown wastes or potentially hazardous substances found on the real Property and the determination of concentrations of hazardous waste and hazardous substances found in tanks, drums or other containers or in piles or lagoons on the real Property.
Representative" liability exemption clarification (e.g. trustees, receivers, etc.) - s. 292.21, Wis. Stats. [686]
❖ Include a fee of \$700.
Provide the following documentation:
(1) ownership status of the Property;
(2) the date of Property acquisition by the representative;
(3) the means by which the Property was acquired;
(4) documentation that the representative has no beneficial interest in any entity that owns, possesses, or controls the Property;
(5) documentation that the representative has not caused any discharge of a hazardous substance on the Property; and
(6) a copy of the Property deed with the correct legal description.
Clarification of local governmental unit (LGU) liability exemption at sites with: (select all that apply)
hazardous substances spills - s. 292.11(9)(e), Wis. Stats. [649];
Perceived environmental contamination - [649];
hazardous waste - s. 292.24 (2), Wis. Stats. [649]; and/or
solid waste - s. 292.23 (2), Wis. Stats. [649].
Include a fee of \$700, a summary of the environmental liability clarification being requested, and the following:
(1) clear supporting documentation showing the acquisition method used, and the steps followed under the appropriate state statute(s).
(2) current and proposed ownership status of the Property;
(3) date and means by which the Property was acquired by the LGU, where applicable;
(4) a map and the ¼, ¼ section location of the Property;
(5) summary of current uses of the Property;
(6) intended or potential use(s) of the Property;

(7) descriptions of other investigations that have taken place on the Property; and (8) (for solid waste clarifications) a summary of the license history of the facility.

Form 4400-237 (R 12/18) Page 5 of 7

Lease liability clarification - s. 292.55, Wis. Stats. [646]

- ❖ Include a fee of \$700 for a single Property, or \$1400 for multiple Properties and the information listed below:
- (1) a copy of the proposed lease;
- (2) the name of the current owner of the Property and the person who will lease the Property;
- (3) a description of the lease holder's association with any persons who have possession, control, or caused a discharge of a hazardous substance on the Property;
- (4) map(s) showing the Property location and any suspected or known sources of contamination detected on the Property;
- (5) a description of the intended use of the Property by the lease holder, with reference to the maps to indicate which areas will be used. Explain how the use will not interfere with any future investigation or cleanup at the Property; and
- (6) all reports or investigations (e.g. Phase I and Phase II Environmental Assessments and/or Site Investigation Reports conducted under s. NR 716, Wis. Adm. Code) that identify areas of the Property where a discharge has occurred.

General or other environmental liability clarification - s. 292.55, Wis. Stats. [682] - Explain your request below.

❖ Include a fee of \$700 and an adequate summary of relevant environmental work to date.

No Action Required (NAR) - NR 716.05, [682]

❖ Include a fee of \$700.

Use where an environmental discharge has or has not occurred, and applicant wants a DNR determination that no further assessment or clean-up work is required. Usually this is requested after a Phase I and Phase II environmental assessment has been conducted; the assessment reports should be submitted with this form. This is not a closure letter.

Clarify the liability associated with a "closed" Property - s. 292.55, Wis. Stats. [682]

Include a fee of \$700.

- Include a copy of any closure documents if a state agency other than DNR approved the closure.

Use this space or attach additional sheets to provide necessary information, explanations or specific questions to be answered by the DNR. The site was investigated and closed on April 7, 2022 with residual soil contamination. The closure also required a cover or barrier over residual contamination. The purpose of this correspondence is to notify WDNR in advance as required in the closure letter that the cap will be removed, a soil management plan will determine soil to be handled as solid waste and will be transported to a licensed landfill. Clean soil will be managed on site. The proposed construction for 2023 and 2024 is for a development that will cover the entire block 4 with 2nd Street, 3rd Street and Jackson Streets to be reestablished. Concrete along north side of HOM Furniture building will also be removed for building facade and improvements for the Children's Imaginarium on the northwest corner of the HOM Furniture building.

REI will work with WOZ, Inc. and the City of Wausau to properly manage soil for the site redevelopment plans. Documentation of site redevelopment will be provided to WDNR and updated soil registry and cap maintenance plan for any remaining residual soil contamination.

Section 5. Request for a Specialized Agreement

Select the type of agreement needed. Include the appropriate draft agreements and supporting materials. Complete Sections 6 and 7 of this form. More information and model draft agreements are available at: dnr.wi.gov/topic/Brownfields/lgu.html#tabx4.

Tax cancellation agreement - s. 75.105(2)(d), Wis. Stats. [654]

Include a fee of \$700, and the information listed below:

(1) Phase I and II Environmental Site Assessment Reports,

(2) a copy of the Property deed with the correct legal description.

Agreement for assignment of tax foreclosure judgement - s.75.106, Wis. Stats. [666]

Include a fee of \$700, and the information listed below:

(1) Phase I and II Environmental Site Assessment Reports,

(2) a copy of the Property deed with the correct legal description.

Negotiated agreement - Enforceable contract for non-emergency remediation - s. 292.11(7)(d) and (e), Wis. Stats. [630]

- Include a fee of \$1400, and the information listed below:
 - (1) a draft schedule for remediation; and,
 - (2) the name, mailing address, phone and email for each party to the agreement.

Form 4400-237 (R 12/18)

Page 6 of 7

Section 6. Other information Submitted	
Identify all materials that are included with this request.	
Send both a paper copy of the signed form and all reports and sup and all reports, including Environmental Site Assessment Reports	porting materials, and an electronic copy of the form , and supporting materials on a compact disk.
Include one copy of any document from any state agency files that request. The person submitting this request is responsible for con reports or information.	you want the Department to review as part of this tacting other state agencies to obtain appropriate
Phase I Environmental Site Assessment Report - Date:	
Phase II Environmental Site Assessment Report - Date:	
Legal Description of Property (required for all liability requests and s	pecialized agreements)
Map of the Property (required for all liability requests and specialized	d agreements)
Analytical results of the following sampled media: Select all that app	ly and include date of collection.
Groundwater Soil Sediment Other me	dium - Describe:
Date of Collection:	
A copy of the closure letter and submittal materials	
☐ Draft tax cancellation agreement	
☐ Draft agreement for assignment of tax foreclosure judgment	
Other report(s) or information - Describe:	
For Property with newly identified discharges of hazardous substances only been sent to the DNR as required by s. NR 706.05(1)(b), Wis. Adm. Code?	: Has a notification of a discharge of a hazardous substance
Yes - Date (if known):	
Note: The Notification for Hazardous Substance Discharge (non-emergence dnr.wi.gov/files/PDF/forms/4400/4400-225.pdf.	y) form is available at:
Section 7. Certification by the Person who completed this form	
I am the person submitting this request (requester)	
I prepared this request for: Eric Lindman	
Requester Name	
I certify that I am familiar with the information submitted on this request, and true, accurate and complete to the best of my knowledge. I also certify I hav this request.	that the information on and included with this request is e the legal authority and the applicant's permission to make
1/	
Genfler	Date Signed
Signature /	Date Signed
Senior Consultant	(715) 675-9784
Title	Telephone Number (include area code)

Form 4400-237 (R 12/18)

Page 7 of 7

Section 8. DNR Contacts and Addresses for Request Submittals

Send or deliver one paper copy and one electronic copy on a compact disk of the completed request, supporting materials, and fee to the region where the property is located to the address below. Contact a <u>DNR regional brownfields specialist</u> with any questions about this form or a specific situation involving a contaminated property. For electronic document submittal requirements see: http://dnr.wi.gov/files/PDF/pubs/rr/RR690.pdf.

DNR NORTHERN REGION

Attn: RR Program Assistant Department of Natural Resources 223 E Steinfest Rd Antigo, WI 54409

DNR NORTHEAST REGION

Attn: RR Program Assistant Department of Natural Resources 2984 Shawano Avenue Green Bay WI 54313

DNR SOUTH CENTRAL REGION

Attn: RR Program Assistant Department of Natural Resources 3911 Fish Hatchery Road Fitchburg WI 53711

DNR SOUTHEAST REGION

Attn: RR Program Assistant Department of Natural Resources 2300 North Martin Luther King Drive Milwaukee WI 53212

DNR WEST CENTRAL REGION

Attn: RR Program Assistant Department of Natural Resources 1300 Clairemont Ave. Eau Claire WI 54702



Note: These are the Remediation and Redevelopment Program's designated regions. Other DNR program regional boundaries may be different.

DNR Use Only					
Date Received	Date Assigned		BRRTS Activity Code	BRRTS No. (if used)	
DNR Reviewer		Comme	ents		
Fee Enclosed?	Fee Amount		Date Additional Information Requested	Date Requested for DNR Response Letter	
◯ Yes ◯ No	\$				
Date Approved	Final Determination				

ATTACHMENT A

CASE CLOSURE LETTER – FORMER WAUSAU CENTER MALL



State of Wisconsin
DEPARTMENT OF NATURAL RESOURCES
1300 W. Clairemont Ave.
Eau Claire WI 54701

Tony Evers, Governor Preston D. Cole, Secretary Telephone 608-266-2621 Toll Free 1-888-936-7463 TTY Access via relay - 711



April 7, 2022

Mr. Eric Lindman City of Wausau 407 Grant Street Wausau, WI 54403

KEEP THIS LEGAL DOCUMENT WITH YOUR PROPERTY RECORDS

SUBJECT: Case Closure with Continuing Obligations

Wausau Center Mall (Former), 301 Washington Street, Wausau, WI 54403

BRRTS #: 02-37-587769

Dear Mr. Lindman:

The Wisconsin Department of Natural Resources (DNR) is pleased to inform you that the Wausau Center Mall (Former) case identified above met the requirements of Wisconsin Administrative (Wis. Admin.) Code chs. NR 700 to 799 for case closure with continuing obligations (COs). COs are legal requirements to address potential exposure to remaining contamination. No further investigation or remediation is required at this time for the reported hazardous substance discharge and/or environmental pollution.

However, you, future property owners and occupants of the property must comply with the COs as explained in this letter, which may include maintaining certain features and notifying the DNR and obtaining approval before taking specific actions. You must provide this letter and all enclosures to anyone who purchases, rents or leases this property from you.

This case closure decision is issued under Wis. Admin. Code chs. NR 700 to 799 and is based on information received by the DNR to date. The DNR reviewed the case closure request for compliance with state laws and standards and determined the case closure request met the notification requirements of Wis. Admin. Code ch. NR 725, the response action goals of Wis. Admin. Code § NR 726.05(4).

The Wausau Center Mall (Former) site was investigated for a discharge of hazardous substances and/or environmental pollution from historic fill located throughout the site. Case closure is granted for the contamination as documented in the case file. The site investigation and/or remedial action addressed soil and groundwater.

The case closure decision and COs required are based on the current use of the source property for commercial purposes. The source property is currently zoned commercial. Based on the land use and zoning, the site, including both the source property and the affected properties, meets the non-industrial land use classification under Wis. Admin. Code § NR 720.05(5) for application of residual contaminant levels in soil.



SUMMARY OF CONTINUING OBLIGATIONS

COs are applied at the following locations:

ADDRESS (CITY, WI)	COS APPLIED	DATE OF MAINTENANCE PLAN(S)
301 Washington Street (Source Property)	Residual Soil Contamination	December 28, 2021
	Soil Contamination Cap	

CLOSURE CONDITIONS

Closure conditions are legally required conditions which include both COs and other requirements for case closure (Wis. Stat. § 292.12(2)). Under Wis. Stat. § 292.12(5), you, any subsequent property owners and occupants of the property must comply with the closure conditions as explained in this letter. The property owner must notify occupants for any condition specified in this letter under Wis. Admin. Code §§ NR 726.15(1)(b) and NR 727.05(2). If an occupant is responsible for maintenance of any closure condition specified in this letter, you and any subsequent property owner must include the condition in the lease agreement under Wis. Admin. Code § NR 727.05(3) and provide the maintenance plan to any occupant that is responsible.

DNR staff may conduct periodic pre-arranged inspections to ensure that the conditions included in this letter and dated December 28, 202, are met (Wis. Stat. § 292.11(8)). If these requirements are not followed, the DNR may take enforcement action under Wis. Stat. ch. 292 to ensure compliance with the closure conditions.

SOIL

Continuing Obligations to Address Soil Contamination

<u>Residual Soil Contamination</u> (Wis. Admin. Code chs. NR 718, NR 500 to 599, and § NR 726.15(2)(b) and Wis. Stat. ch. 289)

Soil contamination remains as indicated on the enclosed map (Figure B.2.b., Residual Soil Contamination, 12/01/2021). If soil in the location(s) shown on the map is excavated in the future, the property owner or right of way holder at the time of excavation must sample and analyze the excavated soil. If sampling confirms that contamination is present, the property owner or right of way holder at the time of excavation will need to determine if the material is considered solid waste and ensure that any storage, treatment or disposal complies with applicable standards and rules. Contaminated soil may be managed under Wis. Admin. Code ch. NR 718 with prior DNR approval.

In addition, all current and future property owners, occupants and right of way holders need to be aware that excavation of the contaminated soil may pose an inhalation and direct contact hazard; special precautions may be needed to prevent a threat to human health.

Cover (for soil) (Wis. Stat. § 292.12(2)(a), Wis. Admin. Code §§ NR 724.13(1) and (2), NR 726.15(2)(d) and/or (e), NR 727.07(1))

The impervious barrier as shown on the enclosed map (Figure D.2, Location Map, 12/08/2021) shall be maintained in compliance with the enclosed maintenance plan, dated December 28, 2021. The purpose of the cover is to minimize the infiltration of water through contaminated soil and prevent direct contact with residual soil contamination that might otherwise pose a threat to human health

To modify or replace a cover, the property owner must submit a request to the DNR under Wis. Admin. Code ch. NR 727. The DNR approval must be obtained before implementation. The replacement or modified cover must be a structure of similar permeability or be protective of the revised use of the property until contaminant levels no longer exceed Wis. Admin. Code ch. NR 720 groundwater pathway residual contaminant levels and/or direct contact residual contaminant levels (RCLs).

OTHER CLOSURE REQUIREMENTS

Maintenance Plan and Inspection Log (Wis. Admin. Code §§ NR 726.11(2), NR 726.15(1)(d), NR 727.05(1)(b)3., Wis. Admin. Code § NR 716.14(2) for monitoring wells)

The property owner is required to comply with the enclosed maintenance plan dated December 28, 2021, for the cover to conduct inspections annually, and to use the inspection log (DNR Form 4400-305) to document the required inspections. The maintenance plan and inspection log are to be kept up to date. The property owner shall submit the inspection log to the DNR upon request using the RR Program Submittal Portal. See the DNR Notification and Approval Requirements section below for more information on how to access the Submittal Portal.

The limitations on activities are identified in the enclosed maintenance plan(s). The following activities are prohibited on any portion of this property where the cover is required, without prior DNR approval.

- removal of the existing barrier
- replacement with another barrier
- excavating or grading of the land surface
- filling on capped or paved areas
- plowing for agricultural cultivation
- construction or placement of a building or other structure
- changing the use or occupancy of the property to a residential exposure setting, which may include certain uses, such as single or multiple family residences, a school, day care, senior center, hospital, or similar residential exposure settings.

General Wastewater Permits for Construction-related Dewatering Activities (Wis. Admin. Code ch. NR 200) The DNR's Water Quality Program regulates point source discharges of contaminated water, including discharges to surface waters, storm sewers, pits, or to the ground surface. This includes discharges from construction-related dewatering activities, including utility work and building construction.

If the property owner or any other person plans to conduct such activities, that person must contact the Water Quality Program and, if necessary, apply for the required discharge permit. If residual soil or groundwater contamination is likely to affect water collected in a pit/trench that requires dewatering, a general permit for discharge of *Contaminated Groundwater from Remedial Action Operations* may be needed. If water collecting in a pit/trench that requires dewatering is expected to be free of pollutants other than suspended solids, oil and grease, a general permit for pit/trench *Dewatering Operations* may be needed. Additional information can be obtained by visiting the DNR website at "dnr.wi.gov," search "wastewater general permits."

DNR NOTIFICATION AND APPROVAL REQUIREMENTS

Certain activities are limited at closed sites to maintain protectiveness to human health and the environment. The property owner is required to notify the DNR at least 45 days before and obtain approval from the DNR prior to taking the following actions (Wis. Admin. Code §§ NR 727.07, NR 726.15 (2), Wis. Stat. § 292.12(6)).

- Before removing a cover or any portion of a cover
- Before changing the use of the property to a non-industrial use, when industrial soil standards were applied for closure

The DNR may require additional investigation and/or cleanup actions, if necessary, to be protective of human health and the environment. The case may be reopened under Wis. Admin. Code § NR 727.13 if additional information indicates that contamination on or from the site poses a threat, or for a lack of compliance with a CO or closure requirement. Compliance with the maintenance plan is considered when evaluating the reopening criteria.

SUBMITTALS AND CONTACT INFORMATION

Site, case-related information and DNR contacts can be found online in the Bureau for Remediation and Redevelopment Tracking System (BRRTS) on the Web (BOTW); go to dnr.wi.gov and search "BOTW." Use the BRRTS ID # found at the top of this letter. The site can also be found on the map view, Remediation and Redevelopment Sites Map (RRSM) by searching "RRSM."

Send written notifications to the DNR using the RR Program Submittal Portal at dnr.wi.gov, search "RR submittal portal" (https://dnr.wi.gov/topic/Brownfields/Submittal.html). Questions on using this portal can be directed to the Project Manager below or to the environmental program associate (EPA) for the regional DNR office. Visit dnr.wi.gov, search "RR contacts" and select the EPA tab (https://dnr.wi.gov/topic/Brownfields/Contact.html).

CLOSING

The DNR appreciates your efforts to restore the environment at this site. If you have any questions regarding this this letter, please contact DNR project manager Matt Thompson at (715) 492-2304 or matthewa.thompson@wisconsin.gov.

Sincerely,

Dave Rozeboom

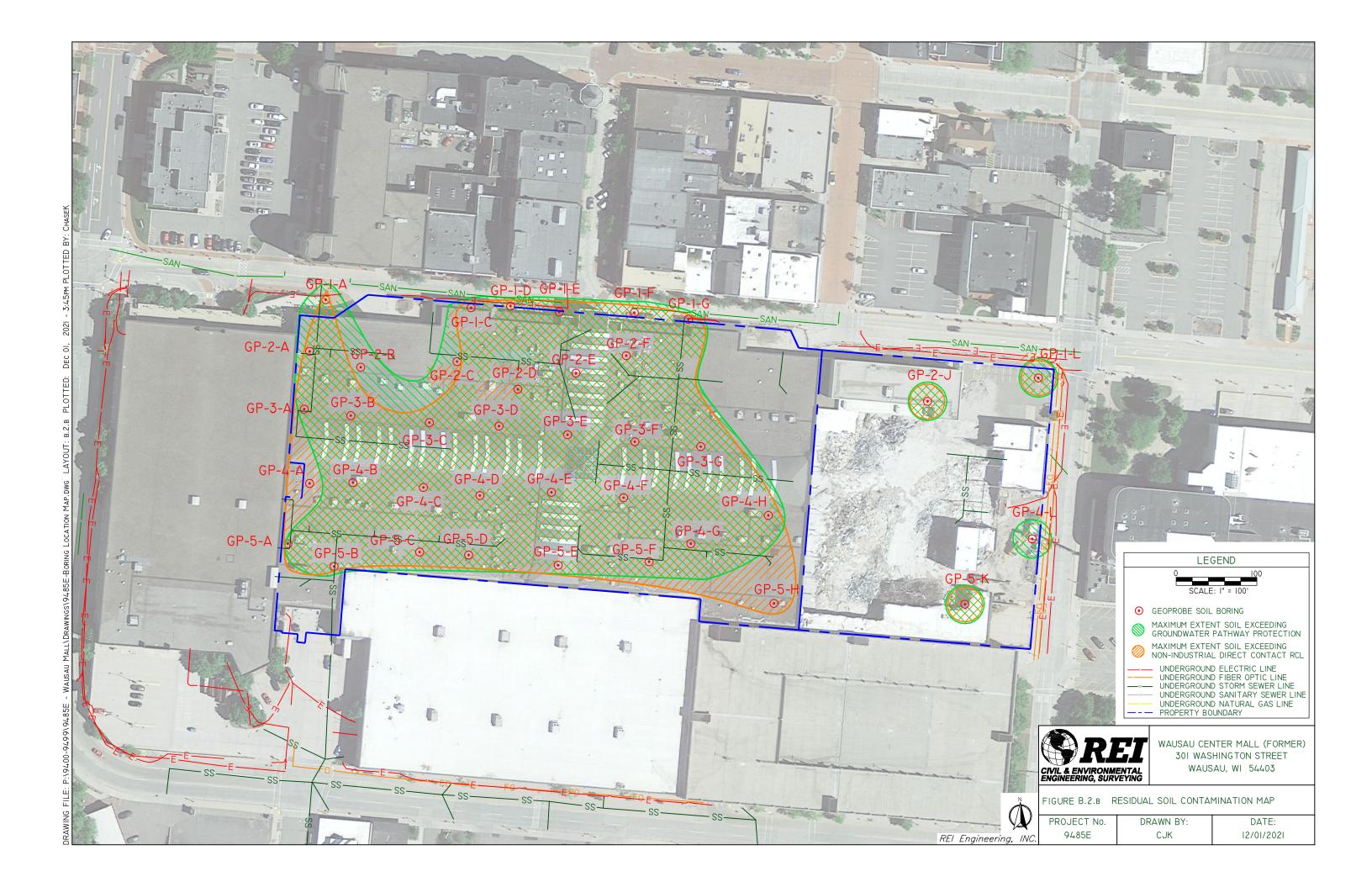
West Central Region Team Supervisor Remediation & Redevelopment Program

Attachments:

Figure B.2.b., Residual Soil Contamination, 12/01/2021 Attachment D, Maintenance Plan, 12/28/2021

Figure D.2, Location Map, 12/08/2021

cc: Ken Lassa, REI Engineering Inc.



COVER OF BARRIER MAINTENANCE PLAN

(to be included in Form 4400-202, as Attachment D)

December 28, 2021

Property Located at:

301 Washington Street, Wausau, WI 54403

BRRTS #: 02-37-587769

The subject property is comprised of two (2) parcels.

Parcel ID: 291-2907-362-0270

The property is described as: PT OF N/W 1/4 OF SEC 36-29- 07 LOTS 1-8 BLK 24 PT OF VAC WASHINGTON ST PT OF VAC JACKSON ST PT OF VAC N 4TH ST DESD IN CSM VOL 86 PG 23 (17778) DOC #1740752 -- PLAT OF SURVEY 9/26/2016

Parcel ID: 291-2907-362-0260

PT OF ORIG PLAT CITY OF WAUSAU BEING PT OF SEC 36-29-7 COM ON SE COR OF LOT 1 BLK 3 THENCE E 66' S 33' TO PT ON C/L OF WASHINGTON ST THENCE E 281.48' N 0.50' TO POB THENCE E 572' S 21.50' E 29' S 348' W 124' N 28' W 442' S 96' E 71' N 10.5' W 10' N 169' E 19.92' N 42.50' W 19.92' N 176' W 1' N 7' E 67' N 32.50' TO POB 5.292A

The property is in the NW ¼, NW ¼, Section 36, Township 29 North, Range 07 East, City of Wausau, Marathon County, Wisconsin.

Introduction

This document is the Maintenance Plan for a concrete/asphalt cover at the above-referenced property in accordance with the requirements of s. NR 724.13 (2), Wis. Adm. Code. The maintenance activities relate to the existing concrete/asphalt cover which addresses or occupies the area over the contaminated soil.

More site-specific information about this property/site may be found in:

- The case file in the DNR West Central office
- At http://dnr.wi.gov/topic/Brownfields/wrrd.html, which includes:
 - BRRTS on the Web (DNR's internet based data base of contaminated sites) for the link to a PDF for site-specific information at the time of closure and on continuing obligations;
 - RR Sites Map for a map view of the site, and
- The DNR project manager for Portage County.

D.1. Descriptions:

(Form 4400-202, Attachment D, Part D1. – brief description of the type, depth and location of residual contamination, description of the system/cover/barrier to be maintained, and its location on the site, maintenance activities, and contact information.)

Description of Contamination

Laboratory analytical results revealed detections of several compounds in exceedance of NR720 Direct Contact and Groundwater Pathway Protection RCLs. Compounds exceeding Direct Contact standards were primarily

PAHs, with Benzo(a)anthracene, Benzo(a)pyrene, Benzo(b)fluoranthene, Indeno(1,2,3-cd)pyrene commonly detected in the borings. Dibenz(a,h)anthracene exceeded the Direct Contact RCL in two (2) locations, naphthalene exceeded the Direct Contact RCL in one (1) location, and lead exceeded the Direct Contact RCL in one (1) location. Exceedances of the Direct Contact RCL were noted primarily in borings advanced near the center and west side of the property.

Exceedances of NR720 Groundwater Pathway Protection RCLs were also primarily PAHs. Benzo(a)pyrene, Benzo(b)fluoranthene, and Chrysene were detected in exceedance of the Groundwater Pathway Protection RCL in many of the borings, especially those advanced in the center and on the west side of the property. VOCs detected above the Groundwater Pathway Protection RCL included benzene in two (2) locations, naphthalene in three (3) locations, and tetrachloroethene in one (1) location. RCRA metals detected above the Groundwater Pathway Protection RCL included lead in five (5) locations, mercury in two (2) locations, and cadmium in one (1) location. Exceedances of the Groundwater Pathway Protection RCLs were mostly located on the center and west side of the property. Methylene chloride was also detected above the Groundwater Pathway Protection RCLs in many of the samples but is attributable to a laboratory contaminant and is not relevant to this investigation.

Due to observations of subsurface materials, the lack of apparent source, and generally similar contaminant signature noted in samples across the site it is apparent that contamination across the site is resultant from historical fill placed on the site rather than a single point source. Contaminated fill was evidently placed preferentially on the west side of the property as opposed to the east. The extent of soil contamination is depicted on Figure D.2.

Description of the [Cover/Barrier] to be Maintained

The concrete/asphalt cover consists several inches of concrete/asphalt remnant from the former Wausau Mall. The entirety of the building had a concrete slab-on-grade foundation which was left in place following demolition of the mall to act as a cover. The concrete slab foundation covers approximately 95% of the property, with the remaining areas consisting of two (2) asphalt parking areas near the northeast portion of the property, and newly added angled asphalt parking located along the northern portion of the property along Washington Street.

Cover/Building/Slab/Barrier Purpose

The concrete/asphalt cover over the contaminated soil serves as a barrier to prevent direct human contact with residual soil contamination that might otherwise pose a threat to human health. The cover/barrier also acts as a partial infiltration barrier to minimize future soil-to-groundwater contamination migration that would violate the groundwater standards in ch. NR 140, Wisconsin Administrative Code. Based on the current use of the property as a vacant slab, the barrier should function as intended unless disturbed. Sufficient cover of the property is to be employed during and following redevelopment of the property.

Annual Inspection

The concrete/asphalt cover overlying the contaminated soil as depicted in Figure D.2. will be inspected once a year, normally in the spring after all snow and ice is gone, for deterioration, cracks and other potential problems that can cause additional infiltration into or exposure to underlying soils. The inspections will be performed by the property owner or their designated representative. The inspections will be performed to evaluate damage due to settling, exposure to the weather, wear from traffic, increasing age and other factors. Any area where soils have become or are likely to become exposed and where infiltration from the surface will not be effectively minimized will be documented.

A log of the inspections and any repairs will be maintained by the property owner and is included as D.4, Form

4400-305, Continuing Obligations Inspection and Maintenance Log. The log will include recommendations for necessary repair of any areas where underlying soils are exposed and where infiltration from the surface will not be effectively minimized. Once repairs are completed, they will be documented in the inspection log. A copy of the maintenance plan and inspection log will be kept at the site; or, if there is no acceptable place (for example, no building is present) to keep it at the site, at the address of the property owner and available for submittal or inspection by Wisconsin Department of Natural Resources (DNR) representatives upon their request.

Maintenance Activities

(Form 4400-202, Attachment D, Part D1. – Description of Maintenance Actions required for maximizing effectiveness of the cover/barrier/engineered control, feature or other action for which maintenance is required.)

If problems are noted during the annual inspections or at any other time during the year, repairs will be scheduled as soon as practical. Repairs can include patching and filling or larger resurfacing or construction operations. In the event that necessary maintenance activities expose the underlying soil, the owner must inform maintenance workers of the direct contact exposure hazard and provide them with appropriate personal protection equipment (PPE). The owner must also sample any soil that is excavated from the site prior to disposal to ascertain if contamination remains. The soil must be treated, stored and disposed of by the owner in accordance with applicable local, state and federal law.

In the event the concrete/asphalt cover overlying the contaminated groundwater plume and soil are removed or replaced, the replacement barrier must be equally impervious. Any replacement barrier will be subject to the same maintenance and inspection guidelines as outlined in this Maintenance Plan unless indicated otherwise by the DNR or its successor.

The property owner, in order to maintain the integrity of the concrete/asphalt cover, will maintain a copy of this Maintenance Plan at the site; or, if there is no acceptable place to keep it at the site (for example, no building is present), at the address of the property owner and make it available to all interested parties (i.e. on-site employees, contractors, future property owners, etc.) for viewing.

Prohibition of Activities and Notification of DNR Prior to Actions Affecting a Cover/Barrier

The following activities are prohibited on any portion of the property where pavement/concrete is required as shown on the attached map, unless prior written approval has been obtained from the Wisconsin Department of Natural Resources: 1) removal of the existing barrier; 2) replacement with another barrier; 3) excavating or grading of the land surface; 4) filling on capped or paved areas; 5) plowing for agricultural cultivation; 6) construction or placement of a building or other structure; 7) changing the use or occupancy of the property to a residential exposure setting, which may include certain uses, such as single or multiple family residences, a school, day care, senior center, hospital, or similar residential exposure settings.

If removal, replacement or other changes to a cover, or a building which is acting as a cover, are considered, the property owner will contact DNR at least 45 days before taking such an action, to determine whether further action may be necessary to protect human health, safety, or welfare or the environment, in accordance with s. NR 727.07, Wis. Adm. Code.

Amendment or Withdrawal of Maintenance Plan

This Maintenance Plan can be amended or withdrawn by the property owner and its successors with the written approval of DNR.

Contact Information

(Form 4400-202, Attachment D, Part 1.) Contact Information, including the name, address and phone number of the individual or facility who will be conducting the maintenance.)

Site Owner and Operator:

Wausau Opportunity Zone, Inc.

500 N First Street, Suite 8000, Wausau, WI 54403

(715) 845-6231

Signature:

(DNR may request signature of affected property owners, on a case-by-case basis)

Property Owner:

Wausau Opportunity Zone, Inc.

500 N First Street, Suite 8000, Wausau, WI 54403

(715) 845-6231

Signature:

Consultant: REI Engineering, Inc

4080 N 20th Avenue, Wausau, WI 54401

(715) 675-9784

DNR:

Matt Thompson

1300 W. Clairemont Avenue, Eau Claire, WI 54701

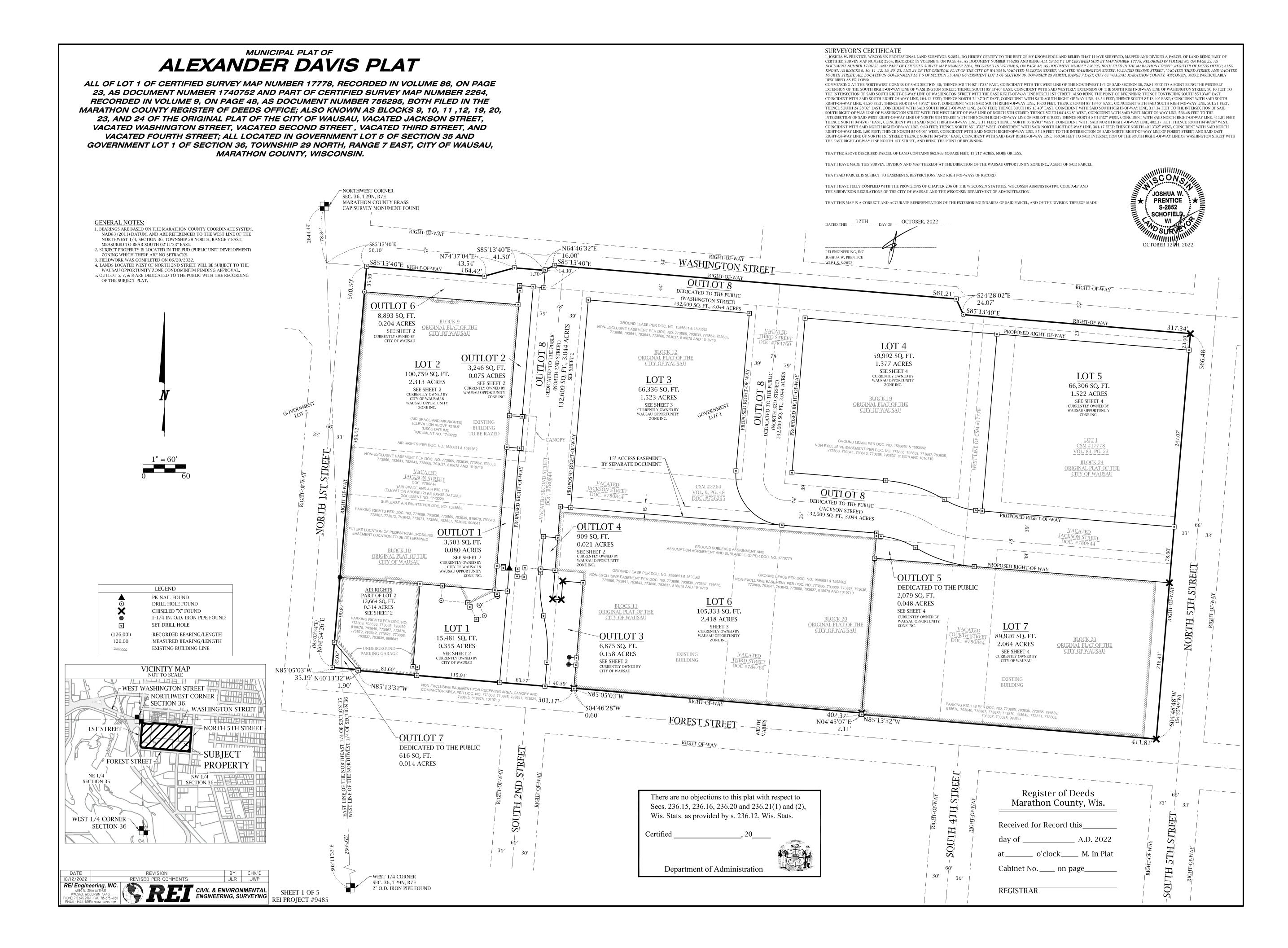
(715) 492-2304

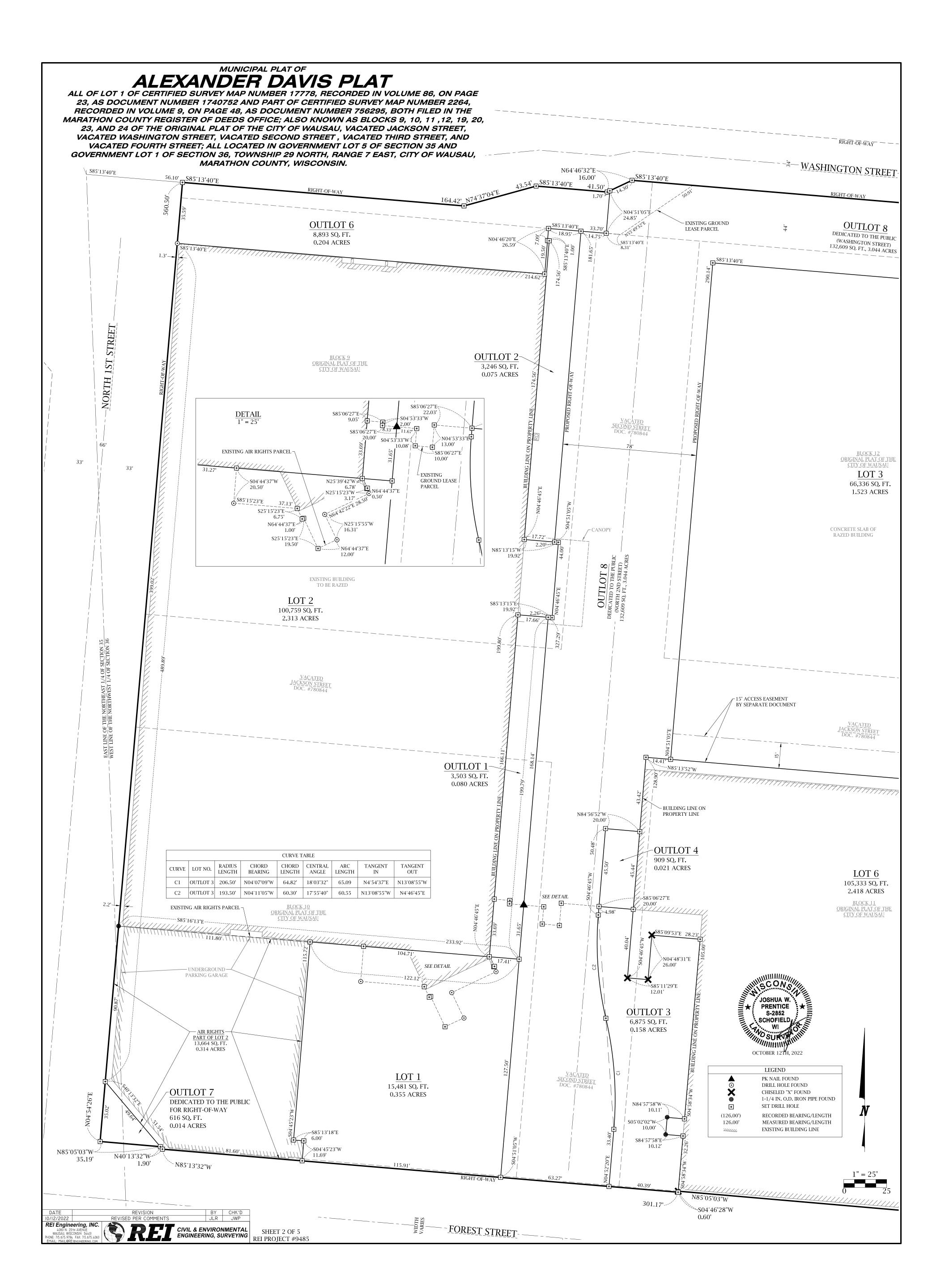


ATTACHMENT B

ALEXANDER DAVIS PLAT OF FORMER WAUSAU CENTER MALL PROPERTY







MUNICIPAL PLAT OF **ALEXANDER DAVIS PLAT** ALL OF LOT 1 OF CERTIFIED SURVEY MAP NUMBER 17778, RECORDED IN VOLUME 86, ON PAGE 23, AS DOCUMENT NUMBER 1740752 AND PART OF CERTIFIED SURVEY MAP NUMBER 2264, RECORDED IN VOLUME 9, ON PAGE 48, AS DOCUMENT NUMBER 756295, BOTH FILED IN THE MARATHON COUNTY REGISTER OF DEEDS OFFICE; ALSO KNOWN AS BLOCKS 9, 10, 11, 12, 19, 20, 23, AND 24 OF THE ORIGINAL PLAT OF THE CITY OF WAUSAU, VACATED JACKSON STREET, VACATED WASHINGTON STREET, VACATED SECOND STREET, VACATED THIRD STREET, AND VACATED FOURTH STREET; ALL LOCATED IN GOVERNMENT LOT 5 OF SECTION 35 AND GOVERNMENT LOT 1 OF SECTION 36, TOWNSHIP 29 NORTH, RANGE 7 EAST, CITY OF WAUSAU, MARATHON COUNTY, WISCONSIN. OUTLOT 8 DEDICATED TO THE PUBLIC (WASHINGTON STREET) 132,609 SQ. FT., 3.044 ACRES \$85°13'40"E 225.00' S85°13'40"E VACATED SECOND STREET <u>BLOCK 12</u> ORIGINAL PLAT OF THE CITY OF WAUSAU LOT 3 66,336 SQ. FT. 1.523 ACRES LOT 4 59,992 SQ. FT. 1.377 ACRES BLOCK 19 ORIGINAL PLAT OF THE CITY OF WAUSAU CONCRETE SLAB OF RAZED BUILDING CONCRETE SLAB OF RAZED BUILDING 39' 39' N85°13'52"W 130.76' -15' ACCESS EASEMENT BY SEPARATE DOCUMENT OUTLOT 8 (JACKSON STREET 132,609 SQ. FT. 3.044 ACRES VACATED JACKSON STREET DOC. #780844 --N85°13'52"W BUILDING LINE ON PROPERTY LINE S85°13'52"E 6.28' - N84°56'52"W -OUTLOT 4 909 SQ. FT. 0.021 ACRES <--S85°06'27"E OUTLOT 5 20.00' 2,079 SQ. FT. 0.048 ACRES S85°09'53"E 28.23' N04°48'31"E EXISTING BUILDING S85°11'29"E BLOCK 20 ORIGINAL PLAT OF THE CITY OF WAUSAU LOT 6 105,333 SQ. FT. VACATED THIRD STREET DOC #784760 OUTLOT 3 2.418 ACRES EXISTING 6,875 SQ. FT. BUILDING 0.158 ACRES BLOCK 23 ORIGINAL PLAT OF THE CITY OF WAUSAU N84°57'58"W~ 10.11' S05°02'02"W< LEGEND 10.00' PK NAIL FOUND CURVE TABLE 10.12' CHORD CENTRAL X RADIUS CHORD ARC TANGENT TANGENT CHISELED "X" FOUND CURVE LOT NO. LENGTH BEARING LENGTH ANGLE LENGTH OUT 1-1/4 IN. O.D. IRON PIPE FOUND SET DRILL HOLE • N4°54'37"E N13°08'55"W OUTLOT 3 206.50' N04°07'09"W 64.82' 18°03'32" 65.09 (126.00')RECORDED BEARING/LENGTH LOT 3 70.00' N40°11'23"W 99.07' 90°04'58" 110.06 N85°13'52"W N4°51'05"E 126.00' MEASURED BEARING/LENGTH EXISTING BUILDING LINE 1111111 301.17'-S04°46'28"W 0.60' 402.37N04°45'07"E 2.11' —FOREST STREET-REVISION REVISED PER COMMENTS REI Engineering, INC. CIVIL & ENVIRONMENTAL SHEET 3 OF 5 REI PROJECT #9485



MUNICIPAL PLAT OF ALEXANDER DAVIS PLAT

ALL OF LOT 1 OF CERTIFIED SURVEY MAP NUMBER 17778, RECORDED IN VOLUME 86, ON PAGE 23, AS DOCUMENT NUMBER 1740752 AND PART OF CERTIFIED SURVEY MAP NUMBER 2264, RECORDED IN VOLUME 9, ON PAGE 48, AS DOCUMENT NUMBER 756295, BOTH FILED IN THE MARATHON COUNTY REGISTER OF DEEDS OFFICE; ALSO KNOWN AS BLOCKS 9, 10, 11,12, 19, 20, 23, AND 24 OF THE ORIGINAL PLAT OF THE CITY OF WAUSAU, VACATED JACKSON STREET, VACATED WASHINGTON STREET, VACATED SECOND STREET, VACATED THIRD STREET, AND VACATED FOURTH STREET; ALL LOCATED IN GOVERNMENT LOT 5 OF SECTION 35 AND GOVERNMENT LOT 1 OF SECTION 36, TOWNSHIP 29 NORTH, RANGE 7 EAST, CITY OF WAUSAU, MARATHON COUNTY, WISCONSIN.



LIMITED LIABILITY COMPANY OWNER'S CERTIFICATE OF DEDOMANSAU OPPORTUNITY ZONE, LLC, A WISCONSIN LIMITED LIABILITY COMPANY, AS OWNER HEREBY CERTIFY THAT SAID COMPANY CAUSED THE LAND DESCRIBED ON THE ALEXANDER TO BE SURVEYED, DIVIDED, MAPPED AND DEDICATED, AS REPRESENTED ON THIS ALEXANDER PLAT.	R, DOES CITY OF WAUSAU, AS OWNER, DOES HEREBY CERTIFY THAT THEY CAUSED THE LAND DESCRIBED ON THE ALEXANDER DAVIS PLAT TO BE SURVEYED, DIVIDED, MAPPED, AND DEDICATED, AS REPRESENTED ON	LESSEE'S CERTI HOM FURNITURE, INC., MINNESOTA, HAVING A CAUSED THE LAND DE AND DEDICATED AS R
WAUSAU OPPORTUNITY ZONE, LLC, DOES FURTHER CERTIFY THAT THIS PLAT IS REQUIRED OR s.236.12 TO BE SUBMITTED TO THE FOLLOWING FOR APPROVAL OR OBJECTION: CITY OF AND THE STATE OF WISCONSIN DEPT. OF ADMINISTRATION.	D BY s.236.10 SUBMITTED TO THE FOLLOWING FOR APPROVAL OR OBJECTION: CITY OF WAUSAU AND THE WISCONSIN	IN WITNESS WHEREOF,
	IN WITNESS WHEREOF, CITY OF WAUSAU, HAS CAUSED THESE PRESENTS	HEREUNTO AFFIXED O
IN WITNESS WHEREOF, THE SAID WAUSAU OPPORTUNITY ZONE, LLC, HAS CAUSED THESE PROPERTY OF THE SAID WAUSAU OPPORTUNITY ZONE, LLC, HAS CAUSED THESE PROPERTY OF THE SAID WAUSAU OPPORTUNITY ZONE, LLC, HAS CAUSED THESE PROPERTY OF THE SAID WAUSAU OPPORTUNITY ZONE, LLC, HAS CAUSED THESE PROPERTY OF THE SAID WAUSAU OPPORTUNITY ZONE, LLC, HAS CAUSED THESE PROPERTY OF THE SAID WAUSAU OPPORTUNITY ZONE, LLC, HAS CAUSED THESE PROPERTY OF THE SAID WAUSAU OPPORTUNITY ZONE, LLC, HAS CAUSED THESE PROPERTY OF THE SAID WAUSAU OPPORTUNITY ZONE, LLC, HAS CAUSED THESE PROPERTY OF THE SAID WAUSAU OPPORTUNITY ZONE, LLC, HAS CAUSED THESE PROPERTY OF THE SAID WAUSAU OPPORTUNITY ZONE, LLC, HAS CAUSED THESE PROPERTY OF THE SAID WAUSAU OPPORTUNITY ZONE, LLC, HAS CAUSED THESE PROPERTY OF THE SAID WAUSAU OPPORTUNITY ZONE, LLC, HAS CAUSED THE SAID WAUSAU OPPORTUNITY ZONE, LLC, LLC, LLC, LLC, LLC, LLC, LLC, LL		
TO BE SIGNED BY, MEMBER AT,	TO BE SIGNED BY (PRINT NAME), (TITLE)	
THIS, 2022	AND COUNTERSIGNED BY (PRINT NAME), (TITLE),	
IN THE PRESENCE OF: WAUSAU OPPORTUNITY ZONE, LLC	AT, WISCONSIN, THIS, DAY OF, 2022.	STATE OFSS
	IN THE PRESENCE OF: CITY OF WAUSAU	COUN
	(SIGNATURE)	PERSONALLY CAME BE
, MEMBER	(PRINT NAME)	ABOVE NAMED
STATE OF WISCONSIN)) SSCOUNTY)	SIGNATURE) (PRINT NAME)	OF THE ABOVE NAMED FOREGOING INSTRUME ACKNOWLEDGE THAT SAID CORPORATION, B
PERSONALLY CAME BEFORE ME THISDAY OF, 2022 THE ABOVE NA	AMED	
, MEMBER OF THE ABOVE NAMED WAUSAU OPPORTUNIT AND TO ME KNOWN TO BE THE SAME PERSONS WHO EXECUTED THE FOREGOING LIMITED L'COMPANY OWNER'S CERTIFICATE OF DEDICATION AND TO ME KNOWN TO BE SUCH MEMBER COMPANY, AND ACKNOWLEDGE THAT THEY EXECUTED THE FOREGOING LIMITED LIABILITY OWNER'S CERTIFICATE OF DEDICATION AS SUCH MEMBER AS THE DEED OF SAID COMPANY, AUTHORITY.	LIABILITY SS ER OF SAIDCOUNTY) Y COMPANY	STATE OF WISCONSIN MY COMMISSION EXPIR
NOTARY PUBLIC STATE OF WISCONSIN	AND (PRINT NAME), (TITLE),	
MY COMMISSION EXPIRES	OF THE ABOVE NAMED TO ME KNOWN TO BE THE SAME PERSONS WHO EXECUTED THE FOREGOING INSTRUMENT AND TO ME KNOWN TO BE SUCH OFFICERS OF SAID CITY OF WAUSAU, AND ACKNOWLEDGE THAT THEY EXECUTED THE FOREGOING INSTRUMENT AS SUCH OFFICERS AS THE DEED OF SAID CITY OF WAUSAU, BY ITS AUTHORITY.	
	NOTARY PUBLIC STATE OF WISCONSIN	

MY COMMISSION EXPIRES___

	SS
	MARATHON COUNTY)
	I, MARYANNE GROAT, BEING THE DULY APPOINTED, QUALIFIED AND ACTING TREASURER OF THE CITY OF WAUSAU, WISCONSIN, DO HEREBY CERTIFY THAT THE RECORDS IN MY OFFICE SHOW NO UNPAID TAXES OR UNPAID SPECIAL ASSESSMENTS AS OF
	DATED THISDAY OF
CERTIFICATE TRE, INC., A CORPORATION FORMED UNDER AND BY VIRTUE OF THE LAWS OF THE STATE OF HAVING AN INTEREST IN THESE LANDS, DOES HEREBY CERTIFY THAT SAID CORPORATION LAND DESCRIBED ON THIS ALEXANDER DAVIS PLAT TO BE SURVEYED, DIVIDED, MAPPED, TED AS REPRESENTED ON THIS ALEXANDER DAVIS PLAT.	MARYANNE GROAT, TREASURER
HEREOF, THE SAID HOM FURNITURE, INC. HAS CAUSED THESE PRESENTS TO BE SIGNED BY	
, AT,, AND ITS CORPORATE SEAL	
FIXED ON THIS, DAY OF, 2 IN THE PRESENCE OF: HOM FURNITURE, INC.	CITY OF WAUSAU COMMON COUNCIL APPROVAL CERTIFICATE: RESOLVED, THAT THE ALEXANDER DAVIS PLAT, IN THE CITY OF WAUSAU, WAUSAU OPPORTUNITY ZONE, LLC, AND CITY OF WAUSAU, OWNERS, IS HEREBY APPROVED BY THE CITY OF WAUSAU COMMON COUNCIL.
	DATEAPPROVED Mayor
) SS _ COUNTY)	DATE SIGNED MAYOR
CAME BEFORE ME THISDAY OF, 2022, THE	I HEREBY CERTIFY THAT THE AFOREMENTIONED ALEXANDER DAVIS PLAT HAS BEEN APPROVED BY THE CITY OF WAUSAU COMMON COUNCIL.
),	
E NAMED CORPORATION TO ME KNOWN TO BE THE SAME PERSONS WHO EXECUTED THE INSTRUMENT AND TO ME KNOWN TO BE SUCH OFFICER OF SAID CORPORATION, AND SE THAT THEY EXECUTED THE FOREGOING INSTRUMENT AS SUCH OFFICER AS THE DEED OF ATION, BY ITS AUTHORITY.	CITY OF WAUSAU CLERK
NOTARY PUBLIC	
CONSIN	MARATHON COUNTY TREASURER'S CERTIFICATE
ON EXPIRES	STATE OF WISCONSIN))SS
	MARATHON COUNTY)
	I, CONNIE BEYERSDORFF, COUNTY TREASURER, BEING THE DULY ELECTED, QUALIFIED, AND ACTING TREASURER OF THE COUNTY OF MARATHON, DO HEREBY CERTIFY THAT THE RECORDS IN MY OFFICE SHOW NO UNREDEEMED TAX SALES AND NO UNPAID TAXES OR SPECIAL ASSESSMENTS AS OF
	, 2022, AFFECTING THE LANDS INCLUDED IN THE ALEXANDER DAVIS PLAT.
	DATED THISDAY OF, 2022

CERTIFICATE OF THE CITY OF WAUSAU TREASURER
STATE OF WISCONSIN)

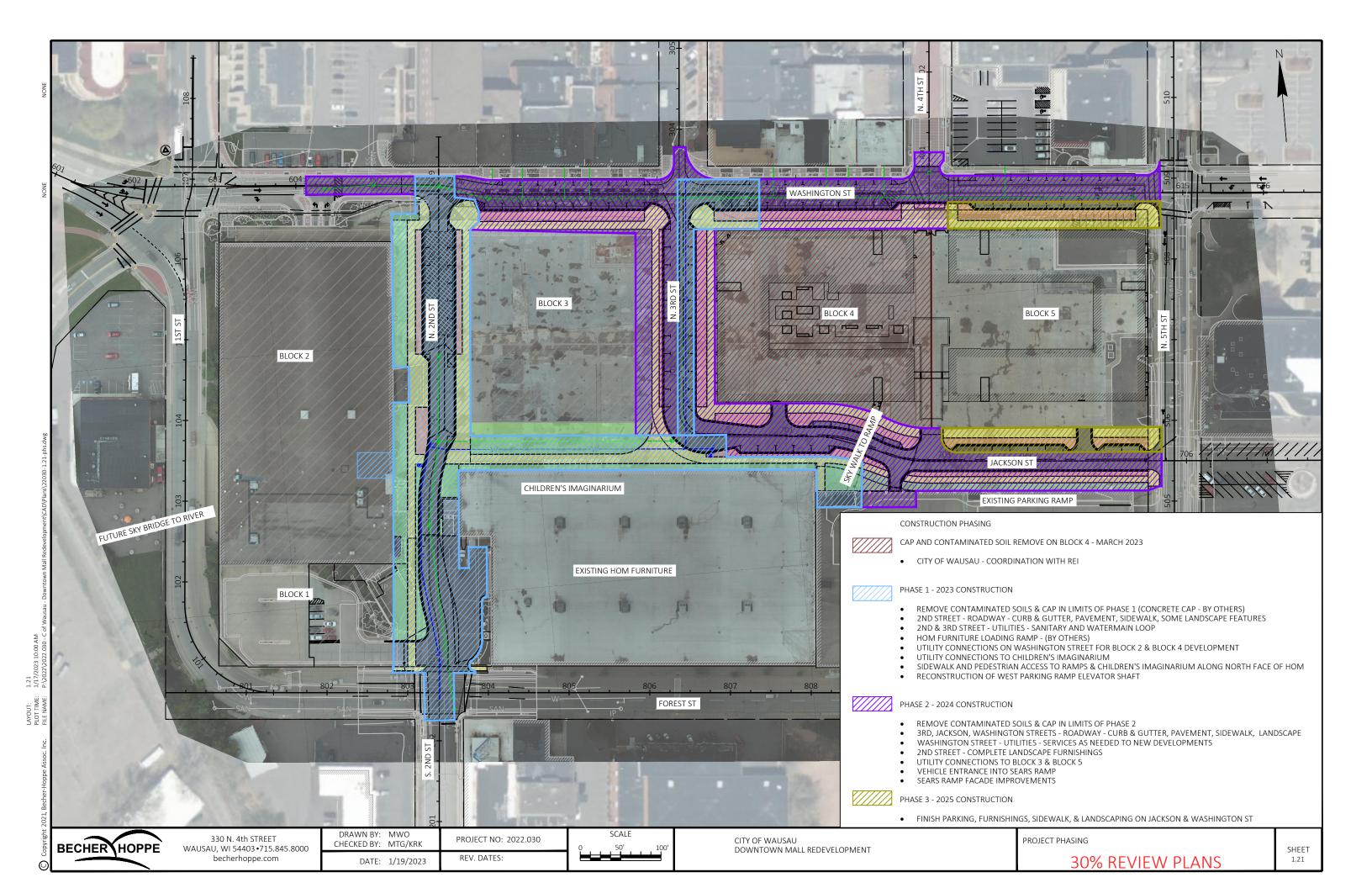
CONNIE BEYERSDORFF, TREASURER, MARATHON COUNTY



ATTACHMENT C

STREET CONSTRUCTION SCHEDULE AND REDEVELOPMENT PHASES - BECHER HOPPE

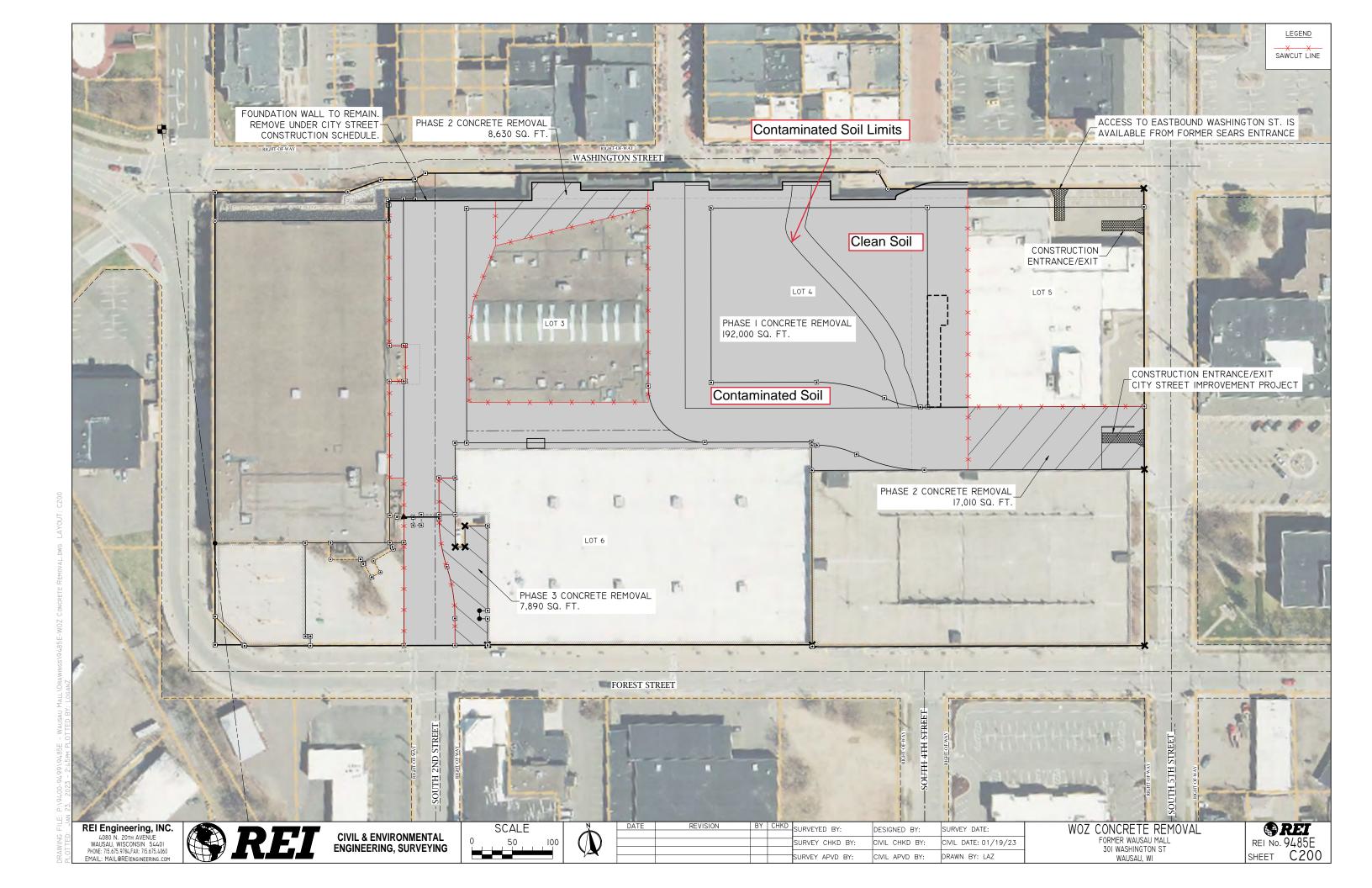




ATTACHMENT D

CONCRETE REMOVAL AND SOIL MANAGEMENT




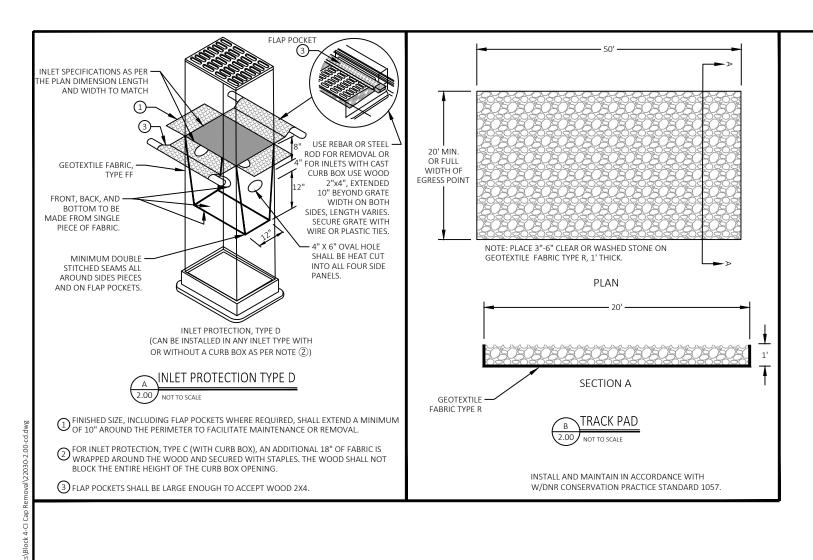


ATTACHMENT E

SOIL EROSION CONTROL PLAN







BECHER HOPPE

330 N. 4th STREET WAUSAU, WI 54403 •715.845.8000 becherhoppe.com

DRAWN BY: MWO CHECKED BY: BHA DATE: 1/13/2023

PROJECT NO: 2022.030 REV. DATES:

CITY OF WAUSAU NONE DOWNTOWN MALL REDEVELOPMENT

SCALE

EROSION CONTROL DETAILS

SHEET 2.00