Intended for

Miller Compressing Company

Date

July 16,2021

Project No.

1950075954

REVISED CAP OPERATIONS, MAINTENANCE, AND MONITORING PLAN

BURNHAM CANAL SUPERFUND ALTERNATIVE SITE

MILWAUKEE, MILWAUKEE COUNTY, WISCONSIN

WDNR BRRTS #: 02-41-552940

EPA ID: WIN 000510222

REVISED CAP OPERATIONS, MAINTENANCE, AND MONITORING PLAN BURNHAM CANAL SUPERFUND ALTERNATIVE SITE

Project name Burnham Canal Superfund Alternative Site

Project no. **1950075954**

Recipient Miller Compressing Company

Document type Cap Operations, Maintenance, and Monitoring Plan

Version **Revised**

Date July 16, 2021
Prepared by Mark D. Walter, PE

Checked by Mark D. Walter, PE
Approved by Laurie L. Parsons, PE, PH

Ramboll

234 W. Florida Street

Fifth Floor

Milwaukee, WI 53204

USA

T 414-837-3607 F 414-837-3608

https://ramboll.com

Mark D. Walter, PE Managing Engineer Laurie L. Parsons, PE, PH Senior Officer

CONTENTS

1.	Introduction	3
1.1	Site Background	3
1.2	Purpose and Scope	3
2.	ROD/ESD Cap and Betterment Design Summary	6
2.1	Unpaved Engineering Control Area – Summary	6
2.2	Paved Engineering Control Area - Summary	6
2.3	Subaqueous Engineering Control Area – Summary	6
3.	Cap Monitoring and Maintenance	8
3.1	Paved Engineering Control Area Monitoring	8
3.2	Unpaved Engineering Control Area Monitoring	9
3.3	Subaqueous Engineering Control Area Monitoring	9
3.3.1	Purpose	10
3.3.2	Poling and Bathymetric Surveys	10
3.4	Post-Construction Plan Modification Process	11
4.	References	12

FIGURES

Figure 1	Site Location Map
Figure 2	Burnham Canal Site Layout
Figure 3	Sample Location Plan
Fiaure 4	Poling Survey Verification of Fill Material Flowchart

APPENDICES

Appendix A	WDNR Chapter 30 Permit Application Approval
Appendix B	Cap Maintenance and Hard Surfacing Plan
Appendix C	Sheet C035 and Reuse Cross-Sections from NR 718.15 Low Hazard Exemption Request
Appendix D	WDNR and U.S. EPA Sediment Relocation Correspondence
Appendix E	WDNR Form 4400-305 Continuing Obligations Inspection and Maintenance Log

Revised COMMP - 7_16_21.docx 1/13

ACRONYMS AND ABBREVIATIONS

COCs contaminants of concern

COMMP Cap Operations, Maintenance, and Monitoring Plan

COAPP Quality Assurance Project Plan

CSO combined sewer outfalls

ESD Explanation of Significant Differences

GPS global positioning system

H:V horizontal distance to vertical distance ratio

IC institutional control

ICIAP Institutional Control Implementation and Assurance Plan

IGLD 85 International Great Lakes Datum of 1985

LTCP Long-Term Care Plan

Miller Compressing Company

NGVD 29 National Geodetic Vertical Datum of 1929

NOAA National Oceanic and Atmospheric Administration
OBG O'Brien & Gere Engineers, Inc., Part of Ramboll

OHWM ordinary high water mark

PAHs polycyclic aromatic hydrocarbons
PFDS Precipitation Frequency Data Server

RA remedial action
ROD Record of Decision
RTK real-time kinematic
Site Burnham Canal Site

U.S. EPA United States Environmental Protection Agency

USACE United States Army Corps of Engineers
WDNR Wisconsin Department of Natural Resources
WisDOT Wisconsin Department of Transportation

Revised COMMP - 7_16_21.docx 2/13

1. INTRODUCTION

This document contains the updated Cap Operations, Maintenance, and Monitoring Plan (COMMP) prepared on behalf of Miller Compressing Company (Miller) for the Burnham Canal (described in more detail below) and replaces the previously approved COMMP included as Appendix F of the Final Design Report (NRT, 2017b, 2017c). Following approval of the previous COMMP (NRT, 2017b), Miller elected to voluntarily place additional aggregate fill materials on top of the cap required under the Record of Decision/Explanation of Significant Differences (Cap) (ROD/ESD) (USEPA, 2011, 2016). As such, COMMP revisions were required to account for the placement of additional aggregate fill material. The monitoring and maintenance requirements established in this revised COMMP were developed considering the voluntarily placed aggregate materials in addition to the aggregate materials placed to satisfy the requirements of the ROD/ESD (USEPA, 2011, 2016). This COMMP addresses three capped areas; the Subaqueous Engineering Control Area, the Unpaved Engineering Control Area, and the Paved Engineering Control Area. The Paved Engineering Control Area addresses soil areas and the Subaqueous Engineering Control Area addresses sediment as defined by Wis. Stat. § 292.01.17q. The Unpaved Engineering Control Area was defined as addressing soil areas in the previously approved COMMP (NRT, 2017b). However, due to recent high water level elevations in the canal, as discussed further in Section 1.2, this COMMP defines the Unpaved Engineering Control Area as addressing soil and/or sediment, depending on the canal's water level elevation at the time of inspection. The Cap has been constructed and a layer of voluntary betterment aggregate fill material (Betterment) has been placed on top of the Cap at the Burnham Canal Site (Site) in the Menomonee Valley, Milwaukee, Wisconsin (Figure 1). The Betterment is described in further detail in the Water Resources Application for Project Permits - Burnham Canal Betterment, submitted for permit coverage under Chapter 30 of Wisconsin Statutes (OBG, 2018). The Chapter 30 permit application (OBG, 2018) was approved by the Wisconsin Department of Natural Resources (WDNR) on July 6, 2018 (Appendix A) (WDNR, 2018b).

1.1 Site Background

The Burnham Canal was historically a federally authorized navigation channel dredged and maintained to a depth of 21 feet below Lake Michigan Low Water Datum (i.e., 556.5 feet International Great Lakes Datum of 1985 (IGLD 85) or 557.36 feet National Geodetic Vertical Datum of 1929 (NGVD 29)) by the United States Army Corps of Engineers (USACE). The canal was dredged regularly while it was maintained by the USACE in order to maintain a depth conducive for shipping. In the mid-1980s as industrial activities decreased in the Menomonee Valley, dredging became less frequent with no dredging taking place since the fall of 1987. During this period, the west portion of the channel (i.e., from the 11th Street Bridge to the west) was federally delisted (1986) and the 11th Street Bridge was built, effectively blocking ship traffic from moving upstream. East of the 11th Street Bridge, the canal was further deauthorized on June 10, 2014 to allow for potential construction of an urban wetland in the Burnham Canal (USACE, 2016). The canal is approximately 1,500 feet from west to east to the 11th Street Bridge and ranges from approximately 95 feet to 125 feet in width. Water depths in the canal range from a few feet on the western boundary and up to 10 to 15 feet at some locations.

1.2 Purpose and Scope

This COMMP is applicable for the period spanning completion of the Cap and Betterment construction to WDNR approval of Site closure under Wis. Admin. Code ch. NR 726. The COMMP

Revised COMMP - 7_16_21.docx 3/13

sets forth the post-construction requirements to monitor, maintain, and properly respond to changes in the capped areas of the Site that may pose a threat to human health or the environment. These requirements are based on the remedial design (NRT, 2017c), ROD/ESD (USEPA, 2011, 2016), the approved Chapter 30 permit application for the Betterment (OBG, 2018), and the approved Remedial Action Work Plan (OBG, 2020b).

The Site remediation is subject to plans approved by the United States Environmental Protection Agency (U.S. EPA). As such, this COMMP is designed to be implemented in conjunction with the approved Institutional Control Implementation and Assurance Plan (ICIAP) (NRT, 2017d) for maintenance and monitoring of institutional controls (IC) until the COMMP is superseded by other actions, such as Site closure. The COMMP addresses the three capped areas that exist at the Site, as listed below and shown on Figure 2.

- Paved Engineering Control Area (west of the canal, in the historic location of the wire reclamation furnace)
- Unpaved Engineering Control Area (between the Paved Engineering Control Area and the Subaqueous Engineering Control Area, including the western bank of the canal above the OHWM)
- Subaqueous Engineering Control Area (from the 11th Street Bridge to the west terminus of the canal)

The Paved Engineering Control Area is currently paved with asphalt. This area will remain as is, since it meets the requirements of the existing Cap Maintenance and Hard Surfacing Plan approved by the WDNR on September 1, 2009 (Appendix B) (WDNR, 2009), and will be monitored to ensure that the existing asphalt cap integrity is not compromised. Future monitoring will be performed in accordance with this approved plan.

The Unpaved Engineering Control Area consists of a small area between the Paved Engineering Control Area and the Subaqueous Engineering Control Area as shown on Figure 2. As noted in O'Brien & Gere Inc. of North America, part of Ramboll's (OBG's) November 12, 2020 Dredge and Upland Excavation Areas Memo (OBG, 2020a), water level elevations in the canal measured during the Cap and Betterment construction have fluctuated between +1 and +2 City of Milwaukee Datum (CMD), resulting in the entire Unpaved Engineering Control Area being submerged up to the Paved Engineering Control Area. Due to these high water levels, following sediment excavation, the entire Unpaved Engineering Control Area was backfilled with riprap underlain by nonwoven geotextile underlain by the Cap on the reconstructed west bank of the canal. Post-construction monitoring of the portions of the Unpaved Engineering Control Area that are above the canal water level at the time of inspection will be visual and focus on erosion control. Post-construction monitoring of the portions of the Unpaved Engineering Control Area that are submerged beneath the canal water level at the time of inspection will be conducted in the same manner as the monitoring of the Subaqueous Engineering Control Area, as described below.

The largest area associated with this COMMP is the Subaqueous Engineering Control Area. Prior to capping activities, contaminated sediment was dredged from the west end of the canal to remove the highest concentrations of contaminants of concern (COCs) in this area. After dredging to the design elevations, capping activities were initiated within the Subaqueous Engineering Control Area and included the dredge area. The functions of the Subaqueous Engineering Control are to provide an isolation layer between possible receptors (e.g., benthic

Revised COMMP - 7_16_21.docx 4/13

community) and the underlying contaminated sediments, as well as to prevent migration of the COCs (metals and polycyclic aromatic hydrocarbons (PAHs)) into the water column.

This document describes post-construction monitoring and maintenance activities that will be performed for the Paved Engineering Control Area, the Unpaved Engineering Control Area, and the Subaqueous Engineering Control Area considering the Betterment (OBG, 2018). Monitoring and maintenance will be performed to ensure that the caps remain intact, physically stable, and protective over time.

The final long-term care plan under Wis. Stat. 292.12(d)(1) for the Subaqueous Engineering Control Area and the Unpaved Engineering Control Area will be issued at the time the WDNR approves closure under Wis. Admin. Code ch. NR 726. At the time of closure, the requirements of the COMMP will be superseded by WDNR's post-closure continuing obligations. The anticipated continuing obligations and associated financial assurance for the Site will be described in a Long-Term Care Plan (LTCP) to be submitted to WDNR following completion of the Cap and Betterment construction, either prior to or as part of the Site closure process.

Revised COMMP - 7_16_21.docx 5/13

2. ROD/ESD CAP AND BETTERMENT DESIGN SUMMARY

2.1 Unpaved Engineering Control Area - Summary

Sediment was excavated at the western terminus of the canal. The Cap was placed as backfill along the western bank. Riprap underlain by nonwoven geotextile was placed along the western canal slope for stability purposes.

2.2 Paved Engineering Control Area – Summary

The Paved Engineering Control Area already meets the requirements of the existing Cap Maintenance and Hard Surfacing Plan approved by the WDNR on September 1, 2009 (Appendix B) (WDNR, 2009). As such, the requirements of this approved plan are incorporated into the COMMP.

2.3 Subaqueous Engineering Control Area - Summary

Sediment in the canal was capped using imported aggregate as follows:

- <u>Stabilization Layer</u>: Placed over the canal bottom prior to placing the Cap. Stabilization layer aggregates generally consist of coarse-grained sand (torpedo sand) to provide a base for the Cap.
- <u>Cap</u>: As defined in the ROD/ESD (USEPA, 2011, 2016) and Work Plan (OBG, 2020b), and meeting the definition of a sediment cover per Wisconsin Statutes Chapter 292.01 (17m). The Cap consists of an average thickness of 12 or more inches across the entire canal area, with no areas less than nine-inches thick. Cap material consists of aggregates that entirely pass the 1.5-inch sieve.

A summary of the Cap layer completion, including field quality control verification and documentation was summarized in a memo submitted to the WDNR on February 11, 2021 (Ramboll, 2021). A corresponding WDNR approval letter was received on February 26, 2021 (WDNR, 2021).

Betterment was then placed on top of the Cap as follows:

• Full-Thickness Betterment:

- The Full-Thickness Betterment in the canal extends from approximately Station (STA)
 4+50 on the west to the eastern project limits (approximately STA 16+85).
- The Full-Thickness Betterment includes a minimum of 4.5 feet of aggregates that entirely pass the 1.5-inch sieve (same aggregate specification as the Cap aggregates).
- <u>Topping</u>: a minimum of 0.5 feet (six inches) of aggregates meeting the Wisconsin Department of Transportation's (WisDOT's) Select Crushed Material Specification 312 (Select Crushed).

• Low-Profile Betterment:

- Subaqueous conveyance channel (discussed further below) lining installed from approximately STA 2+25 to 4+50. Approximately two feet of Select Crushed, underlain by nonwoven geotextile.
- Riprap installed from approximately STA 1+50 (eastern limits of the Paved Engineering Control Area) to STA 2+25. 1.5 to 2 feet of aggregates meeting the WisDOT's Medium

Revised COMMP - 7_16_21.docx 6/13

Riprap Specification 606 (Medium Riprap), underlain by nonwoven geotextile. This includes the riprap apron placed at the combined sewer outfall (CSO) (discussed further below) and armor for the western bank of the canal.

There are two CSOs in the canal. The outfall discharges are identified as CSO 193 (formerly CSO-210) and CSO 194 (formerly CSO-211), as shown on Figure 2. At outfall CSO 193, a riprap apron is unnecessary due to the significant water column depth between the CSO invert and top of the Betterment that will dissipate discharge velocity from the CSO. For erosion protection at CSO 194, a riprap apron was constructed at the outfall. As shown in the Final Design Report (NRT, 2017c) plans, the riprap apron at outfall CSO 194 is approximately 19.5 feet wide at the outfall, extends approximately 36 feet from the outlet, and widens to approximately 41 feet at the end of the riprap apron. The following is a summary of the key CSO 194 (formerly CSO-211) aspects of the design that relate to the COMMP:

- 1. To accommodate both the Betterment placement at the west end of the canal and flow from the CSO 194 (formerly CSO-211), a subaqueous conveyance channel was constructed on top of the Cap in the western portion of the canal, as shown in Appendix C. The channel extends approximately 200 feet downstream of the CSO 194 (formerly CSO-211) riprap apron. The channel cross-section is trapezoidal, with a base width and elevation approximately equal to that of the riprap apron. The channel was lined with two feet of Select Crushed, and underlain by nonwoven geotextile, placed on top of the Cap, throughout its cross-section. The channel sides slope upwards at 4H:1V (Appendix C).
- 2. Based on the USACE's 2017 survey of the surface of the canal (USACE, 2017), the pre-construction sediment surface elevation was determined to be greater on the west end than the elevation observed during the remedial investigation (NRT, 2008) and used in the remedial design (NRT, 2017c). To allow for flow from CSO 194 (formerly CSO-211), up to seven feet of sediment was relocated and capped (by the Cap) to build the subaqueous conveyance channel. The relocation was conducted pursuant to Wis. Admin. Code ch. NR 718. WDNR approved relocation of sediment associated with subaqueous conveyance channel construction in an August 31, 2018 letter to Miller (Appendix D) (WDNR, 2018a). U.S. EPA confirmed in an April 30, 2018 email to OBG that the sediment relocation associated with subaqueous conveyance channel construction is not considered a design change by U.S. EPA (Appendix D).

Revised COMMP - 7_16_21.docx 7/13

3. CAP MONITORING AND MAINTENANCE

Post-construction monitoring and contingency response actions are required for the cap areas that make up the Site, including the Paved Engineering Control Area, Unpaved Engineering Control Area, and Subaqueous Engineering Control Area.

Results of monitoring efforts will be recorded and provided to the WDNR in Post-Construction Monitoring Reports. Monitoring activities and responses are described in the following sections for each of the areas.

3.1 Paved Engineering Control Area Monitoring

The Site includes a Paved Engineering Control Area at the west end of the canal. The condition of the Paved Engineering Control Area will be documented through annual visual inspection of the area. Since regular facility operations in this area will continue following construction, future monitoring will be performed in accordance with the existing facility-wide Cap Maintenance and Hard Surfacing Plan approved by WDNR on September 1, 2009 (Appendix B) (WDNR, 2009). Annual inspection and maintenance logs will be maintained per the example provided in Exhibit A to the Cap Maintenance and Hard Surfacing Plan (WDNR, 2009). A maintenance log template is provided as Appendix E.

Monitoring requirements of the existing Cap Maintenance and Hard Surfacing Plan (WDNR, 2009) include:

- Annual Inspection Inspect annually, preferably in the spring after all snow and ice has melted and identify deterioration, cracks or other potential problems that can cause exposure to underlying soils and evaluate damage due to settling, exposure to the weather, wear from traffic operations, increasing age and other factors. Any area where soils have become or are likely to become exposed will be documented in an inspection log which will include recommendations for necessary repairs and the documentation of the completion of those repairs. The inspections will be performed by Miller Compressing or their designated representative. The inspection log will be kept at Miller Compressing Company and available for submittal or inspection by the WDNR representative upon their request during normal business hours.
- Maintenance Activities If problems are noted during the annual inspections or at any other time during the year, repairs will be scheduled as soon as practical. Repairs may include patching and filling or larger resurfacing or construction activities. In the event that necessary maintenance activities expose the underlying soil, Miller Compressing Company must inform maintenance workers of the direct contact exposure hazard and provide them with appropriate personal protection equipment ("PPE"). Miller Compressing Company must notify the WDNR prior to any excavation activities. All soils being removed from the site must be treated, stored, and disposed of by Miller Compressing Company in accordance with applicable local, state, and federal law.

Note that inspection of the Paved Engineering Control Area is not included in the Cap Maintenance and Hard Surfacing Plan (WDNR, 2009). As such, while Paved Engineering Control Area inspection procedures will generally be performed in accordance with the Cap Maintenance and Hard Surfacing Plan (WDNR, 2009), differences from the activities described above will include:

Revised COMMP - 7_16_21.docx 8/13

- An initial inspection of the Paved Engineering Control Area will be conducted to provide a
 baseline for future inspections. The initial inspection will be completed within 90 days of
 WDNR's approval of this revised COMMP. Subsequent inspections will be conducted annually,
 typically in or around May.
- Paved Engineering Control inspection logs will be submitted to WDNR, through the Remediation and Redevelopment Program Submittal Portal, upon completion. A request from WDNR will not be required prior to submittal.

3.2 Unpaved Engineering Control Area Monitoring

The Site includes an Unpaved Engineering Control Area at the west end of the canal. Post-construction monitoring of portions of the Unpaved Engineering Control area that are above the canal water level during monitoring will consist of visual inspection and focus on erosion control. No operations occur in this area; therefore, reviews will be performed during the monitoring events for the Subaqueous Engineering Control Area as described in Section 3.3. A modified version of WDNR Form 4400-305 (Appendix E) will be prepared and completed for each inspection event and submitted to the WDNR as an attachment to the Post-Construction Monitoring Reports. The riprap zone above the OHWM on the west bank of the canal will be inspected to identify potential erosion and any loss of riprap into the canal. If needed, the riprap will be repaired in accordance with the Technical Specifications, provided in Appendix H of the Final Design Report (NRT, 2017a).

Post-construction monitoring of portions of the Unpaved Engineering Control area that are below the canal water level during monitoring will be conducted in the same manner as the monitoring of the Subaqueous Engineering Control Area, as described in Section 3.3.

3.3 Subaqueous Engineering Control Area Monitoring

Monitoring events associated with the construction phase of the project are described in the CQAPP (NRT, 2016). The post-closure monitoring events will be described in the LTCP. The post-construction, pre-closure monitoring events will be conducted as described by this COMMP and reported to the WDNR within 180 days following the monitoring event. An approval request for cessation of COMMP activities will be submitted to the WDNR with the Site closure request. At the time of closure, the requirements of the COMMP will be superseded by WDNR's post-closure continuing obligations. The anticipated post-closure continuing obligations for the Site will be described in the LTCP.

Post-construction, pre-closure Subaqueous Engineering Control Area and erosion monitoring events will be performed annually. In addition, monitoring will be conducted following abnormal weather events (e.g., rainfall greater than the 25-yr, 24-hr storm event). The 25-year, 24-hour storm events will be defined by the National Oceanic and Atmospheric Administration (NOAA) Precipitation Frequency Data Server (PFDS) (NOAA, 2021) at the time of the event (currently >4.56 inches of rainfall within 24 hours). Storm-related monitoring events will occur within 60 days of the storm event, weather conditions permitting. Storm-related monitoring events will satisfy the annual monitoring event requirement, but if an annual event has already been performed, additional event(s) must be conducted that year if rainfall greater than the 25-year, 24-hour storm event occurs.

Revised COMMP - 7_16_21.docx 9/13

3.3.1 Purpose

Bathymetric surveys were completed for the Cap during construction, as required by the U.S. EPA approved design (NRT, 2017c). These surveys included the Betterment. The purpose of the bathymetric surveys was to document surface elevations of the Cap and Betterment to obtain WDNR approval of construction. The survey methods and results will be incorporated into the Construction Documentation Report to be submitted and reviewed by WDNR under the Negotiated Agreement (WDNR, 2018c).

The purpose of post-construction surveys is to demonstrate that the Cap remains in place. The Cap is buried beneath the Betterment and a post-construction bathymetric survey of the Cap is not feasible. The post-construction monitoring requirements will be met by demonstrating that the Betterment remains in place through the methods described herein.

Post-construction monitoring is designed to verify the Cap remains in place by examining the Betterment. Verification of the presence of the Betterment will confirm that the Cap is in place and, thus, the ROD/ESD (USEPA, 2011, 2016) remedy remains protective of human health and the environment. Following documentation of construction completion, poling surveys, as described below, will be the primary method to demonstrate that the Betterment is intact. Poling surveys are to be conducted at least annually based on the schedule provided in Section 3.3. Supplemental evaluation will include completion of a bathymetric survey and isopach maps three years from the date that a bathymetric survey was completed as part of construction activities (May 11th, 2021), and every five years thereafter.

3.3.2 Poling and Bathymetric Surveys

Post-construction verification monitoring events will consist of a poling survey of the Betterment, the conveyance channel, and the CSO 194 (formerly CSO-211) riprap apron at approximately 25 verification locations, as shown in Figure 3. A real-time kinematic (RTK) global positioning system (GPS) will be used to navigate to proposed locations and log actual poling locations. The poling rod will be used to confirm the presence of riprap or Select Crushed atop the geotextile in the CSO 194 apron and conveyance channel and confirm the presence of Select Crushed throughout the rest of the Subaqueous Engineering Control Area. As described in the Technical Specifications included in the approved Chapter 30 Permit Application for the Betterment (OBG, 2018), the majority of the Betterment to be placed on top of the Cap consists of aggregates that entirely pass the 1.5-inch sieve. However, the top few inches of the Betterment (Topping) consists of Select Crushed (coarser aggregate). If poling indicates that riprap or Select Crushed is not present atop the geotextile in the CSO 194 apron and conveyance channel (bare geotextile), additional evaluation or repair will be conducted, as necessary. Similarly, if poling indicates the absence of the Topping (Select Crushed) in the Subaqueous Engineering Control Area outside of the conveyance channel, additional evaluation or repair will be conducted, as necessary. A flowchart outlining the requirements for poling survey verification of fill material is provided as Figure 4.

The poling rod will also be used to measure canal water depth atop the Betterment. Water depth will be subtracted from canal water elevation to determine the elevation of the top of the Betterment. Canal water elevation will be measured using a gaging station installed during construction. The elevations of the top of the Betterment will be compared to the elevations provided in the bathymetric and poling survey(s) completed previously in the same or similar locations.

Revised COMMP - 7_16_21.docx 10/13

Unless otherwise agreed by DNR or at which time an approved LTCP supersedes the COMMP, to further demonstrate the integrity and stability of the Cap, a bathymetric survey event will be completed three years from the date that a bathymetric survey was completed as part of construction activities (May 11th, 2021), and every five years thereafter. These events will include the completion of isopach maps of the top of the Betterment. Bathymetric surveys will be performed using an RTK GPS and a 200 kHz single-beam (or multi-beam) echosounder with 15-foot spacing between survey lines (not applicable for multi-beam) and in accordance with the USACE Engineer Manual for Engineering Design – Hydrographic Surveying (EM 1110-2-1003) (USACE, 2013). Surveys will reference the CMD.

Surveys performed during construction have indicated the soft sediment under the Cap and Betterment is consolidating under the weight of the aggregate placed in the canal, as expected. As such, a post-construction bathymetric survey surface that is lower than the Betterment surface as-built survey surface documented at the time of construction completion is not indicative of a loss of Betterment or Cap material. Bathymetric survey data collected from post-construction monitoring events will be compared to the as-built Cap surface to be established in the Construction Completion Report (generally two feet below the as-built Betterment surface in the west end of the canal and five feet below the as-built Betterment surface for the rest of the canal). If the post-construction bathymetric survey surfaces are above the as-built Cap surface, no further action will be taken. If post-construction bathymetric survey surfaces are below the as-built Cap surface, additional evaluation will be conducted as necessary. Additional evaluation will include post-survey poling in these areas to confirm that the riprap or Select Crushed Betterment atop the Cap remains intact. If necessary, coring (push core and/or vibracore) may be attempted to verify the thickness of the Betterment and/or Cap. If exposed underlying canal sediment is confirmed, a Cap repair will be conducted. If necessary, repair is expected to include the addition of aggregate cover material in compliance with the Technical Specifications provided in Appendix H of the Final Design Report (NRT, 2017a). Aggregate materials will be added to meet the Cap thickness and minimum slope requirements indicated in the Final Design Report (NRT, 2017c). Following the addition of aggregate materials during repair events, a localized bathymetric survey will be conducted to document the surface elevations of the restored areas of the Cap. If WDNR concurrence is obtained, methods other than the addition of aggregate materials may be used to restore the Cap to be protective of human health and the environment. Post-Construction Monitoring Reports will be submitted to the WDNR following each poling or bathymetric survey monitoring event to document results. If additional evaluation or repair is conducted, it will be discussed in these reports.

Inspection logs for the Unpaved Engineering Control Area, as discussed in Section 3.2, will be attached to the Post-Construction Monitoring Reports for the portion of the Unpaved Engineering Control Area that is above the canal water level.

3.4 Post-Construction Plan Modification Process

Given the potential for additional fill material to be added to the canal above the Betterment (i.e. wetland construction) prior to Site closure, as well as the expectation that post-construction maintenance and monitoring activities will demonstrate that the caps remain intact, physically stable, and protective over time, COMMP modifications may be appropriate as the monitoring occurs. Alternative monitoring and documentation activities associated with the Unpaved Engineering Control Area and the Subaqueous Engineering Control Area, and/or frequency of these activities, may be proposed, as warranted, through a COMMP modification submitted to the WDNR. Proposed alternative COMMP activities and/or schedules would continue to confirm the stability and protectiveness of the caps until the COMMP is superseded.

Revised COMMP - 7_16_21.docx 11/13

4. REFERENCES

National Oceanic and Atmospheric Administration. NOAA's National Weather Service, Hydrometeorological Design Studies Center, Precipitation Frequency Data Server (PFDS). NOAA's National Weather Service. https://hdsc.nws.noaa.gov/hdsc/pfds/. Accessed April 27, 2021.

Natural Resource Technology, Inc. July 24, 2008. *Completion Report, Burnham Canal, Milwaukee, Wisconsin.*

Natural Resource Technology, Inc. July 29, 2016. Construction Quality Assurance Project Plan Revision 2. Burnham Canal Superfund Alternative Site, Milwaukee, Milwaukee County, Wisconsin.

Natural Resource Technology, Inc. September 21, 2017a. *Appendix H Technical Specifications, Final Design Report Revision 1. Burnham Canal Superfund Alternative Site, Milwaukee, Milwaukee County, Wisconsin.*

Natural Resource Technology, Inc. September 21, 2017b. *Cap Operations, Maintenance, and Monitoring Plan Revision 4. Burnham Canal Superfund Alternative Site, Milwaukee, Milwaukee County, Wisconsin.*

Natural Resource Technology, Inc. September 21, 2017c. Final Design Report Revision 1. Burnham Canal Superfund Alternative Site, Milwaukee, Milwaukee County, Wisconsin.

Natural Resource Technology, Inc. September 21, 2017d. *Institutional Control and Implementation Assurance Plan. Burnham Canal Superfund Alternative Site, Milwaukee, Milwaukee County, Wisconsin.*

O'Brien & Gere Engineers, Inc. May 14, 2018. Water Resources Application for Project Permits – Burnham Canal Betterment. WP-IP-SE-2018-41-X05-14T19-34-00.

O'Brien & Gere, Inc. of North America, part of Ramboll. November 12, 2020a. *Dredge and Upland Excavation Areas Memo. Burnham Canal Superfund Alternative Site, Milwaukee, Milwaukee County, Wisconsin.*

O'Brien & Gere, Inc. of North America, part of Ramboll. October 29, 2020b. *Remedial Action Work Plan. Burnham Canal Superfund Alternative Site, Milwaukee, Milwaukee County, Wisconsin.*

Ramboll Americas Integrated Solutions, Inc. February 11, 2021. Cap Completion Memo. Burnham Canal Superfund Alternative Site, Milwaukee, Milwaukee County, Wisconsin.

US Army Corps of Engineers. November 30, 2013. *Engineering and Design. Hydrographic Surveying. EM 1110-2-1003.*

US Army Corps of Engineers. May 25, 2016. MEMORANDUM FOR COMMANDER, Great Lakes and Ohio River Division. SUBJECT: Implementation Guidance for Section 6004(a)(17) of the Water Resources Reform and Development Act of 2014 (WRRDA 2014) – Burnham Canal, Wisconsin.

US Army Corps of Engineers. October 6, 2017. *Design Documentation Report, Burnham Canal, Milwaukee Estuary Area of Concern, Milwaukee, Wisconsin.*

Revised COMMP - 7_16_21.docx 12/13

United States Environmental Protection Agency, September 2011. Record of Decision. Burnham Canal Superfund Alternative Site, Milwaukee County, Wisconsin.

United States Environmental Protection Agency. February 2016. *Explanation of Significant Differences*. *Burnham Canal Superfund Alternative Site*, *Milwaukee County*, *Wisconsin*.

Wisconsin Department of Natural Resources, September 1, 2009. Remedial Action / Hard Surfacing Plan, Miller Compressing Site – Bruce Street Facility, 1640 w Bruce Street, Milwaukee, WI, FID# 241213720, BRRTS# 02-41-246029.

Wisconsin Department of Natural Resources. August 31, 2018a. Approval to Manage Contaminated Material under Wis. Admin. Code § NR 718.15, Miller Compressing (Burnham Canal) (ALT SF), 1640 West Bruce Street, Milwaukee, WI.

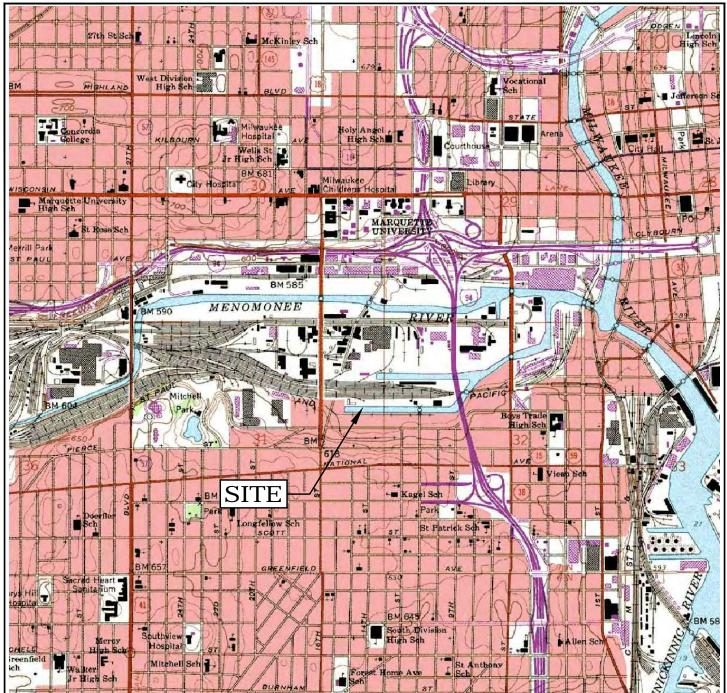
Wisconsin Department of Natural Resources. July 6, 2018b. *Miscellaneous Structures & Dredging PERMITS. IP-SE-2018-41-00631 (Dredging), IP-SE-2018-41-00635 (Stabilization Layer and Cap), IP-SE-2018-41-01442 (Betterment Fill).*

Wisconsin Department of Natural Resources. November 27, 2018c. Negotiated Agreement, In the Matter of: Miller Compressing Company, 1640 West Bruce Street, Milwaukee, WI 53204.

Wisconsin Department of Natural Resources. February 26, 2021. Comments Regarding Cap Completion Memo. Burnham Canal Superfund Alternative Site, Milwaukee, WI.

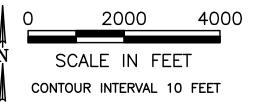
Revised COMMP - 7_16_21.docx 13/13

FIGURES



SOURCE: EARTHVISIONS U.S. TERRAIN SERIES, © EARTHVISIONS, INC. 603-433-8500. USGS 7.5 MINUTE QUADRANGLE, MILWAUKEE. DATED 1958. PHOTOREVISED 1971.





SITE LOCATION MAP

PROJECT NO. 2117/7.1

DRAWING NO.

2117-7-A01



BURNHAM CANAL SUPERFUND ALTERNATIVE SITE CAP OPERATIONS, MAINTENANCE, AND MONITORING PLAN REVISION 3

MILLER COMPRESSING COMPANY MILWAUKEE, WISCONSIN

FIGURE NO.

DRAWN: DMD DATE: 05/04/15 CHK'D: Y Z DATE: 02/02/16 APP'D: RJB DATE: 02/02/16



PROJECT NO. 2117/7.1

RESOURCE TECHNOLOGY

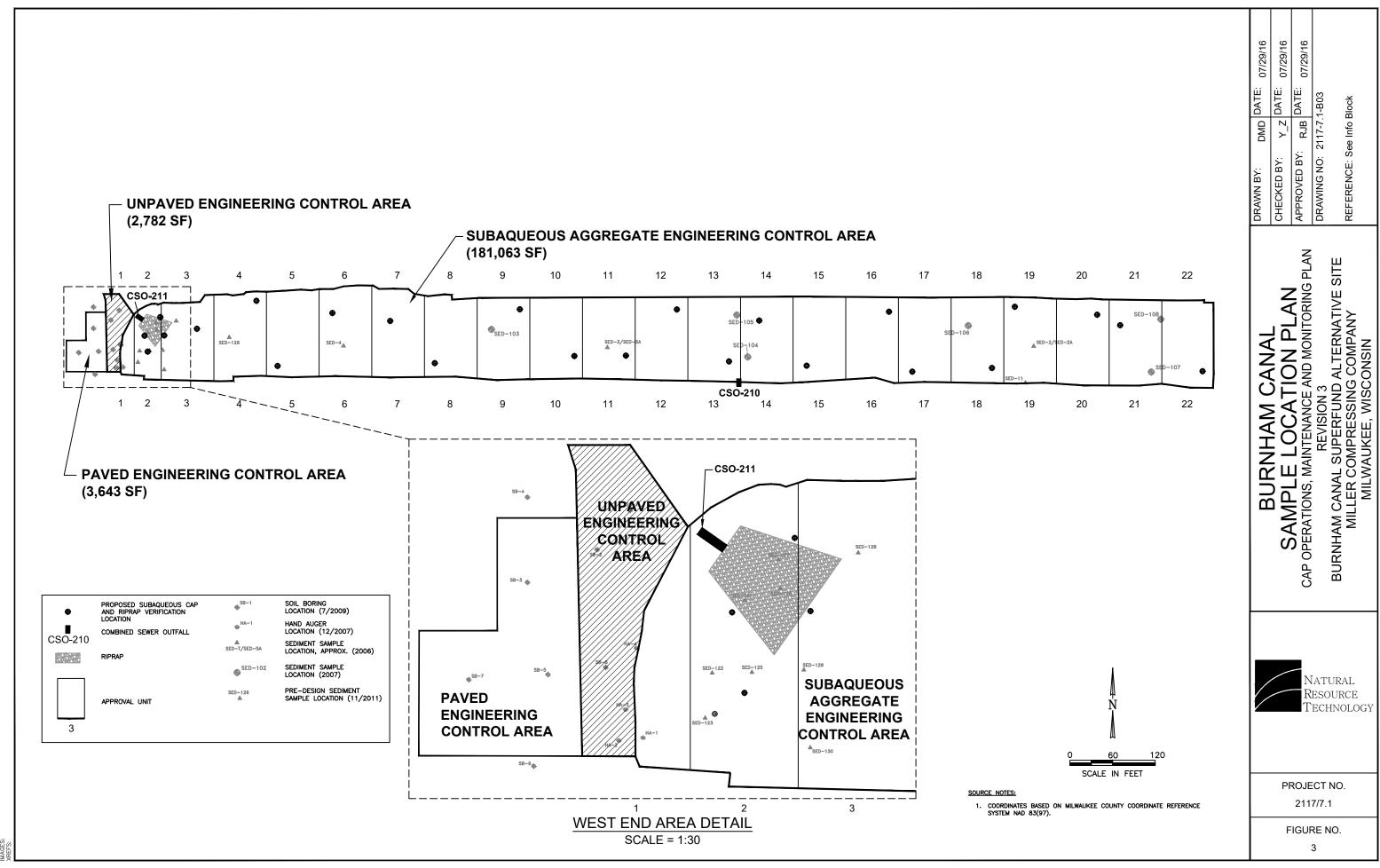
SITE

FIGURE NO.

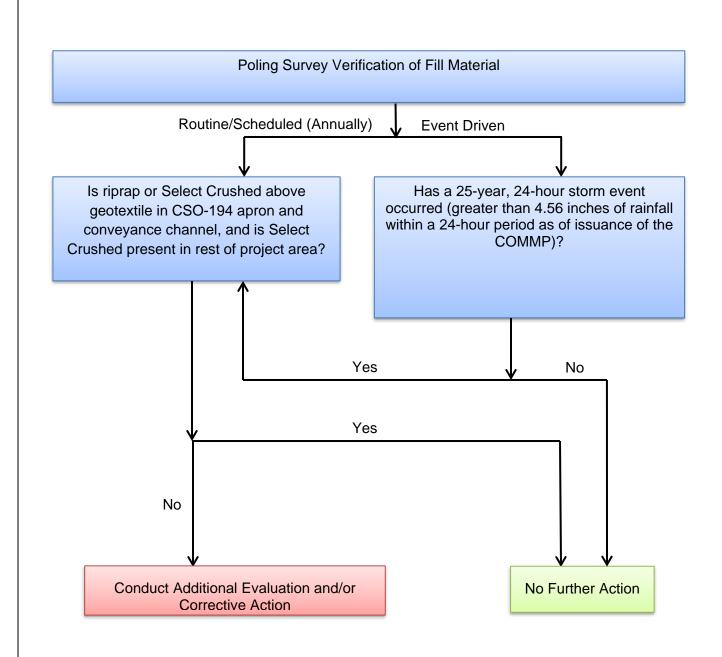
CAP OPERATIONS, MAINT

BURNHAM CANAL S MILLER CO MILWA

2



oul 12, 2017 2: 22pti PLOTIED D1: Millispam SAYED D1: Millispam Y. Mapping/Projects/21/2117/CAD/7-1/Appendix F COMMP/2117-7:1-B03.dwg Layouti



Notes:

Flowchart developed to summarize COMMP Section 3.3.2

Event driven monitoring events will satisfy the annual monitoring requirement, but annual monitoring will not satisfy the event driven monitoring requirement

Flowchart may be revised with WDNR approval of COMMP modification, per COMMP Section 3.4



POLING SURVEY VERIFICATION OF FILL MATERIAL FLOWCHART

PROJECT NO. 67830.830

BURNHAM CANAL SUPERFUND ALTERNATIVE SITE MILLER COMPRESSING COMPANY MILWAUKEE, WISCONSIN

FIGURE NO.

APPENDIX A WDNR CHAPTER 30 PERMIT APPLICATION APPROVAL

Scott Walker, Governor Daniel L. Meyer, Secretary Telephone 608-266-2621 Toll Free 1-888-936-7463 TTY Access via relay - 711



July 6, 2018

IP-SE-2018-41-01442, 00631, 00635

Miller Compressing Company c/o Jon Spigel 1640 West Bruce Street Milwaukee, WI 53204

Dear Mr. Spigel:

The Department of Natural Resources has completed its review of your applications for permits to remove materials from/and place a structure on the bed of the Burnham Canal, in the City of Milwaukee, Milwaukee County. You will be pleased to know your applications are approved.

I am attaching a copy of your permit, which lists the many important conditions that must be followed to protect water quality and habitat. A copy of the permit must be posted for reference at the project site. Please read your permit conditions carefully so that you are fully aware of what is expected of you.

Please note you are required to submit photographs of the completed project within 7 days after you've finished construction. This helps both of us to document the completion of the project and compliance with the permit conditions.

Your next step will be to notify me of the date on which you plan to start construction and again after your project is complete.

If you have any questions about your permits, please call me at (414) 263-8628 or email elaine.johnson@wisconsin.gov.

Sincerely,

Elaine Johnson

Water Management Specialist

Enclosure: Attachment A: Riparian Owners and Agency Agreement



cc: Mark Walter- O'Brien & Gere Engineers, Inc. (OBG)

Mark Thimke- Foley & Lardner LLP

April Marcangeli- U.S. Army Corps of Engineers

Kurt Sprangers- City of Milwaukee

Michelle Scott, Josh Wied, Judy Fassbender, Marsha Burzynski, Bryan Hartsook,

Susan Eichelkraut- WDNR

Mid- City Foundry, PO Box 04696 Milwaukee, WI 53204- Riparian Owner

Graymont Western Lime, Inc., PO Box 57 West Bend, WI 53095- Riparian Owner

Bruce Street Properties, LLC, 1228 W Bruce St., Milwaukee, WI 53204- Riparian

Owner

Bernard Klein & Geraldine Klein, C/O Klein Properties, PO Box 241777

Milwaukee, WI 53224- Property Owner

AKSS, LLC 1102 W Bruce St., Milwaukee, WI 53204- Riparian Owner

STATE OF WISCONSIN Miscellaneous structures & Dredging PERMITS DEPARTMENT OF NATURAL RESOURCES IP-SE-2018-41-00631 (Dredging) IP-SE-2018-41-00635 (Stabilization Layer and Cap) IP-SE-2018-41-01442 (Betterment fill)

Miller Compressing Company, also acting as agent for other riparian owners in the project area, is hereby granted under Section 30.12(3m) & Section 30.20(2), Wisconsin Statutes, a permit to remove materials from and to place a structure on the bed of the Burnham Canal, in the City of Milwaukee, Milwaukee County, also described as being in the SE1/4 of the NE1/4 of Section 31, Township 07 North, Range 22 East, subject to the following conditions:

PERMIT

- 1. A pre-construction meeting is required and shall include, at a minimum, the contractor, DNR, and the permittee. The preconstruction meeting shall be held at least 30 days prior to the start of in-water work activities. You shall provide an updated means and methods plan from the selected contractor(s) at least 10 days prior to the preconstruction meeting for Department review. This information shall include, but is not limited to, an updated construction sequence, staging plans from the contractor, final disposal location(s), project timelines and types/locations of turbidity controls.
- Please contact Brad Eggold, Department Fisheries Supervisor, at (414) 382-7921 to determine the extent of the fish in the project area. If directed, the applicant and contractor should be ready to remove any stranded fish to areas downstream of the project area.
- 3. You must notify Elaine Johnson at phone (262) 574-2132 or email elaine.johnson@wisconsin.gov before starting construction and again not more than 5 days after the project is complete.
- 4. You must complete the project as described on or before 7/6/2021. If you will not complete the project by this date, you must submit a written request for an extension prior to expiration of the initial time limit specified in the permit. Your request must identify the requested extension date. The Department shall extend the time limit for an individual permit or contract for no longer than an additional 5 years if you request the extension before the initial time limit expires. You may not begin or continue construction after the original permit expiration date unless the Department extends the permit in writing or grants a new permit.
- 5. This permit does not authorize any work other than what you specifically describe in your application and plans, and as modified by the conditions of this permit. If you wish to alter the project or permit conditions, you must first obtain written approval of the Department.
- 6. Before you start your project, you must first obtain any permit or approval that may be required for your project by local zoning ordinances and by the U.S. Army Corps of Engineers. You are responsible for contacting these local and federal authorities to determine if they require permits or approvals for your project. These local and federal authorities are responsible for determining if your project complies with their requirements.

- Upon reasonable notice, you shall allow access to your project site during reasonable hours to any Department employee who is investigating the project's construction, operation, maintenance or permit compliance.
- The Department may modify or revoke this permit for good cause, including if the project is not completed according to the terms of the permit or if the Department determines the activity is detrimental to the public interest.
- 9. You must post a copy of this permit at a conspicuous location on the project site, visible from the waterway, for at least five days prior to construction, and remaining at least five days after construction. You must also have a copy of the permit and approved plan available at the project site at all times until the project is complete.
- 10. Your acceptance of this permit and efforts to begin work on this project signify that you have read, understood and agreed to follow all conditions of this permit.
- 11. You must submit a series of photographs to the Department, within one week of completing work on the site. The photographs must be taken from different vantage points and depict all work authorized by this permit.
- 12. You, your agent, and any involved contractors or consultants may be considered a party to the violation pursuant to Section 30.292, Wis. Stats., for any violations of Chapter 30, Wisconsin Statutes, or this permit.
- 13. Construction shall be accomplished in such a manner as to minimize erosion and siltation into surface waters. Erosion control measures (such as silt fence and straw bales) must meet or exceed the technical standards of ch. NR 151, Wis. Adm. Code. The technical standards are found at: http://dnr.wi.gov/topic/stormwater/standards/const_standards.html.
- 14. All equipment used for the project including but not limited to tracked vehicles, barges, boats, hoses, sheet pile and pumps shall be de-contaminated for invasive and exotic viruses and species prior to use and after use.

The following steps must be taken <u>every time</u> you move your equipment to avoid transporting invasive and exotic viruses and species. To the extent practicable, equipment and gear used on infested waters shall not be used on other non-infested waters.

- 1. Inspect and remove aquatic plants, animals, and mud from your equipment.
- Drain all water from your equipment that comes in contact with infested waters, including but not limited to tracked vehicles, barges, boats, hoses, sheet pile and pumps.
- 3. **Dispose** of aquatic plants, animals in the trash. Never release or transfer aquatic plants, animals or water from one waterbody to another.
- 4. Wash your equipment with hot (>140° F) and/or high pressure water.
 - OR -

Allow your equipment to dry thoroughly for 5 days.

- 15. A Carriage and/or Interstitial Water Resulting from Dredging Operations Wisconsin Pollutant Discharge Elimination System (WPDES) discharge permit is required prior to discharge of return or interstitial water to surface waters or groundwater systems. Dewatering and monitoring activities shall comply with the standards, conditions, sampling and monitoring requirements of the WPDES approval. Please contact Susan Eichelkraut at (414) 263-8682 or Susan Eichelkraut@Wisconsin.gov for further information on this review.
- 16. You must dredge to the dimensions and elevations shown on your approved plans and application materials. Removal shall not exceed the depths and locations specified in the approved plans and approved application materials.
- 17. The estimated maximum volume of materials to be dredged under this permit is 2,300 cubic yards. You shall submit final documentation/information indicating how much material was removed from the waterway upon completion of the project.
- 18. You must submit the information (name and address) of the final disposal location(s) for the dredged material prior to performing the dredging activities.
- 19. You must place all of the dredged materials at an approved landfill.
- 20. You must use proper methods for the excavation, loading, hauling and disposal of all materials. Sealed trucks must be used to eliminate any leakage onto public roadways. If any spillage does occur, it must be cleaned-up immediately.
- 21. You are required to install in-water turbidity controls, such as a silt curtain(s), in the waterway around your project. The project plans indicate a silt curtain will be placed at the downstream end of the project adjacent to the 11th Avenue bridge. Additionally, a steel sheet pile wall will be placed west of the 11th Avenue bridge and a supplemental silt curtain may be placed around the dredge area during dredge operations.
- 22. Any area where topsoil is exposed during construction must be immediately seeded and mulched or riprapped to prevent soil from being eroded and washed into the waterway.
- 23. Appropriate erosion control measures must be in-place and effective during every phase of this project.
- 24. You must use clean, washed aggregate fill material to cap the sediment in the waterway.
- 25. The steel sheet pile wall shall be cut-off below the water surface at the approximate elevation of the top of the betterment fill material.
- 26. You must submit documentation from the City of Milwaukee indicating that the project is in compliance with their floodplain ordinance.
- 27. You must perform a post-construction, bathymetric survey of the completed project area. This survey shall be submitted to the Department Water Management Specialist within 60 days completion of the project.

FINDINGS OF FACT

- Miller Compressing Company has filed applications, as an agent for various riparian owners, for permits to remove materials and place a structure on the bed of the Burnham Canal, in the City of Milwaukee, Milwaukee County, also described as being in the SE1/4 of the NE1/4 of Section 31, Township 07 North, Range 22 East.
- 2. Miller Compressing Company has signed an agreement with the various riparian owners along the canal authorizing Miller Compressing Company to act as an agent for the various riparian property owners in the project area (Attachment A).
- 3. IP-SE-2018-41-00631: Burnham Canal Dredging: The project will address contaminated sediment in the Burnham Canal Superfund Alternative Site and allow for the placement of the voluntary betterment fill material. The work will involve the mechanical removal of 2,300 cubic yards of sediment (below the ordinary high water mark of the canal) along the western end of the canal. Sediment designated to be removed from the West End Dredge Area, as required by the United States Environmental Protection Agency (USEPA) Explanation of Significant Differences/Record of Decision (ESD/ROD) will be dewatered onsite and trucked to final disposal at an approved landfill. Remaining material (1,400 cubic yards) excavated outside the footprint of (or east of) the West End Dredge Area will be reused in the canal as part of the conveyance channel described below as part of work activities authorized under IP-SE-2018-41-01442.

IP-SE-2018-41-00635: Remedial Subaqueous Aggregate Cap: This portion of the project involves the placement of the Remedial Subaqueous Aggregate Cap over the sediment in the canal, as required by the USEPA remedy for the site. A stabilization layer 4 feet deep, and Remedial Subaqueous Aggregate Cap 12 inches deep, will be placed beginning at the west end of the canal and continue east to the 11th Street Bridge (approximately 200,000 square feet of area to be capped).

IP-SE-2018-41-01442: Voluntary Betterment Fill Material: The project entails placing the voluntary betterment fill material in the canal, over the aggregate cap, to serve as a base for an anticipated future urban wetland to be constructed by others. This layer will be 5 feet in depth and cover approximately 200,000 square feet of area. The project also involves placement of rock riprap over geotextile fabric at an existing sewer outfall (CSO 194) located at the west end of the canal. To provide for conveyance of flow from CSO 194, a conveyance channel will be constructed on top of the Remedial Subaqueous Aggregate Cap in the western portion of the Canal adjacent to, and downstream of, the CSO 194 riprap apron. The channel cross-section will be trapezoidal. The channel will be lined with nonwoven geotextile and riprap, or material meeting the WisDOT Select Crushed Material Specification, at approximately the same elevation and thickness as the riprap apron. The channel will start at the end of the riprap apron at approximately STA 2+25 and extend to approximately STA 4+25, as shown on Sheet C035 in the Plans. A sheet pile wall will be installed at the west side of the 11th Avenue bridge. The wall will be cut-off below the water surface, at the approximate elevation of the top of the betterment material, to allow for flow through the canal.

Turbidity controls will be in place prior to commencing with construction activities.

- 4. A public informational hearing was held on June 8, 2018 at 10am at the United Community Center, 1028 S. 9thSt. Milwaukee, WI 53204, Conference Room 2. Eleven attendance slips were completed by attendees: 7 attendee slips indicated support of the project, 2 slips indicated as interest may appear, and 2 slips were left blank. Two comments were received during the public comment period.
- The Department has completed an investigation of the project site and has evaluated the project as described in the application and plans.
- The Burnham Canal is a navigable in fact artificially dredged channel that connects to the Menomonee River and is a navigable water of the state.
- 7. The proposed project, if constructed in accordance with this permit, will not adversely affect water quality, will not increase water pollution in surface waters and will not cause environmental pollution as defined in s. 283.01(6m), Wis. Stats.
- 8. The proposed project will not impact wetlands if constructed in accordance with this permit.
- 9. The Department of Natural Resources has determined that the agency's review of the proposed project constitutes an equivalent analysis action under s. NR 150.20(2), Wis. Adm. Code. The Department has considered the impacts on the human environment, alternatives to the proposed projects and has provided opportunities for public disclosure and comment. The Department has completed all procedural requirements of s. 1.11(2)(c), Wis. Stats., and NR 150, Wis. Adm. Code for this project.
- 10. The Department of Natural Resources and the applicant have completed all procedural requirements and the project as permitted will comply with all applicable requirements of Sections 30.12(3m), Wisconsin Statutes and Chapters NR 102, 103, 329, 345, 347 of the Wisconsin Administrative Code.
- 11. The structure or deposit will not materially obstruct navigation because there will be sufficient depth for vessels to navigate within the project area. The project may impede navigation during construction activities due to the placement of the turbidity curtains and steel sheet piling. However, the turbidity curtains will be removed, and the sheet pile cut down to grade, upon completion of the project.
- 12. The structure or deposit will not be detrimental to the public interest. The project is to address contaminated soil and sediment in the Burnham Canal Superfund Alternative Site. The selected remedial action for the canal is set forth in the Record of Decision signed by the United States Environmental Protection Agency (USEPA) with concurrence from the Wisconsin Department of Natural Resources. The project is in the public's interest. The project also involves voluntary placement of additional capping material that may serve as the base of an anticipated future urban wetland within the canal (to be constructed by others).
- 13. The activity will not cause environmental pollution as defined in s. 299.01(4).
- 14. No material injury will result to the riparian rights of any riparian owners of real property that abuts any water body that is affected by the activity.

CONCLUSIONS OF LAW

The Department has authority under the above indicated Statutes and Administrative Codes, to issue a
permit for the construction and maintenance of this project.

NOTICE OF APPEAL RIGHTS

If you believe that you have a right to challenge this decision, you should know that the Wisconsin statutes and administrative rules establish time periods within which requests to review Department decisions shall be filed. For judicial review of a decision pursuant to sections 227.52 and 227.53, Wis. Stats., you have 30 days after the decision is mailed, or otherwise served by the Department, to file your petition with the appropriate circuit court and serve the petition on the Department. Such a petition for judicial review shall name the Department of Natural Resources as the respondent.

To request a contested case hearing of any individual permit decision pursuant to section 30.209, Wis. Stats., you have 30 days after the decision is mailed, or otherwise served by the Department, to serve a petition for hearing on the Secretary of the Department of Natural Resources, P.O. Box 7921, Madison, WI, 53707-7921. The petition shall be in writing, shall be dated and signed by the petitioner, and shall include as an attachment a copy of the decision for which administrative review is sought. If you are not the applicant, you must simultaneously provide a copy of the petition to the applicant. If you wish to request a stay of the project, you must provide information, as outlined below, to show that a stay is necessary to prevent significant adverse impacts or irreversible harm to the environment. If you are not the permit applicant, you must provide a copy of the petition to the permit applicant at the same time that you serve the petition on the Department.

The filing of a request for a contested case hearing is not a prerequisite for judicial review and does not extend the 30 day period for filing a petition for judicial review.

A request for contested case hearing must meet the requirements of section 30.209, Wis. Stats., and sections NR 2.03, 2.05, and 310.18, Wis. Admin. Code, and if the petitioner is not the applicant the petition must include the following information:

- A description of the objection that is sufficiently specific to allow the department to determine which provisions of this section may be violated if the proposed permit or contract is allowed to proceed.
- A description of the facts supporting the petition that is sufficiently specific to determine how the petitioner believes the project, as proposed, may result in a violation of Chapter 30, Wis. Stats;.
- A commitment by the petitioner to appear at the administrative hearing and present information supporting the petitioner's objection.

If the petition contains a request for a stay of the project, the petition must also include information showing that a stay is necessary to prevent significant adverse impacts or irreversible harm to the environment.

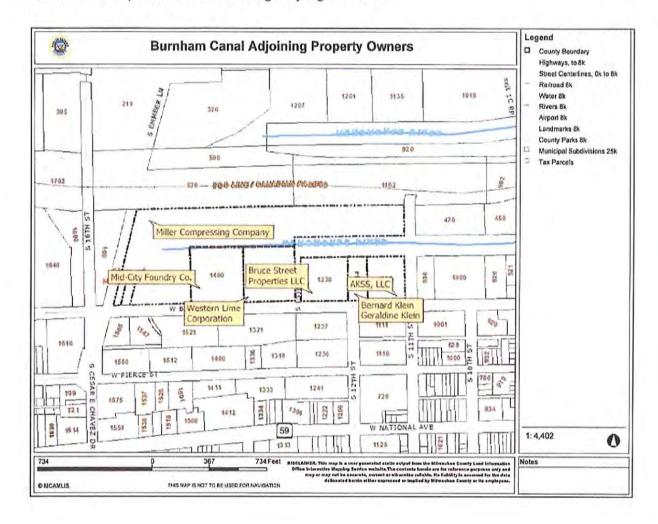
Dated at Waukesha Service Center, Wisconsin on 7/6/2018.

STATE OF WISCONSIN DEPARTMENT OF NATURAL RESOURCES For the Secretary

By

Elaine Johnson Water Management Specialist

Attachment A: Riparian Owners and Agency Agreement



AUTHORIZATION FOR FILLING APPLICATION ("Agency Agreement")

Background

- 1. This Agency Agreement relates to that certain Easement Agreement made and effective as of May 30, 2017, recorded with the Register of Deeds for Milwaukee County on June 5, 2017 ("Easement Agreement") under which Bernard and Geraldine Klein (hereafter, "Property Owner") granted an easement to Miller Compressing Company ("Miller Compressing") to allow Miller to conduct EPA Required Remediation (as defined in the Easement Agreement) associated with the Burnham Canal.
- The Easement Agreement allows, among other things, Miller Compressing to place fill in those portions of Property Owner's property located within the Burnham Canal.
- 3. Wis. Stat. § 30.12 only allows the property owner (not the easement holder) to apply for a permit from the State of Wisconsin authorizing filling activity in a navigable waterway (the "Chapter 30 Permit").
- 4. In order to implement the EPA Required Remediation, this Agency Agreement is intended to serve as a grant of limited authority to Miller Compressing to file the Chapter 30 Permit application on behalf of Property Owner and to designate Miller Compressing as responsible for compliance with the Chapter 30 Permit terms and conditions.

Limited Agency Agreement

- 5. Property Owner authorizes Miller Compressing to act as the agent of Property Owner for the limited purpose of filing a Chapter 30 Permit application and receiving a Chapter 30 Permit for the placement of fill in the Burnham Canal.
- 6. Miller Compressing is responsible for complying with the terms and conditions of the Chapter 30 Permit and for filing any and all reports, documents or data required by the Chapter 30 Permit. Property Owner will cooperate with Miller Compressing to fulfill requirements of the Chapter 30 Permit, if any, that reasonably require input from or action by Property Owner. Such cooperation shall be at no cost to Property Owner.
- 7. In the event Property Owner sells or transfers ownership of all or part of the property in the Burnham Canal after the effective date of this Agency Agreement, Property Owner will notify the new owner of the existence of this Agency Agreement.
- 8. Property Owner authorizes Miller Compressing to list this Agency Agreement in the Wisconsin Department of Natural Resources ("WDNR") Registry maintained under Wis. Stat. § 292.12.
- 9. Miller Compressing agrees that its activities in connection with the Chapter 30 Permit are included within the EPA Required Remediation for purposes of the Easement Agreement and that the release, indemnity and limitation in Section 13(ii) of the Easement Agreement apply to any breach or failure to comply by Miller Compressing with the

terms and conditions of the Chapter 30 Permit. This indemnity shall extend to any subsequent owner of the property that agrees to and adopts this Agency Agreement and promptly notifies Miller Compressing in writing that it has done so.

- 10. Property Owner shall promptly notify Miller Compressing in writing of any claims subject to the indemnity and will cooperate with Miller Compressing in defending or resolving such claims. Miller Compressing may settle or compromise any such claims without prior approval of the Property Owner, provided the terms and conditions of the settlement do not impose a material restriction on the use of Property Owner's property.
- 11. This Agency Agreement, including the indemnity in Section 9, will terminate upon the date ("Closure Date") that WDNR grants closure of the Burnham Canal remediation site under Wis. Admin. Code ch. NR 726, except that any indemnifiable claim for which Miller Compressing has received written notice from Property Owner and is pending as of the Closure Date shall survive.
- 12. Notices required under this Agency Agreement shall be sent to the following:

Miller Compressing Company Attention: John Spigel 1640 West Bruce Street Milwaukee, WI 53204

Bernard and Geraldine Klein c/o: Randy Klein P.O. Box 241777 Milwaukee, WI 53224

With a copy to:

Thompson Coburn LLP Attention: Halpin J. Burke One US Bank Plaza St. Louis, MO 63101

- 13. Any amendments to this Agency Agreement shall be in writing signed by both parties.
 - 14. The laws of Wisconsin shall apply to this Agency Agreement.

MILLER COMPRESSING COMPANY	BERNARD AND GERALDINE KLEIN		
Ву	By Fan!		
Its V, P	Dated /2/15/17		
Dated / - 8 - / 8			

AUTHORIZATION FOR FILLING APPLICATION ("Agency Agreement")

Background

- 1. This Agency Agreement relates to that certain Easement Agreement made and effective as of May 30, 2017, recorded with the Register of Deeds for Milwaukee County on June 5, 2017 ("Easement Agreement") under which AKSS, LLC (hereafter, "Property Owner") granted an easement to Miller Compressing Company ("Miller Compressing") to allow Miller to conduct EPA Required Remediation (as defined in the Easement Agreement) associated with the Burnham Canal.
- 2. The Easement Agreement allows, among other things, Miller Compressing to place fill in those portions of Property Owner's property located within the Burnham Canal.
- 3. Wis. Stat. § 30.12 only allows the property owner (not the easement holder) to apply for a permit from the State of Wisconsin authorizing filling activity in a navigable waterway (the "Chapter 30 Permit").
- 4. In order to implement the EPA Required Remediation, this Agency Agreement is intended to serve as a grant of limited authority to Miller Compressing to file the Chapter 30 Permit application on behalf of Property Owner and to designate Miller Compressing as responsible for compliance with the Chapter 30 Permit terms and conditions.

Limited Agency Agreement

- Property Owner authorizes Miller Compressing to act as the agent of Property Owner for the limited purpose of filing a Chapter 30 Permit application and receiving a Chapter 30 Permit for the placement of fill in the Burnham Canal.
- 6. Miller Compressing is responsible for complying with the terms and conditions of the Chapter 30 Permit and for filing any and all reports, documents or data required by the Chapter 30 Permit. Property Owner will cooperate with Miller Compressing to fulfill requirements of the Chapter 30 Permit, if any, that reasonably require input from or action by Property Owner. Such cooperation shall be at no cost to Property Owner.
- 7. In the event Property Owner sells or transfers ownership of all or part of the property in the Burnham Canal after the effective date of this Agency Agreement, Property Owner will notify the new owner of the existence of this Agency Agreement.
- 8. Property Owner authorizes Miller Compressing to list this Agency Agreement in the Wisconsin Department of Natural Resources ("WDNR") Registry maintained under Wis. Stat. § 292.12.
- 9. Miller Compressing agrees that its activities in connection with the Chapter 30 Permit are included within the EPA Required Remediation for purposes of the Easement Agreement and that the release, indemnity and limitation in Section 13(ii) of the Easement Agreement apply to any breach or failure to comply by Miller Compressing with the

terms and conditions of the Chapter 30 Permit. This indemnity shall extend to any subsequent owner of the property that agrees to and adopts this Agency Agreement and promptly notifies Miller Compressing in writing that it has done so.

- Property Owner shall promptly notify Miller Compressing in writing of any claims subject to the indemnity and will cooperate with Miller Compressing in defending or resolving such claims. Miller Compressing may settle or compromise any such claims without prior approval of the Property Owner, provided the terms and conditions of the settlement do not impose a material restriction on the use of Property Owner's property.
- This Agency Agreement, including the indemnity in Section 9, will 11. terminate upon the date ("Closure Date") that WDNR grants closure of the Burnham Canal remediation site under Wis. Admin. Code ch. NR 726, except that any indemnifiable claim for which Miller Compressing has received written notice from Property Owner and is pending as of the Closure Date shall survive.
- Notices required under this Agency Agreement shall be sent to the 12. following:

Miller Compressing Company Attention: John Spigel 1640 West Bruce Street Milwaukee, WI 53204

1102 West Bruce Street Milwaukee, WI 53204

Attention: Steven Wyderka

With a copy to:

With a copy to:

AKSS, LLC

Thompson Coburn LLP Attention: Halpin J. Burke One US Bank Plaza St. Louis, MO 63101

AKSS, LLC Attention: Andy Wyderka 1102 West Bruce Street Milwaukee, WI 53204

Any amendments to this Agency Agreement shall be in writing signed by 13. both parties.

> The laws of Wisconsin shall apply to this Agency Agreement. 14.

MILLER COMPRESSING COMPANY

AKSS, LLC

By

By

Dated

Dated 1-7-2018

AUTHORIZATION FOR FILLING APPLICATION ("Agency Agreement")

Background

- 1. This Agency Agreement relates to that certain Easement Agreement made and effective as of May 30, 2017, recorded with the Register of Deeds for Milwaukee County on June 5, 2017 ("Easement Agreement") under which Graymont Western Lime Inc. (hereafter, "Property Owner") granted an easement to Miller Compressing Company ("Miller Compressing") to allow Miller to conduct EPA Required Remediation (as defined in the Easement Agreement) associated with the Burnham Canal.
- 2. The Easement Agreement allows, among other things, Miller Compressing to place an Aggregate Cap (as defined in the Easement Agreement) in those portions of Property Owner's property located within the Burnham Canal. The Aggregate Cap is fill for the purposes of Wis. Stat. § 30.12.
- 3. Wis. Stat. § 30.12 only allows the property owner (not the casement holder) to apply for a permit from the State of Wisconsin authorizing filling activity in a navigable waterway (the "Chapter 30 Permit").
- 4. In order to implement the EPA Required Remediation, this Agency Agreement is intended to serve as a grant of limited authority to Miller Compressing to file the Chapter 30 Permit application on behalf of Property Owner and to designate Miller Compressing as responsible for compliance with the Chapter 30 Permit terms and conditions.

Limited Agency Agreement

- 5. Property Owner authorizes Miller Compressing to act as the agent of Property Owner for the limited purpose of filing a Chapter 30 Permit application and receiving a Chapter 30 Permit for the placement of fill in the Burnham Canal.
- 6. Miller Compressing is responsible for complying with the terms and conditions of the Chapter 30 Permit and for filing any and all reports, documents or data required by the Chapter 30 Permit. Property Owner will cooperate with Miller Compressing to fulfill requirements of the Chapter 30 Permit, if any, that reasonably require input from or action by Property Owner. Such cooperation shall be at no cost to Property Owner.
- 7. In the event Property Owner sells or transfers ownership of all or part of the property in the Burnham Canal after the effective date of this Agency Agreement, Property Owner will notify the new owner of the existence of this Agency Agreement.
- 8. Property Owner authorizes Miller Compressing to list this Agency Agreement in the Wisconsin Department of Natural Resources ("WDNR") Registry maintained under Wis. Stat. § 292.12.
- Miller Compressing agrees that its activities in connection with the Chapter
 Permit are included within the EPA Required Remediation for purposes of the Easement

Agreement and that the release, indemnity and limitation in Section 13(ii) of the Easement Agreement apply to any breach or failure to comply by Miller Compressing with the terms and conditions of the Chapter 30 Permit. This indemnity shall extend to any subsequent owner of the property that agrees to and adopts this Agency Agreement and promptly notifies Miller Compressing in writing that it has done so.

- 10. Property Owner shall promptly notify Miller Compressing in writing of any claims subject to the indemnity and will cooperate with Miller Compressing in defending or resolving such claims.
- 11. This Agency Agreement, including the indemnity in Section 9, will terminate upon the date ("Closure Date") that WDNR grants closure of the Burnham Canal remediation site under Wis. Admin. Code ch. NR 726, except that any indemnifiable claim for which Miller Compressing has received written notice from Property Owner and is pending as of the Closure Date shall survive.
- 12. Notices required under this Agency Agreement shall be sent to the following:

Miller Compressing Company Attention: John Spigel 1640 West Bruce Street Milwaukee, WI 53204

With a copy to:

Thompson Coburn LLP Attention: Halpin J. Burke One US Bank Plaza St. Louis, MO 63101 Graymont Western Lime Inc. Attention: John Maitland 200 – 10991 Shellbridge Way Richmond, BC V6X 3C6 Canada

With a copy to:

Graymont Western Lime Inc. Attention: Vice President, General Counsel and Corporate Secretary 200 – 10991 Shellbridge Way Richmond, BC V6X 3C6 Canada

13. Any amendments to this Agency Agreement shall be in writing signed by both parties.

14. The laws of Wisconsin shall apply to this Agency Agreement.

MILLER COMPRESSING COMPANY	GRAYMONT WESTERN LIME INC.
By Its U.12	Its Colia Johnson, Vice President General Counsel & Corporate Secretary
Dated	Dated January 2, 2018
	By Grannus Its VPHR r Corporal Sewes.
	Dated _ Fanny 2, 2018

Dated 1 - 9 - 14

Dated 1/04/2018

AUTHORIZATION FOR FILLING APPLICATION ("Agency Agreement")

Background

- 1. This Agency Agreement relates to that certain Easement Agreement made and effective as of May 30, 2017, recorded with the Register of Deeds for Milwaukee County on June 5, 2017 ("Easement Agreement") under which Mid-City Foundry Co. (hereafter, "Property Owner") granted an easement to Miller Compressing Company ("Miller Compressing") to allow Miller to conduct EPA Required Remediation (as defined in the Easement Agreement) associated with the Burnham Canal.
- 2. The Easement Agreement allows, among other things, Miller Compressing to place fill in those portions of Property Owner's property located within the Burnham Canal.
- 3. Wis. Stat. § 30.12 only allows the property owner (not the casement holder) to apply for a permit from the State of Wisconsin authorizing filling activity in a navigable waterway (the "Chapter 30 Permit").
- 4. In order to implement the EPA Required Remediation, this Agency Agreement is intended to serve as a grant of limited authority to Miller Compressing to file the Chapter 30 Permit application on behalf of Property Owner and to designate Miller Compressing as responsible for compliance with the Chapter 30 Permit terms and conditions.

Limited Agency Agreement

- 5. Property Owner authorizes Miller Compressing to act as the agent of Property Owner for the limited purpose of filing a Chapter 30 Permit application and receiving a Chapter 30 Permit for the placement of fill in the Burnham Canal.
- 6. Miller Compressing is responsible for complying with the terms and conditions of the Chapter 30 Permit and for filing any and all reports, documents or data required by the Chapter 30 Permit. Property Owner will cooperate with Miller Compressing to fulfill requirements of the Chapter 30 Permit, if any, that reasonably require input from or action by Property Owner. Such cooperation shall be at no cost to Property Owner.
- 7. In the event Property Owner sells or transfers ownership of all or part of the property in the Burnham Canal after the effective date of this Agency Agreement, Property Owner will notify the new owner of the existence of this Agency Agreement.
- 8. Property Owner authorizes Miller Compressing to list this Agency Agreement in the Wisconsin Department of Natural Resources ("WDNR") Registry maintained under Wis. Stat. § 292.12.
- 9. Miller Compressing agrees that its activities in connection with the Chapter 30 Permit are included within the EPA Required Remediation for purposes of the Easement Agreement and that the release, indemnity and limitation in Section 13(ii) of the Easement Agreement apply to any breach or failure to comply by Miller Compressing with the

terms and conditions of the Chapter 30 Permit. This indemnity shall extend to any subsequent owner of the property that agrees to and adopts this Agency Agreement and promptly notifies Miller Compressing in writing that it has done so.

- any claims subject to the indemnity and will cooperate with Miller Compressing in defending or resolving such claims. Such cooperation shall be at no cost to Property Owner. Miller Compressing may settle or compromise any such claims without prior approval of the Property Owner, provided the terms and conditions of the settlement do not impose a material restriction on the use of Property Owner's property. Prior to Miller Compressing's settlement or compromise of any claim subject to the indemnity. Miller Compressing shall provide notice of and written documentation of the proposed settlement or compromise to Property Owner, for Property Owner's review and comment. Property Owner agrees to conduct such review promptly.
- 11. This Agency Agreement, including the indemnity in Section 9, will terminate upon the date ("Closure Date") that WDNR grants closure of the Burnham Canal remediation site under Wis. Admin. Code ch. NR 726, except that any indemnifiable claim for which Miller Compressing has received written notice from Property Owner and is pending as of the Closure Date shall survive.
- 12. Notices required under this Agency Agreement shall be sent to the following:

Miller Compressing Company Attention: John Spigel 1640 West Bruce Street Milwaukee, WI 53204

Mid-City Foundry Co. Attention: Richard J. Wieland 1521 West Bruce Street Milwaukee, WI 53204

With a copy to:

With a copy to:

Thompson Coburn LLP
Attention: Halpin J. Burke
One US Bank Plaza
St. Louis, MO 63101

Mid-City Foundry Co. Attention: Darin Costello 1521 West Bruce Street Milwaukee, WI 53204

- Any amendments to this Agency Agreement shall be in writing signed by both parties.
 - 14. The laws of Wisconsin shall apply to this Agency Agreement.

MILLER COMPRESSING COMPANY

MID-CITY FOUNDRY CO.

By Its U.P.

Its Chief Operating Office

AUTHORIZATION FOR FILLING APPLICATION ("Agency Agreement")

Background

- 1. This Agency Agreement relates to that certain Easement Agreement made and effective as of May 30, 2017, recorded with the Register of Deeds for Milwaukee County on June 5, 2017 ("Easement Agreement") under which Bruce Street Properties, L.L.C. (hereafter, "Property Owner") granted an easement to Miller Compressing Company ("Miller Compressing") to allow Miller to conduct EPA Required Remediation (as defined in the Easement Agreement) associated with the Burnham Canal.
- The Easement Agreement allows, among other things, Miller Compressing to place fill in those portions of Property Owner's property located within the Burnham Canal.
- 3. Wis. Stat. § 30.12 only allows the property owner (not the easement holder) to apply for a permit from the State of Wisconsin authorizing filling activity in a navigable waterway (the "Chapter 30 Permit").
- 4. In order to implement the EPA Required Remediation, this Agency Agreement is intended to serve as a grant of limited authority to Miller Compressing to file the Chapter 30 Permit application on behalf of Property Owner and to designate Miller Compressing as responsible for compliance with the Chapter 30 Permit terms and conditions.

Limited Agency Agreement

- 5. Property Owner authorizes Miller Compressing to act as the agent of Property Owner for the limited purpose of filing a Chapter 30 Permit application and receiving a Chapter 30 Permit for the placement of fill in the Burnham Canal.
- 6. Miller Compressing is responsible for complying with the terms and conditions of the Chapter 30 Permit and for filing any and all reports, documents or data required by the Chapter 30 Permit. Property Owner will cooperate with Miller Compressing to fulfill requirements of the Chapter 30 Permit, if any, that reasonably require input from or action by Property Owner. Such cooperation shall be at no cost to Property Owner.
- 7. In the event Property Owner sells or transfers ownership of all or part of the property in the Burnham Canal after the effective date of this Agency Agreement, Property Owner will notify the new owner of the existence of this Agency Agreement.
- 8. Property Owner authorizes Miller Compressing to list this Agency Agreement in the Wisconsin Department of Natural Resources ("WDNR") Registry maintained under Wis. Stat. § 292.12.
- 9. Miller Compressing agrees that its activities in connection with the Chapter 30 Permit are included within the EPA Required Remediation for purposes of the Easement Agreement and that the release, indemnity and limitation in Section 13(ii) of the Easement Agreement apply to any breach or failure to comply by Miller Compressing with the



terms and conditions of the Chapter 30 Permit. This indemnity shall extend to any subsequent owner of the property that agrees to and adopts this Agency Agreement and promptly notifies Miller Compressing in writing that it has done so.

- any claims subject to the indemnity and will cooperate with Miller Compressing in defending or resolving such claims. Miller Compressing may settle or compromise any such claims without prior approval of the Property Owner, provided the terms and conditions of the settlement do not impose a material restriction on the use of Property Owner's property.
- 11. This Agency Agreement, including the indemnity in Section 9, will terminate upon the date ("Closure Date") that WDNR grants closure of the Burnham Canal remediation site under Wis. Admin. Code ch. NR 726, except that any indemnifiable claim for which Miller Compressing has received written notice from Property Owner and is pending as of the Closure Date shall survive.
- 12. Notices required under this Agency Agreement shall be sent to the following:

Miller Compressing Company Attention: John Spigel 1640 West Bruce Street Milwaukee, WI 53204 Bruce Street Properties, L.L.C. Attention: James Capen 1228 West Bruce Street Milwaukee, WI 53204

With a copy to:

Thompson Coburn LLP Attention: Halpin J. Burke One US Bank Plaza St. Louis, MO 63101

- 13. Any amendments to this Agency Agreement shall be in writing signed by both parties.
 - 14. The laws of Wisconsin shall apply to this Agency Agreement.

MILLER COMPRESSING COMPANY	BRUCE STREET PROPERTIES, L.L.C.
By Its D.P. OPC	By President
Dated	Dated 12/20/17

Report generated 2/14/2013 1:16:23 PM



Parcel location within Milwaukee County

1207 1201 1135 ENMISER 320 219 MARKET BARRIES 920 500 520 99 S 11TH City of Milwookee 1304 1400 1230 W BRUCE ST 155 1111 1237 1321 1521 335 1318 1236 1110 1400 1560 1512 ERCE'S' 1333 1411 1241 728 1575 1412 1306

Selected parcel highlighted

Parcel Information

TAXKEY: 4269988110

Record Date:

11/17/2012

Owner(s): MILLER COMPRESSING COMPANY

Address: 520 S MUSKEGO AVE

Municipality: Milwaukee

Acres: 12.46

Assessed Value: \$1,055,700

Parcel Description: MANUFACTURING

Zoning Description:

Legal Description: LANDS IN NE 1/4 SEC 31-7-22 COM N LI W BRUCE ST & E LI S MUSKEGO AV-TH

E 50'-TH NELY 140'-TH E 60'-TH SWLY 140'-TH E 402.48'-TH N 340' TO C/L BURNHAM'S CANAL-TH E ALG SD C/L TO E LI SD 1/4 SEC-TH N TO S LI RR

ROW-TH W ALG SD S LI 997.9' TO E LI S MUSKEGO



Parcel photo

Report generated 2/14/2013 1:17:06 PM



Parcel location within Milwaukee County

Parcel Information

TAXKEY: 4269985000

Record Date: 11/17/2012

Owner(s): MID-CITY FOUNDRY CO

Address: 1400 W BRUCE ST

Municipality: Milwaukee

Acres: 2.71

Assessed Value: \$310,300


Parcel Description: MANUFACTURING

Zoning Description:

Legal Description: LANDS IN NE 1/4 SEC 31-7-22 LAND BETW C L BURNHAM'S CANAL & EXTD

W-SECTION LINE-W BRUCE ST & S MUSKEGO AVE W 340.60' OF E 659.60' &

SUBJ TO RR EASEM'T BID #26



Selected parcel highlighted



Parcel photo

TAXKEY:

4269986000

Report generated 2/14/2013 1:17:46 PM



1400 1304 1230 W BRUCE ST

Parcel Information

TAXKEY: 4269986000

Record Date:

04/18/2012

Owner(s): WESTERN LIME CORPORATION

Address: 1304 W BRUCE ST

Municipality: Milwaukee

Acres: 2.36

Assessed Value: \$738,000

Parcel Description: COMMERCIAL

Zoning Description:

Legal Description: LANDS IN NE 1/4 SEC 31-7-22 LAND BETW C L BURNHAM'S CANAL & EXTD

W-SECTION LINE-W BRUCE ST & S MUSKEGO AVE E 319' SUBJ TO RR EASEM'T

Selected parcel highlighted

BID #26



Parcel photo

TAXKEY:

4270427000

Report generated 2/14/2013 1:18:27 PM



Parcel location within Milwaukee County



Selected parcel highlighted

Parcel Information

TAXKEY: 4270427000

Record Date:

04/18/2012

Owner(s): BRUCE STREET PROPERTIES LLC

Address: 1230 W BRUCE ST

Municipality: Milwaukee

Acres: 2.07

Assessed Value: \$604,000

Parcel Description: COMMERCIAL

Zoning Description:

Legal Description: SUBD & PART'N OF NW 1/4 SEC 32-7-22 PART OF LOT 5 BETW BURNHAM'S

CANAL-S 11TH ST-W BRUCE ST-S 13TH ST BEING VAC BLKS 162-163 & 164 IN PETER MC MARTIN'S SUBD-ALL EXC E 366.48' & SUBJ TO RR EASEM'T BID #26



This map is a user generated static output from an Internet mapping site and is for reference only. Data layers that appear on this map may or may not be accurate, current, or otherwise reliable.

TAXKEY:

4270426000

Report generated 2/14/2013 1:19:03 PM







INDIANOMANIAN INVITED

Selected parcel highlighted

Parcel Information

TAXKEY: 4270426000

Record Date:

04/18/2012

Owner(s): BERNARD KLEIN

GERALDINE KLEIN

C/O KLEIN PROPERTIES

Address: 1134 W BRUCE ST

Municipality: Milwaukee

Acres: 0.81

Assessed Value: \$206,200

Parcel Description: COMMERCIAL

Zoning Description:

Legal Description: SUBD & PART'N OF NW 1/4 SEC 32-7-22 PART OF LOT 5 BETW BURNHAM'S

CANAL S 11TH ST W BRUCE ST S 13TH ST BEING VAC BLKS 162 163&164 PETER MC MARTIN'S SUBD W 128.98' OF E 366.48' SUBJ TO RR EASEM'T BID #26



This map is a user generated static output from an Internet mapping site and is for reference only. Data layers that appear on this map may or may not be accurate, current, or otherwise reliable.

TAXKEY:

4270425000

Report generated 2/14/2013 1:19:36 PM



Parcel location within Milwaukee County

#134 #102 #102 #55 W BRUCE ST

NAMES AND ADDRESS OF THE PARTY OF THE PARTY

Selected parcel highlighted

Parcel Information

TAXKEY: 4270425000

Record Date: 04/18/2012

Owner(s): AKSS, LLC

Address: 1102 W BRUCE ST

Municipality: Milwaukee

Acres: 1.50

Assessed Value: \$611,000

Parcel Description: COMMERCIAL

Zoning Description:

Legal Description: SUBD & PART'N OF NW 1/4 SEC 32-7-22 PART OF LOT 5 BETW BURNHAM'S

CANAL S 11TH ST W BRUCE ST S 13TH ST BEING VAC BLKS 162 163&164 PETER

MC MARTIN'S SUBD E 237.50' SUBJ TO RR EASEM'T BID #26



This map is a user generated static output from an Internet mapping site and is for reference only. Data layers that appear on this map may or may not be accurate, current, or otherwise reliable.

APPENDIX B CAP MAINTENANCE AND HARD SURFACING PLAN



State of Wisconsin \ DEPARTMENT OF NATURAL RESOURCES

Jim Doyle, Governor Matthew J. Frank, Secretary Gloria L. McCutcheon, Regional Director Southeast Region Headquarters 2300 N. Dr. Martin Luther King, Jr. Drive Milwaukee, Wisconsin 53212-3128 FAX 414-263-8606 Telephone 414-263-8500 TTY Access via relay - 711

September 1, 2009

In Reply, Refer to: FID# 241213720 BRRTS# 02-41-246029 BRR/ERP

Mr. Joe Kovacich Vice President-Administration Miller Compressing Post Office Box 369 Milwaukee, WI 53201

Re:

Remedial Action / Hard Surfacing Plan Approval for Miller Compressing Site – Bruce Street Facility, 1640 W Bruce Street, Milwaukee, WI

Dear Mr. Kovacich:

As requested by Miller Compressing, the Wisconsin Department of Natural Resources (Department) has reviewed the Hard Surfacing Plan you submitted, dated June 15, 2009. We also received a request from your attorney, Mark Thimke at Foley and Lardner LLP, dated April 9, 2009. The require review fee was received.

You have requested Department approval of a plan to conduct the capping work in a logical, stepwise fashion consistent with Miller Compressing's business plans and activities. Further, the capping work is intended to address soil contamination impacts associated with scrap operations. The Plan contains a set of capping alternatives for areas that Miller Compressing elects to bring into the hard surfacing program at the Bruce Street facility. A copy of the Cap Maintenance / Hard Surfacing Plan (Plan) including a map (Exhibit B) of the areas that are subject to this letter is attached to this letter.

Background

In 1993, an inspector visiting the Miller Compressing property observed that a customer released liquids onto the ground in the area known as the "West Yard." Miller Compressing investigated and remediated the area in which the release occurred. Following that work, a meeting was held with the Department on January 10, 1996, to discuss the entire West Yard. At the meeting, Miller Compressing proposed to address other portions of the West Yard by hard surfacing/capping the yard as operations would allow. Plans for the hard surfacing/capping work were submitted to the Department on July 1, 1997. As opportunities arose, Miller Compressing undertook work consistent with the 1997 plans. On July 13, 2007, the Department issued a "Plan Approval" letter for hard surfacing of the "West Yard". On December 16, 2008, the Department received documentation that hard surfacing of the "West Yard" had been completed.

Department Concurrence

Over the last several years, the Department has worked closely with Wisconsin metal recyclers to develop a cooperative program for addressing soil contamination associated with historic operations at these sites. The Department acknowledges the importance of recycling operations



in the process of recycling and reusing valuable resources that would otherwise be landfilled. At the same time, the industry recognizes the need to take reasonable actions consistent with the nature of metal recycling to protect the environment. The West Yard is a continuing example of this cooperative effort.

Miller Compressing now plans to install hard surfacing on other portions of the site as the opportunity to complete the hard surfacing/capping work arises in those areas. The hard surface cap will be constructed as follows:

- Currently unpaved operating areas would meet a specification of 5 inches of hard surfacing (concrete or asphalt) in addition to a minimum of 4 to 7 inches of stone base. This specification is similar to that approved by the Department in July 2007 for the "West Yard."
- 2. Existing hard surfaced areas will be improved, if necessary, so as to have a 9 to 12 inch cap. This cap will be a combination of existing hard surfacing and crushed stone base. Existing hard surfaced areas will be improved, if necessary, so as to have a minimum of 5 inches of hard surfacing, asphalt or concrete.
- 3. Landscape areas. There are several landscape areas at the Bruce Street facility. Most of these areas are located along the entrance to the Bruce Street/Greenwood Scale and near Mitchell Park. These areas were not used for scrap operations and will continue to be maintained with mulch, plantings and vegetation.

The Department concurs with the approach of hard surfacing/capping the areas shown on Exhibit B of the Plan. Hard surfacing/capping provides a barrier to direct contact with contaminants that may be found in the soil.

GIS Registry

This site will be listed on the Remediation and Redevelopment Program's GIS Registry. The specific reasons are summarized below:

- Residual soil contamination exists that must be properly managed should it be excavated or removed
- Before the land use may be changed from a metal recycling facility, additional environmental work **may be required to** be completed
- Pavement, an engineered cover or a soil barrier must be maintained over contaminated soil and the state must approve any changes to this barrier

This letter and information that was submitted with your Remedial Action / Hard Surfacing Plan will be included on the GIS Registry. To review the sites on the GIS Registry web page, visit the RR Sites Map page at http://dnr.wi.gov/org/aw/rr/gis/index.htm. If the property is listed on the GIS Registry because of remaining contamination and you intend to construct or reconstruct a well, you will need prior Department approval in accordance with s. NR 812.09(4)(w), Wis. Adm. Code. To obtain approval, Form 3300-254 needs to be completed and submitted to the DNR Drinking and Groundwater program's regional water supply specialist. This form can be obtained on-line http://dnr.wi.gov/org/water/dwg/3300254.pdf or at the web address listed above for the GIS Registry.

Please be aware that pursuant to s. 292.12 Wisconsin Statutes, compliance with the requirements of this letter is a responsibility to which you and any subsequent property owners must adhere.

You must pass on the information about these continuing obligations to the next property owner or owners. If these requirements are not followed or if additional information regarding site conditions indicates that contamination on or from the site poses a threat to public health, safety, welfare, or the environment, the Department may take enforcement action under s. 292.11 Wisconsin Statutes to ensure compliance with the specified requirements, limitations or other conditions related to the property or this case may be reopened pursuant to s. NR 726.09, Wis. Adm. Code. The Department intends to conduct inspections in the future to ensure that the conditions included in this letter including compliance with referenced maintenance plans are met.

Cover or Barrier

Pursuant to s. 292.12(2)(a), Wis. Stats., the pavement or other impervious cap that currently exists in the location shown on the attached map shall be maintained in compliance with the attached maintenance plan in order to minimize the infiltration of water and prevent groundwater contamination that would violate the groundwater quality standards in ch. NR 140, Wis. Adm. Code, and to prevent direct contact with residual soil contamination that might otherwise pose a threat to human health. If soil in the specific locations described above is excavated in the future, the property owner at the time of excavation must sample and analyze the excavated soil to determine if residual contamination remains. If sampling confirms that contamination is present the property owner at the time of excavation will need to determine whether the material is considered solid or hazardous waste and ensure that any storage, treatment or disposal is in compliance with applicable statutes and rules. In addition, all current and future owners and occupants of the property need to be aware that excavation of the contaminated soil may pose an inhalation or other direct contact hazard and as a result special precautions may need to be taken during excavation activities to prevent a health threat to humans.

The attached maintenance plan and inspection log are to be kept up-to-date and on-site. Please submit the inspection log to the Department upon request.

Conditions

The Department's concurrence with the hard surfacing/capping program for the West Yard is specifically conditioned on the following:

- 1. The site will continue to be utilized as part of a metal recycling facility:
- 2. Capping of areas of the Bruce Street facility will occur when operations allow for the work to proceed. Some operations are not readily amenable to capping due to the existing placement of equipment. As opportunities allow for capping to occur (for example, relocation of operations, change in activities or an ownership change), Miller Compressing will move ahead with the work.
- 3. The cap will be constructed and documented according to the Plan.
- 4. It is anticipated that the cap design may vary depending upon the nature of the operations in the area being addressed. The cap should be designed to withstand the anticipated use(s) of the area and minimize premature cap degradation.
- 5. Miller Compressing may, on a case-by-case basis, submit area-specific cap designs that vary from the approved designs or which incorporate newly available capping materials. These case-by-case designs will require Departmental pre-approval before they may be used by Miller Compressing.
- 6. Capping activities will be self-implementing. Once completed, Miller Compressing will notify the Department of the area that was capped and the cap design utilized in the area

Miller Compressing Site Hard Surfacing Plan Approval Letter August 31, 2009

- (including the type and amount of material that has been added and the pre-existing pavement conditions present prior to final capping).
- 7. For the capped areas, Miller Compressing will comply with the GIS Registry requirements noted above and will notify the next property owner of the requirements set forth in this letter.
- 8. Closure of the site will not be granted until all environmental media are addressed, but for purposes of direct contact risk, capping will be considered sufficient.
- 9. Additional investigation of soil and/or groundwater may be required before this site can be closed per NR 726.

Please note that this letter is not intended to address any issues related to investigation, remediation or any other issues related to the contamination that is the subject of the Superfund Alternatives Program which you are working on with the Environmental Protection Agency (EPA) and Margaret Brunette of the Department.

The Department appreciates efforts to restore the environment at this site. If you have any questions or concerns regarding this letter, please contact Andy Boettcher at (414) 263-8541.

Sincerely,

Samus a. Schmolf

James A Schmidt

SER Remediation & Redevelopment Team Supervisor

CC: Mark Thimke, Foley and Lardner, 777 East Wisconsin Avenue, Milwaukee, WI 53202

Attachment: 1) Cap Maintenance / Hard Surfacing Plan (Plan), dated September 2009

Cap Maintenance / Hard Surfacing Plan

Miller Compressing Company 1640 W. Bruce Street Milwaukee, Wisconsin 53201

FID # 241213720 BRRT# 02-41-246029

This document is the Cap Maintenance / Hard Surfacing Plan (herein referred to as the "Plan") for Miller Compressing's Bruce Street operation in accordance with the requirements of s NR 724.13(2), Wisconsin Administrative Code. The maintenance activities relate to the Plan established with the Wisconsin Department of Natural Resources (WDNR) to cap former/existing scrap handling/processing operations at this location.

More site-specific information about this property may be found in:

- Case file in the WDNR Southeastern regional office (FID# 241213720)
- BRRTS on the Web (http://dnr.wi.gov/org/aw/rr/brrts/index.htm)
- GIS Registry PDF file for further information on the nature and extent of contamination
- The WDNR project manager for Milwaukee County

Description of Contamination

Past scrap handling/processing operations along with past heavy industrial use resulted in elevated levels of RCRA metals, PAHs, petroleum products, PCBs and chlorinated solvents in near surface soils (2-4 feet below ground surface). The purpose of this Plan is to outline the requirements that Miller Compressing Company must follow when it requests that an area be added to the Plan and to describe the inspection and maintenance requirements for the "capped" areas of the site. Miller Compressing must document the compliance with the Plan and must maintain the Hard Surface Cap (herein referred to as the "Cap") agreed to with the WDNR.

Description of Hard Surface Cap

The extent of the Site is outlined on the attached map (Exhibit B) and the extent of the Cap is outlined on the subsequent exhibits designated starting with B (such as B-1, B-2, etc.) as areas are added into the Plan. The Cap will be 9-12 inches thick, consisting of 4-7 inches of suitable sub grade material and a minimum of 5 inches of hard surfacing which maybe asphalt or concrete. A more detailed description of the Cap is described in the WDNR letter dated September 1, 2009.

Page 2
Cap Maintenance / Hard Surfacing Plan
Miller Compressing

The proposed Cap over the soil contamination serves as a barrier to prevent direct human contact with residual soil contamination that might otherwise pose a threat to human health. This Cap will also act as a partial infiltration barrier to minimize future soil to groundwater contamination migration that would violate the groundwater standards in ch NR 140, Wisconsin Administrative Code.

Based on the current and future use of the property as a scrap processing facility, the barrier should function as intended unless disturbed.

Annual Inspection

All areas included in the Plan must be inspected annually, preferably in the spring after all snow and ice has melted and should identify deterioration, cracks or other potential problems that can cause exposure to underlying soils and evaluate damage due to settling, exposure to the weather, wear from traffic or operations, increasing age and other factors. Any area where soils have become or are likely to become exposed will be documented in an inspection log which will include recommendations for necessary repairs and the documentation of the completion of those repairs. The inspections will be performed by Miller Compressing or their designated representative. The Hard Surface Cap Inspection and Maintenance Log is attached as Exhibit A. The inspection log will be kept at Miller Compressing Company and available for submittal or inspection by the WDNR representative upon their request during normal business hours.

Maintenance Activities

If problems are noted during the annual inspections or at any other time during the year, repairs will be scheduled as soon as practical. Repairs may include patching and filling or larger resurfacing or construction activities. In the event that necessary maintenance activities expose the underlying soil, Miller Compressing Company must inform maintenance workers of the direct contact exposure hazard and provide them with appropriate personal protection equipment ("PPE"). Miller Compressing Company must notify the WDNR prior to any excavation activities. All soils being removed from the site must be treated, stored and disposed of by Miller Compressing Company in accordance with applicable local, state and federal law.

In the event the Cap overlying the contaminated soils is removed or replaced, the replacement Cap must meet the specifications stated in the WDNR letter dated September 1, 2009. Any replacement Cap will be subject to the same maintenance and inspection guidelines as stated in this Plan unless indicated otherwise by the WDNR or its successor.

The property owner, in order to maintain the integrity of the Cap, will maintain a copy of this Plan on-site and make it available to all interested parties (i.e. employees, contractors, future property owners, etc.) for viewing.

Page 3
Cap Maintenance / Hard Surfacing Plan
Miller Compressing

Prohibition of Activities and Notification of WDNR Prior to Actions Affecting the Cap

The following activities are prohibited on any portion of the property that Miller Compressing Company has selected to include in the Hard Surface Plan, unless prior notification to the WDNR has been made: 1) removal of the existing barrier; 2) replacement with another barrier; 3) excavating or grading of the land surface; 4) filling on capped or paved areas; 5) plowing for agricultural cultivation; or 6) construction or placement of a building or other structure which causes disturbance of the Cap.

Amendment or Withdrawal of Cap Maintenance Plan

This Maintenance Plan can be amended or withdrawn by the property owner and its successors with the written approval of the WDNR

Contact Information

September 2009

Site Owner and Operator: Miller Compressing Company

1640 W. Bruce Street

Milwaukee, Wisconsin 53204

414-671-5980

Signature:

Name:

Title:

WDNR:

Andrew Boettcher

WDNR SE Regional Office 2300 N. MLK Jr Drive

Milwaukee, Wisconsin 53212-3128

Exhibit A Hard Surface Cap Inspection and Maintenance Log

Inspection Date	Inspector	Condition of Cap	Recommendations	Has Recommended maintenance from previous inspection been implemented?
		and the second s		
		-		
		, , , , , , , , , , , , , , , , , , ,		

SAID BUILDING, 61,50 FEET TO A POINT, BEING THE NORTHEAST BUILDING CORNER; THENCE WESTERLY ALONG SAID BUILDING WALL, 5,40 FEET TO A POINT: THENCE NORTHWESTERLY ALONG A CURVED LINE (LYING 13 FEET SOUTHERLY OF AND PARALLEL TO THE CENTERLINE OF AN EXISTING SPUR TRACK) 295 FEET, MORE OR LESS, TO A POINT IN THE SOUTHERLY RIGHT-OF-WAY LINE OF THE CHICAGO, MILWAUKEE, ST. PAUL AND PACIFIC RAILROAD; THENCE EASTERLY ALONG SAID RIGHT-OF-WAY LINE, 186 FEET, MORE OR LESS, TO A POINT LOCATED 61.50 FEET WESTERLY OF THE WEST LINE OF S. 16TH STREET VIADUCT; THENCE SOUTH 0° 40′ 30″ WEST AND PARALLEL TO SAID WESTERLY LINE OF S. 16TH STREET, 590.86 FEET TO THE POINT OF COMMENCEMENT. PARCEL D (501-585 S. MUSKEGO AVENUE):

A PARCEL OF LAND LOCATED IN THE NORTHEAST 1/4 OF SECTION 31, TOWN 7 NORTH, RANGE 22 EAST, IN THE CITY OF MILWAUKEE, COUNTY OF MILWAUKEE, STATE OF WISCONSIN, BOUNDED AND DESCRIBED AS FOLLOWS: COMMENCING AT A POINT IN THE NORTH LINE OF W. BRUCE STREET WHERE THE SAME IS INTERSECTED BY THE WESTERLY LINE OF S. MUSKEGO AVENUE: THENCE WEST ALONG THE NORTH LINE OF W. BRUCE STREET, 43.52 FEET TO A POINT IN THE FAST LINE OF THE 16TH STREET VIADUCT. THENCE NORTH 0° 40' 30" FAST ALONG SAID FAST LINE OF SAID 16TH STREET VIADUCT, 589,80 FEET TO A POINT IN THE SOUTH LINE OF THE RIGHT-OF-WAY OF THE CHICAGO, MILWAUKEE, AND ST. PAUL RAILWAY COMPANY; THENCE SOUTH 89° 32' 30" EAST ALONG SAID SOUTH LINE OF THE RIGHT-OF-WAY OF SAID CHICAGO, MILWAUKEE, AND ST. PAUL RAILWAY COMPANY 210.66 FEET TO THE WESTERLY LINE OF S. MUSKEGO AVENUE; THENCE SOUTH 16° 29' 20" WEST ALONG SAID WESTERLY LINE 613.30 FEET TO THE PLACE OF BEGINNING. PARCEL E (520-524 S. MUSKEGO AVENUE): THAT PART OF THE EAST 1/2 OF THE NORTHEAST 1/4 OF SECTION 31, TOWN 7 NORTH, RANGE 22 EAST, IN THE CITY OF

MILWAUKEE, COUNTY OF MILWAUKEE, STATE OF WISCONSIN, WHICH IS BOUNDED BY A LINE COMMENCING AT A POINT IN THE SOUTH LINE OF THE RIGHT OF WAY OF THE CHICAGO. MILWAUKEE AND ST. PAUL RAILWAY IN THE EAST 1/2 OF THE NORTHEAST 1/4 OF SECTION 31, SAID POINT BEING 712.27 FEET WEST OF THE EAST LINE OF SAID 1/4 SECTION, RUNNING THENCE WEST ALONG THE SOUTH LINE OF THE RIGHT OF WAY OF SAID RAILROAD 320.00 FEET TO A POINT IN THE CENTER LINE OF SOUTH MUSKEGO AVENUE; THENCE SOUTH 16° WEST ALONG THE CENTER LINE OF SAID SOUTH MUSKEGO AVENUE TO A POINT WHICH WOULD BE INTERSECTED BY THE NORTH LINE OF A CERTAIN CANAL CALLED THE BURNHAM CANAL AS THE SAME IS NOW PLATTED AND RECORDED, EXTENDED WEST; THENCE EAST ALONG THE NORTH LINE OF SAID CANAL EXTENDED AS AFORESAID TO THE WESTERN TERMINUS OF SAID CANAL AS AT PRESENT CONSTRUCTED. THENCE SOUTH TO THE CENTER LINE OF SAID CANAL 65.0 FEET: THENCE EAST ALONG THE CENTER LINE OF SAID CANAL TO A POINT WHICH IS 712.27 FEET DISTANT WEST OF THE EAST LINE OF THE NORTHEAST 1/4 OF SAID SECTION 31: THENCE NORTH ON THE WEST LINE OF SAID TRACT, 250.0 FEET TO THE PLACE OF BEGINNING. ALSO THAT PART OF THE EAST 1/2 OF THE NORTHEAST 1/4 OF SECTION 31. TOWN 7 NORTH, RANGE 22 EAST, IN THE CITY OF MILWAUKEE, COUNTY OF MILWAUKEE, STATE OF WISCONSIN, BOUNDED BY A LINE COMMENCING AT A POINT IN THE

CENTER LINE OF SOUTH MUSKEGO AVENUE WHERE THE SAME IS INTERSECTED BY NORTH ESTABLISHED DOCK LINE OF SO-

CALLED BURNHAM'S CANAL, EXTENDED; RUNNING

THENCE SOUTH 15-1/2° WEST ALONG CENTER LINE OF SAID SOUTH MUSKEGO AVENUE 70.17 FEET TO A POINT WHERE CENTER LINE OF THE SO-CALLED BURNHAM'S CANAL EXTENDED WOULD INTERSECT THE CENTER OF SAID ROAD; THENCE EAST ALONG CENTER LINE OF THE SO-CALLED BURNHAM'S CANAL EXTENDED, 250 FEET MORE OR LESS TO THE WEST ESTABLISHED DOCK LINE OF SAID CANAL; THENCE NORTH 15-1/2° EAST ALONG WEST ESTABLISHED DOCK LINE 70.17 FEET TO NORTHWEST CORNER OF SAID BURNHAM'S CANAL; THENCE WEST ALONG THE NORTH ESTABLISHED THE DOCK LINE OF SAID BURNHAM'S CANAL EXTENDED 250 FEET MORE OR LESS TO THE PLACE OF BEGINNING. ALSO THAT PART OF THE EAST 1/2 OF THE NORTHEAST 1/4 OF SECTION 31, TOWN 7 NORTH, RANGE 22 EAST, IN THE CITY OF MILWAUKEE, COUNTY OF MILWAUKEE, STATE OF WISCONSIN, BOUNDED BY A LINE COMMENCING AT A POINT IN THE CENTER LINE OF THE SOUTH MUSKEGO AVENUE WHERE SAME IS INTERSECTED BY NORTH ESTABLISHED DOCK LINE OF SO-CALLED BURNHAM'S CANAL EXTENDED RUNNING THENCE SOUTH 15-1/2° WEST ALONG CENTER LINE OF SAID SOUTH MUSKEGO. AVENUE 70.17 FEET TO A POINT WHERE CENTER LINE OF THE SO-CALLED BURNHAM'S CANAL EXTENDED WOULD INTERSECT THE CENTER OF SAID ROAD: THENCE EAST ALONG CENTER LINE OF THE SO-CALLED BURNHAM'S CANAL EXTENDED. 250 FEET MORE OR LESS TO THE WEST ESTABLISHED DOCK LINE OF SAID CANAL THENCE NORTH 15-1/2° FAST ALONG WEST FSTABLISHED DOCK LINE 70.17 FEET TO THE NORTHWEST CORNER OF SAID BURNHAM'S CANAL; THENCE WEST ALONG THE NORTH ESTABLISHED THE DOCK LINE OF SAID BURNHAM'S CANAL EXTENDED 250 FEET MORE OR LESS TO THE PLACE OF

ALSO THAT PART OF THE WEST 1/2 OF THE EAST 1/2 OF THE NORTHEAST 1/4 OF SECTION 31, TOWN 7 NORTH, RANGE 22 EAST, IN THE CITY OF MILWAUKEE, COUNTY OF MILWAUKEE, STATE OF WISCONSIN, BOUNDED AND DESCRIBED AS COMMENCING AT A POINT IN THE NORTH LINE OF WEST BRUCE STREET AS IT EXISTED ON DECEMBER 18, 1969, SAID POINT BEING SOUTH 89° 49' 00" WEST 233.52 FEET FROM THE INTERSECTION OF SAID NORTH LINE OF WEST BRUCE STREET WITH THE EAST LINE OF THE WEST 1/2 OF THE EAST 1/2 OF SAID 1/4 SECTION; THENCE NORTH 0° 10' 30" EAST AND PARALLEL TO THE EAST LINE OF THE WEST 1/2 OF THE EAST 1/2 OF SAID 1/4 SECTION 288.00 FEET TO A POINT; THENCE SOUTH 88° 38' 00" EAST 57.52 FEET TO A POINT, SAID POINT RECORDED AS BEING THE INTERSECTION OF THE WEST AND SOUTH DOCK LINES OF BURNHAM'S CANAL; THENCE NORTH 0° 10' 30" EAST, 52.76 FEET TO A POINT IN THE CENTERLINE OF BURNHAM'S CANAL; THENCE SOUTH 89° 49' 00" WEST ALONG THE EXTENSION OF SAID CENTERLINE OF BURNHAM'S CANAL, SAID LINE BEING PARALLEL TO AND 340 FEET FROM THE NORTH LINE OF WEST BRUCE STREET. A DISTANCE OF 241.75 FEET TO A POINT IN THE EASTERLY STREET LINE OF SAID SOUTH MUSKEGO AVENUE: THENCE SOUTH 15° 45' 00" WEST ALONG SAID EASTERLY STREET LINE 212.75 FEET TO A POINT: THENCE NORTH 89° 49' 00" EAST AND PARALLEL TO THE NORTH LINE OF WEST BRUCE STREET 110.00 FEET TO A POINT; THENCE SOUTH 15° 45' 00" WEST AND PARALLEL TO THE EASTERLY LINE OF SOUTH MUSKEGO AVENUE 140.00 FEET TO A POINT IN THE NORTH LINE OF WEST BRUCE STREET; THENCE NORTH 89° 49' 00" EAST 168.96 FEET TO THE POINT OF COMMENCEMENT ALSO THAT PART OF THE NORTHEAST 1/4 OF SECTION 31, TOWN 7 NORTH, RANGE 22 EAST, IN THE CITY OF MILWAUKEE, COUNTY OF MILWAUKEE, STATE OF WISCONSIN, BOUNDED AND DESCRIBED AS FOLLOWS COMMENCING AT THE NORTHEAST CORNER OF SOUTH MUSKEGO AVENUE AND WEST BRUCE STREET; RUNNING THENCE EAST ALONG THE NORTH LINE OF WEST BRUCE STREET, 50 FEET TO A POINT: THENCE NORTHEASTERLY PARALLEL WITH THE EASTERLY LINE OF SOUTH MUSKEGO AVENUE, 140 FEET TO A POINT: THÉNCE WEST PARALLEL WITH THE NORTH LINE OF WEST BRUCE STREET, 50 FEET TO A POINT IN THE EASTERLY LINE OF SOUTH MUSKEGO AVENUE; THENCE

SOUTHWESTERLY ALONG THE EASTERLY LINE OF SOUTH MUSKEGO AVENUE, 140 FEET TO THE PLACE OF BEGINNING.

ALSO THAT PART OF THE WEST 1/2 OF THE EAST 1/2 OF THE NORTHEAST 1/4 OF SECTION 31, TOWN 7 NORTH, RANGE 22

EAST, IN THE CITY OF MILWAUKEE, COUNTY OF MILWAUKEE, STATE OF WISCONSIN, BOUNDED AND DESCRIBED AS COMMENCING AT A POINT IN THE NORTH LINE OF WEST BRUCE STREET, SAID POINT BEING 233.52 FEET WEST OF THE INTERSECTION OF THE NORTH LINE OF WEST BRUCE STREET WITH THE EAST LINE OF THE WEST 1/2 OF THE EAST 1/2 OF THE NORTHEAST 1/4 SECTION: THENCE NORTH AND PARALLEL TO THE SAID EAST LINE 288 FEET: THENCE SOUTH 89° 36' EAST 57.52 FEET TO A POINT: THENCE NORTH 52.76 FEET TO THE CENTER OF BURNHAM'S CANAL: THENCE EAST ON THE CENTER LINE OF SAID CANAL TO THE EAST LINE OF THE WEST 1/2 OF THE EAST 1/2 OF THE NORTHEAST 1/4 OF SECTION 31; THENCE SOUTH ON SAID EAST LINE TO THE NORTH LINE OF WEST BRUCE STREET; THENCE WEST ON SAID NORTH LINE 233.52 FEET TO THE PLACE OF BEGINNING. ALSO THAT PART OF THE EAST 1/2 OF THE NORTHEAST 1/4 OF SECTION 31, TOWN 7 NORTH, RANGE 22 EAST, BOUNDED AND DESCRIBED AS FOLLOWS: COMMENCING AT A POINT IN THE SOUTH LINE OF THE RIGHT OF WAY OF THE CHICAGO, MILWAUKEE AND ST. PAUL RAILWAY IN THE EAST 1/2 OF THE NORTHEAST 1/4 OF SECTION 31, SAID POINT BEING 255.285 FEET WEST OF THE EAST LINE OF SECTION 31, TOWN 7 NORTH, RANGE 22 EAST, RUNNING THENCE WEST ALONG THE SOUTH LINE OF THE RIGHT OF WAY OF THE CHICAGO, MILWAUKEE AND ST. PAUL RAILWAY, APPROXIMATELY 456.985 FEET TO A POINT 712.27 FEET WEST OF THE EAST LINE OF SAID SECTION 31, TOWN 7 NORTH, RANGE 22 EAST; THENCE SOUTH ON A LINE PARALLEL WITH SAID EAST LINE OF SAID SECTION, 250 FEET MORE OR LESS TO A POINT ON THE CENTER LINE OF BURNHAM'S CANAL; THENCE EAST ALONG THE CENTER OF SAID CANAL 456.985 FEET MORE OR LESS TO A POINT 255.285 FEET WEST OF THE SAID EAST LINE OF SAID SECTION: THENCE NORTH 250 FEET MORE OR LESS TO THE POINT OF BEGINNING ALSO PART OF THE NORTHEAST 1/4 OF SECTION 31, TOWN 7 NORTH, RANGE 22 EAST, IN THE CITY OF MILWAUKEE, COUNTY OF MILWAUKEE, STATE OF WISCONSIN, BOUNDED AND DESCRIBED AS FOLLOWS BEGINNING AT A POINT ON THE FAST LINE OF SAID SECTION 31 IN THE CENTER OF THE CANAL LAID OUT ON THE SOUTH SIDE OF THE CENTER LINE OF THE CHICAGO. MILWAUKEE & ST. PAUL RAILWAY. LACROSSE DIVISION. ACCORDING TO THE PLAT ADOPTED BY THE CANAL COMMISSIONERS AND RECEIVED FOR RECORD SEPTEMBER 23, 1869, AND RECORDED IN THE REGISTER'S OFFICE; RUNNING THENCE WEST ALONG CENTER LINE OF SAID CANAL 255.285 FEET; THENCE NORTH TO SOUTH BOUNDARY LINE OF RIGHT OF WAY OF LACROSSE DIVISION OF THE CHICAGO, MILWAUKEE & ST. PAUL RAILWAY (ACCORDING TO SAID PLAT); THENCE EAST ALONG SAID BOUNDARY LINE TO THE SAID EAST LINE OF SECTION 31 AFORESAID; THENCE SOUTH ALONG THE SAID EAST LINE TO PLACE OF BEGINNING.

ALSO A PART OF LOT 5 IN SUBDIVISION AND PARTITION OF THE NORTHWEST 1/4 OF SECTION 32, TOWN 7 NORTH, RANGE 22 EAST, IN THE CITY OF MILWAUKEE, COUNTY OF MILWAUKEE, STATE OF WISCONSIN, BOUNDED AND DESCRIBED AS COMMENCING AT A POINT ON THE WEST LINE OF THE NORTHWEST 1/4 OF SECTION 32 WHERE SAME IS INTERSECTED BY THE NORTH ESTABLISHED DOCK LINE OF MENOMONEE RIVER AND CANAL (CALLED BURNHAM CANAL); THENCE EAST ALONG SAID DOCK LINE 154.63 FEET TO A POINT; THENCE NORTH 188.21 FEET TO A POINT ON THE SOUTH LINE OF THE RIGHT OF WAY OF THE CHICAGO, MILWAUKEE & ST. PAUL RAILWAY: THENCE WEST ALONG THE SOUTH LINE OF THE RIGHT OF WAY OF SAID RAILWAY 154.63 FEET TO A POINT ON THE WEST LINE OF SAID 1/4 SECTION: THENCE SOUTH ON SAID WEST LINE 186.60 FEET TO THE POINT OF COMMENCEMENT. EXCEPT THE RIGHT OF WAY FOR SWITCH TRACK FROM SAID RAIL WAY AND ALSO THE PLANK ROAD RIGHT OF WAY ACROSS THE SAME FOR THE COMMON USE OF ALL PARTIES OWNING LAND IN SAID 1/4 SECTION ADJOINING SAID CANAL AS LAID OUT AND IN USE AT THE DATE OF TWO DEEDS RECORDED IN THE OFFICE OF THE REGISTER OF DEEDS MILWAUKEE COUNTY, WISCONSIN, IN VOLUME 677 OF DEEDS ON PAGE 277 AND VOLUME 693 OF DEEDS ON PAGE 135. ALSO A PART OF LOT 5 IN SUBDIVISION AND PARTITION OF THE NORTHWEST 1/4 OF SECTION 32, TOWN 7 NORTH, RANGE 22 EAST, IN THE CITY OF MILWAUKEE, COUNTY OF MILWAUKEE, STATE OF WISCONSIN, BOUNDED AND DESCRIBED AS COMMENCING AT A POINT IN THE NORTH ESTABLISHED DOCK LINE OF A BRANCH OF MENOMONEE RIVER AND CANAL CALLED BURNHAM CANAL, 154.63 FEET EAST OF THE WEST LINE OF SAID NORTHWEST 1/4 OF SECTION 32; RUNNING THENCE EAST ON SAID DOCK LINE 252.72 FEET TO A POINT; THENCE NORTH 190.83 FEET TO A POINT IN THE SOUTH LINE OF THE RIGHT OF WAY OF THE CHICAGO. MILWAUKEE AND ST. PAUL RAILWAY COMPANY: THENCE WESTERLY ALONG THE SOUTH LINE OF THE RIGHT OF WAY OF SAID RAILWAY COMPANY, 252.72 FEET TO A POINT; THENCE SOUTH 189.22 FEET TO THE POINT OF COMMENCEMENT, EXCEPTING THE EAST 48.79 FEET THEREOF. ALSO A PART OF LOT 5 IN SUBDIVISION AND PARTITION OF THE NORTHWEST 1/4 OF SECTION 32, TOWN 7 NORTH, RANGE 22 EAST, IN THE CITY OF MILWAUKEE, COUNTY OF MILWAUKEE, STATE OF WISCONSIN, BOUNDED AND DESCRIBED AS COMMENCING AT A POINT IN THE NORTHWEST 1/4 OF SECTION 32 AFORESAID ON THE NORTH ESTABLISHED DOCK LINE (MENOMONEE RIVER AND CANAL 358.56 FEET EAST OF THE WEST LINE OF SAID 1/4 SECTION; THENCE EAST ALONG SAID DOCK LINE 203.92 FEET TO A POINT: THENCE NORTH 192.44 FEET TO A POINT ON THE SOUTH LINE OF THE RIGHT OF WAY OF CHICAGO. MILWAUKEE & ST. PAUL RAILWAY; THENCE WESTERLY ALONG THE SOUTH LINE OF THE RIGHT OF WAY OF SAID RAILROAD 203.92 FEET TO A POINT; THENCE SOUTH 190.83 FEET MORE OR LESS TO THE POINT OF COMMENCEMENT. EXCEPTING A STRIP OF LAND 32 FEET IN WIDTH ON THE NORTH SIDE OF THE CANAL AFORESAID ADJOINING AND SOUTH OF THE RIGHT OF WAY OF THE CHICAGO, MILWAUKEE & ST. PAUL RAILWAY. SAID RESERVATION BEING MADE FOR THE JOINT AND SEVERAL USE, AT ALL TIMES OF EITHER OR ALL OF THE PARTIES AND THEIR HEIRS AND ASSIGNS NAMED IN DEED RECORDED MAY 19, 1871 IN VOLUME 120 OF DEEDS ON PAGE 468, FOR A SIDE TRACK OF RAILWAY, WAGON ROAD AND SWITCH ALSO A PART OF LOT 5 IN SUBDIVISION AND PARTITION OF THE NORTHWEST 1/4 OF SECTION 32, TOWN 7 NORTH, RANGE 22 EAST IN THE CITY OF MILWAUKEE, COUNTY OF MILWAUKEE, STATE OF WISCONSIN, BOUNDED AND DESCRIBED AS FOLLOWS: COMMENCING AT A POINT IN THE NORTHWEST 1/4 OF SECTION 32 AFORESAID ON THE NORTH ESTABLISHED DOCK LINE OF BURNHAM'S CANAL 562.48 FEET EAST OF THE WEST LINE OF SAID 1/4 SECTION, AND RUNNING THENCE EAST ALONG SAID DOCK LINE 145.11 FEET TO A POINT; THENCE NORTH 193.95 FEET TO A POINT ON THE SOUTH LINE OF THE RIGHT OF WAY OF THE CHICAGO. MILWAUKEE AND ST. PAUL RAILWAY COMPANY: THENCE WESTERLY ALONG THE SOUTH LINE OF SAID RIGHT OF WAY 145.11 FEET TO A POINT; THENCE SOUTH 192.44 FEET TO PLACE OF BEGINNING.

MONUMENT

W/ BRASS CAP CENTER SECTION 31

PARCEL F(1707 W. REYNOLDS PLACE) THAT PART OF THE NORTHEAST 1/4 OF SECTION 31, TOWN 7 NORTH, RANGE 22 EAST, IN THE CITY OF MILWAUKEE, COUNTY OF MILWAUKEE, STATE OF WISCONSIN, BOUNDED AND DESCRIBED AS FOLLOWS COMMENCING AT A POINT WHICH IS 856.75 EAST OF THE WEST LINE AND 298.91 FEET NORTH OF THE SOUTH LINE OF THE NORTHEAST 1/4 OF SAID SECTION 31, SAID POINT BEING ALSO 71.09 FEET SOUTH OF THE SOUTH LINE OF W. BRUCE STREET RUNNING THENCE SOUTHWESTERLY ON AND ALONG A LINE 46.31 FEET TO A POINT WHICH IS 816.75 FEET EAST AND 275.98 FEET NORTH OF THE SOUTHWEST CORNER OF SAID 1/4 SECTION; THENCE SOUTH ON A LINE PARALLEL TO THE WEST LINE OF SAID 1/4 SECTION 73.48 FEET TO A POINT WHICH IS 202.50 FEET NORTH OF THE SOUTH LINE OF SAID 1/4 SECTION; THENCE EAST ON A LINE WHICH IS 202.50 FEET NORTH OF AND PARALLEL TO THE SOUTH LINE OF SAID 1/4 SECTION 40 FEET TO A POINT WHICH IS 856 75 FEET EAST OF THE WEST LINE OF SAID 1/4 SECTION: THENCE NORTH ON A LINE WHICH IS 856 75 FEET FAST OF AND PARALLEL TO THE WEST LINE OF SAID 1/4 SECTION 96.41 FEET TO THE POINT OF COMMENCEMENT ALSO THE FAST 50 FEET OF THE NORTH 205 FEET OF THE SOUTH 407 50 FEET OF THE WEST 906 75 FEET OF THE NORTHEAST 1/4 OF SECTION 31, TOWN 7 NORTH, RANGE 22 EAST, IN THE CITY OF MILWAUKEE, COUNTY

EXCEPTING THEREFROM THE FOLLOWING DESCRIBED PORTION THEREOF: COMMENCING AT A POINT IN THE SOUTH LINE OF W. BRUCE STREET 856.75 FEET EAST OF THE WEST LINE OF SAID 1/4 SECTION; RUNNING THENCE SOUTH AND PARALLEL TO THE WEST LINE OF SAID 1/4 SECTION 71.09 FEET TO A POINT; THENCE NORTHEASTERLY ALONG A LINE 57.99 FEET TO A POINT WHICH IS 906.75 FEET EAST OF THE WEST LINE AND 327.58 FEE NORTH OF THE SOUTH LINE OF SAID 1/4 SECTION: THENCE NORTH AND PARALLEL TO THE WEST LINE OF SAID 1/4 SECTION 42.42 FEET TO A POINT IN THE SOUTH LINE OF W. BRUCE STREET; THENCE WEST ALONG THE SOUTH LINE OF W. BRUCE STREET 50 FEET TO THE POINT OF COMMENCEMENT. ALSO EXCEPT THAT PART LYING NORTH OF THE SOUTH LINE OF

OF MILWAUKEE, STATE OF WISCONSIN.

PARCEL G (1547 W. BRUCE STREET):

FEBRUARY 24, 2006

THAT PART OF THE NORTHEAST 1/4 OF SECTION 31, TOWN 7 NORTH, RANGE 22 EAST, IN THE CITY OF MILWAUKEE, COUNTY OF MILWAUKEE. STATE OF WISCONSIN, BOUNDED AND DESCRIBED AS FOLLOWS COMMENCING AT A POINT IN THE SOUTH LINE OF W. BRUCE STREET AND THE SOUTHWESTERI Y LINE OF THE RIGHT-OF WAY OF THE CHICAGO, MILWAUKEE & ST. PAUL R.R. COMPANY, SAID POINT BEING 944.78 FEET WEST OF THE EAST LINE OF SAID 1/4 SECTION; RUNNING THENCE WEST ALONG SAID SOUTH LINE OF W. BRUCE STREET, 119.68 FEET TO A POINT THENCE SOUTHERLY AND PARALLEL TO THE WEST LINE OF THE EAST 1/2 OF THE EAST 1/2 OF SAID 1/4 SECTION, 181.00 (MEASURED) TO A POINT IN THE NORTHERLY LINE OF ANOTHER RIGHT-OF-WAY OF THE C. M. ST. P. & P. R.R. COMPANY THENCE EASTERLY ALONG SAID RIGHT-OF-WAY LINE 204.85 FEET (MEASURED) TO A POINT WHICH IS 200.00 FEET WESTERLY OF THE EAST LINE OF THE EAST 1/2 OF THE EAST 1/2 OF SAID 1/4 SECTION; THENCE NORTHERLY AND RALLEL TO SAID EAST LINE, 52.60 FEET (MEASURED) TO A POINT IN THE SOUTHWESTERLY LINE OF THE C. M. ST. P. & F R.R. COMPANY RIGHT-OF-WAY; THENCE NORTHWESTERLY ALONG SAID CURVED RIGHT-OF-WAY LINE, 155 FEET MORE OR LESS TO THE POINT OF COMMENCEMENT.

BEARINGS ARE BASED ON THE SOUTH LINE OF THE NORTHEAST 1/4 OF SECTION 31 WHICH IS ASSUMED TO BEAR SOUTH 89°58'19" EAST

MILLER COMPRESSING

THIS SURVEY WAS PREPARED BASED ON CHICAGO TITLE INSURANCE COMPANY TITLE COMMITMENT NOS. 1210246, 1210249, 1210352 AND 1210247, ALL REVISED ON MARCH 31, 2006 AND ALL EFFECTIVE DATES OF MARCH 15, 2006, WHICH LISTS THE FOLLOWING EASEMENTS AND/OR RESTRICTIONS: TITLE COMMITMENT NO. 1210246

SURVEY NO. 162917-RMK

10. RESTRICTIONS SET FORTH ON THE CERTIFIED SURVEY MAPS DESCRIBED IN SCHEDULE A HEREOF, PROVIDING AS FOLLOWS: "NO LOT OR PARCEL AS HEREON SET FORTH SHALL AT ANY TIME SUBSEQUENT TO THE RECORDING OF THIS MAP BE IN ANY MANNER DIVIDED, DESCRIBED OR CONVEYED SO AS TO RESULT IN LOTS, PARCELS OR BUILDING SITES HAVING DIMENSIONS. AREAS, OR COURSES OTHER THAN AS HEREIN SET FORTH, UNLESS SAID DIVISIONS, DESCRIPTIONS OR CONVEYANCES ARE FIRST APPROVED BY THE COMMON COUNCIL OF THE CITY OF MILWAUKEE... THAT ALL UTILITY LINES TO PROVIDE ELECTRIC POWER AND TELEPHONE SERVICE TO ALL LOTS IN THE CERTIFIED SURVEY MAP SHALL BE INSTALLED UNDERGROUND IN EASEMENTS PROVIDED THEREFORE..

AFFECTS SITE BY LOCATION – GENERAL IN NATURE, CANNOT BE PLOTTED 11. SPUR TRACK AND INGRESS AND EGRESS EASEMENTS SET FORTH ON THE CERTIFIED SURVEY MAPS DESCRIBED IN SCHEDULE A HEREOF. (AFFECTS PARCEL A) AFFECTS SITE BY

SAID RESTRICTIONS WERE MODIFIED BY RESOLUTION ADOPTED BY THE COMMON COUNCIL ON

OCTOBER 21, 1975, A CERTIFIED COPY OF WHICH WAS RECORDED AS DOCUMENT NO. 4970290.

CITY OF MILWAUKEE SEWER EASEMENTS SET FORTH ON CERTIFIED SURVEY MAP NO. 2318

PARTNERSHIP, RECORDED AS DOCUMENT NO. 4924844. (AFFECTS PARCEL A) AFFECTS SITE BY

RECORDED AS DOCUMENT NO. 4837903. AFFECTS SITE BY LOCATION - SHOWN EASEMENTS AND AGREEMENTS RESPECTING UTILITIES EXECUTED BY AND BETWEEN KALMAN

LOCATION - GENERAL IN NATURE, CANNOT BE PLOTTED

14. EASEMENTS FOR INGRESS AND EGRESS EXECUTED BY AND BETWEEN KALMAN REALTY CORP. A WISCONSIN CORPORATION AND VALLEY INDUSTRIAL PARK, A WISCONSIN GENERAL PARTNERSHIP RECORDED AS DOCUMENT NO. 4924845 AS MODIFIED BY AGREEMENT BY AND BETWEEN KALMAN REALTY CORP. A WISCONSIN CORPORATION AND VALLEY INDUSTRIAL PARK, A WISCONSIN PARTNERSHIP, RECORDED AS DOCUMENT NO. 4983610 AND FURTHER MODIFIED BY AMENDMENT TO AGREEMENT EXECUTED BY AND BETWEEN KALMAN REALTY CORP., A WISCONSIN CORPORATION AND VALLEY INDUSTRIAL PARK, A WISCONSIN PARTNERSHIP, RECORDED AS DOCUMENT NO. 5025801. (AFFECTS PARCEL A) AFFECTS SITE BY LOCATION - SHOWN

15. UTILITY EASEMENT GRANTED TO WISCONSIN ELECTRIC POWER COMPANY RECORDED AS DOCUMENT NO. 4976689. (AFFECTS PARCEL A) AFFECTS SITE BY LOCATION - SHOWN

AGREEMENTS AND EASEMENTS RESPECTING RAILROAD TRACKS EXECUTED BY AND BETWEEN KALMAN REALTY CORP., A WISCONSIN CORPORATION AND VALLEY INDUSTRIAL PARK, A PARTNERSHIP, RECORDED AS DOCUMENT NO. 4996966. (AFFECTS PARCELS A AND B) - AFFECTS SITE BY LOCATION - CANNOT BE PLOTTED, EXHIBIT "A" NOT SUPPLIED

ALTA/ACSM LAND TITLE SURVEY

EASEMENTS, IF ANY, OF THE PUBLIC OR ANY SCHOOL DISTRICT, UTILITY, MUNICIPALITY OR PERSON, AS PROVIDED IN SECTION 80.32(4) OF THE STATUTES, FOR THE CONTINUED USE AND RIGHT OF ENTRANCE, MAINTENANCE, CONSTRUCTION AND REPAIR OF UNDERGROUND OR OVERGROUND STRUCTURES, IMPROVEMENTS OR SERVICE IN THAT PORTION OF THE SUBJECT PREMISES WHICH WERE FORMERLY A PART OF STREETS AND ALLEYS NOW VACATED. MAY AFFECT SITE BY LOCATION - VACATED STREETS AND ALLEYS SHOWN

RIGHTS AND EASEMENTS, IF ANY, IN AND TO ANY AND ALL RAILROAD SWITCHES, SIDETRACKS, SPUR TRACKS AND RIGHTS OF WAY LOCATED UPON OR APPURTENANT TO THE SUBJECT PREMISES. MAY AFFECT SITE BY LOCATION - SPUR TRACKS SHOWN

RIGHTS, IF ANY, WITH RESPECT TO THE MAINTENANCE AND USE OF SEWERS, UTILITY PIPES, CABLES OR CONDUITS WHICH MAY BE INSTALLED UNDER THE SURFACE OF THE SUBJECT PREMISES. MAY

AFFECT SITE BY LOCATION – GENERAL IN NATURE, CANNOT BE PLOTTED UTILITY EASEMENT GRANTED TO WISCONSIN ELECTRIC POWER COMPANY RECORDED AS DOCUMENT NO. 6291254. (AFFECTS PARCEL A) AFFECTS SITE BY LOCATION – SHOWN

AGREEMENTS DISCLOSED BY ASSIGNMENT EXECUTED BY INTERNATIONAL HARVESTER COMPANY TO VALLEY INDUSTRIAL PARK RECORDED AS DOCUMENT NO. 4718179. (AFFECTS PARCEL A) AFFECTS SITE BY LOCATION – LOCATION UNCERTAIN, CANNOT BE PLOTTED` UTILITY EASEMENT GRANTED TO WISCONSIN ELECTRIC POWER COMPANY RECORDED AS

DOCUMENT NO. 4980070. (AFFECTS PARCEL A) AFFECTS SITE BY LOCATION – SHOWN RESERVATION SET FORTH IN WARRANTY DEED TO KNOX BUILDING CORPORATION RECORDED AS DOCUMENT NO. 3981560. (AFFECTS PARCEL B) MAY AFFECT SITE BY LOCATION - LOCATION OF BULDING 203 AND FIRE ESCAPE UNCERTAIN

EASEMENT GRANTED TO CHICAGO, MILWAUKEE AND ST. PAUL RAILWAY CO. RECORDED AS DOCUMENT NO. 431460. (AFFECTS PARCEL B) AFFECTS SITE BY LOCATION – SHOWN

RIGHTS SET FORTH IN WARRANTY DEED RECORDED AS DOCUMENT NO. 623159. (AFFECTS PARCEL B) AFFECTS SITE BY LOCATION - SHOWN

UTILITY EASEMENT GRANTED TO WISCONSIN ELECTRIC POWER COMPANY RECORDED AS DOCUMENT NO. 5398580. (AFFECTS PARCELS B AND C) AFFECTS SITE BY LOCATION – SHOWN UTILITY EASEMENT GRANTED TO WISCONSIN ELECTRIC POWER COMPANY RECORDED AS

DOCUMENT NO. 4763844. (AFFECTS PARCELS C AND D) AFFECTS SITE BY LOCATION - SHOWN REVISED EASEMENT GRANTED TO THE MILWAUKEE METROPOLITAN SEWERAGE DISTRICT RECORDED AS DOCUMENT NO. 6321109. (AFFECTS PARCEL C) AFFECTS SITE BY LOCATION -

AGREEMENT ENTERED INTO BY AND BETWEEN GEORGE BURNHAM, GUIDO PFISTER, FREDERICK PARST, EMIL SCHANDEIN, GEORGE BURNHAM AND JOHN I, BURNHAM, RECORDED IN VOLUME 120 OF DEEDS ON PAGE 372. (AFFECTS PARCELS C AND D) AFFECTS SITE BY LOCATION - SHOWN

AGREEMENT ENTERED INTO BY AND BETWEEN GUIDO PFISTER, GEORGE BURNHAM, JONATHAN L BURNHAM, FREDERICK PABST, EMIL SCHANDEIN AND THE MILWAUKEE RAILWAY COMPANY RECORDED IN VOLUME 122 OF DEEDS ON PAGE 204. (AFFECTS PARCELS C AND D) AFFECTS SITE

CONDITIONS AND RESERVATIONS SET FORTH IN WARRANTY DEED TO THE MUSKEGO COMPANY RECORDED AS DOCUMENT NO. 2387898, AS MODIFIED BY AGREEMENT ENTERED INTO BY AND BETWEEN THE MUSKEGO COMPANY, A WISCONSIN CORPORATION AND MUSKEGO REALTY CO. A WISCONSIN CORPORATION RECORDED AS DOCUMENT NO. 3177254. (AFFECTS PARCEL E) AFFECTS SITE BY LOCATION - SHOWN

RIGHT-OF-WAY SEWER EASEMENT GRANTED TO CITY OF MILWAUKEE RECORDED AS DOCUMENT NO. 1531909. (AFFECTS PARCEL E) AFFECTS SITE BY LOCATION - SHOWN

RIGHT-OF-WAY SEWER EASEMENT GRANTED TO THE CITY OF MILWAUKEE RECORDED AS DOCUMENT NO. 1531910. (AFFECTS PARCEL E) AFFECTS SITE BY LOCATION - SHOWN

UTILITY EASEMENT GRANTED TO WISCONSIN ELECTRIC POWER COMPANY RECORDED AS DOCUMENT NO. 2957625. (AFFECTS PARCEL E) AFFECTS SITE BY LOCATION - GENERAL IN

46. EASEMENT GRANTED TO CITY OF MILWAUKEE RECORDED AS DOCUMENT NO. 3171163. (AFFECTS PARCEL E) AFFECTS SITE BY LOCATION - SHOWN UTILITY EASEMENT GRANTED TO WISCONSIN ELECTRIC POWER COMPANY RECORDED AS DOCUMENT NO. 3184732. (AFFECTS PARCEL E) AFFECTS SITE BY LOCATION - REFERENCED TO

BUILDINGS NO LONGER EXISTING, CANNOT BE PLOTTED

UTILITY EASEMENT GRANTED TO WISCONSIN ELECTRIC POWER COMPANY AND WISCONSIN ELEPHONE COMPANY RECORDED AS DOCUMENT NO. 3520101. (AFFECTS PARCEL E) AFFECTS SITE BY LOCATION – BUILDING REFERENCE UNCERTAIN, CANNOT BE PLOTTED

UTILITY EASEMENT GRANTED TO WISCONSIN ELECTRIC POWER COMPANY AND WISCONSIN

TELEPHONE COMPANY RECORDED AS DOCUMENT NO. 3852852. (AFFECTS PARCEL E) AFFECTS

EASEMENT ENTERED INTO BY AND BETWEEN MILLER BROS. REALTY CO. AND MILLER COMPRESSING COMPANY RECORDED AS DOCUMENT NO. 4168074. (AFFECTS PARCEL E) AFFECTS

UTILITY EASEMENT GRANTED TO WISCONSIN ELECTRIC POWER COMPANY AND WISCONSIN

SITE BY LOCATION - GENERAL IN NATURE, CANNOT BE PLOTTED UTILITY EASEMENT GRANTED TO WISCONSIN ELECTRIC POWER COMPANY AND WISCONSIN ELEPHONE COMPANY RECORDED AS DOCUMENT NO. 4749129. (AFFECTS PARCEL E) AFFECTS

SITE BY LOCATION - SHOWN UTILITY EASEMENT GRANTED TO WISCONSIN ELECTRIC POWER COMPANY RECORDED AS DOCUMENT NO. 4749130. (AFFECTS PARCEL E) AFFECTS SITE BY LOCATION - SHOWN

UTILITY EASEMENT GRANTED TO WISCONSIN ELECTRIC POWER COMPANY RECORDED AS DOCUMENT NO. 4749131. (AFFECTS PARCEL E) AFFECTS SITE BY LOCATION – SHOWN

RIGHT OF WAY GRANT GRANTED TO WISCONSIN TELEPHONE COMPANY RECORDED AS DOCUMENT NO. 4798298. (AFFECTS PARCEL E) AFFECTS SITE BY LOCATION - SHOWN

UTILITY EASEMENT GRANTED TO WISCONSIN TELEPHONE COMPANY RECORDED AS DOCUMENT NO. 4798299. (AFFECTS PARCEL E) AFFECTS SITE BY LOCATION - SHOWN

SIDEYARD SETBACK - NONE MAXIMUM HEIGHT - NONE TELEPHONE COMPANY RECORDED AS DOCUMENT NO. 4245753. (AFFECTS PARCEL E) AFFECTS PD ZONING

W/ BRASS CAP SE CORNER OF

THIS SITE IS A PLANNED UNIT DEVELOPMENT AND HAS SPECIFIC ZONING REGULATIONS THAT

TITLE COMMITMENT NO. 1210352

TITLE COMMITMENT NO. 1210247

SUPERSEDE REGULAR MUNICIPAL CODE ZONING REGULATIONS. BUILDING SETBACKS AND OFFSET RESTRICTIONS ARE AS APPROVED BY THE CITY OF MILWAUKEE AT THE TIME OF DEVELOPMENT

57. UTILITY EASEMENT GRANTED TO WISCONSIN ELECTRIC POWER COMPANY RECORDED AS

(AFFECTS PARCEL E) AFFECTS SITE BY LOCATION - SHOWN

PARCEL E) AFFECTS SITE BY LOCATION - SHOWN

LOCATION – GENERAL IN NATURE, CANNOT BE PLOTTED

NATURE, CANNOT BE PLOTTED

6824 RECITING AS FOLLOWS:

THEREFORE, WHERE FEASIBLE

TITLE COMMITMENT NO. 1210249

DOCUMENT NO. 4881780. (AFFECTS PARCEL E) AFFECTS SITE BY LOCATION – SHOWN

EASEMENT GRANTED TO CITY OF MILWAUKEE RECORDED AS DOCUMENT NO. 4891259, AS

MODIFIED BY AMENDMENT OF EASEMENTS AND LICENSES RECORDED AS DOCUMENT NO. 6523656.

GRANT OF EASEMENT AND AGREEMENT ENTERED INTO BY AND BETWEEN THE MUSKEGO

EASEMENT RECORDED AS DOCUMENT NO. 3237353. AFFECTS SITE BY LOCATION - GENERAL IN

PERSON, AS PROVIDED IN SECTION 80.32(4) OF THE STATUTES, FOR THE CONTINUED USE AND

RIGHT OF ENTRANCE, MAINTENANCE, CONSTRUCTION AND REPAIR OF UNDERGROUND OR

OVERGROUND STRUCTURES, IMPROVEMENTS OR SERVICE IN THAT PORTION OF THE SUBJECT

PREMISES WHICH WERE FORMERLY A PART OF ALLEY NOW VACATED. AFFECTS SITE BY

THAT ALL UTILITY LINES TO PROVIDE ELECTRIC POWER AND TELEPHONE SERVICE AND CABLE

CERTIFIED SURVEY MAP SHALL BE INSTALLED UNDERGROUND IN EASEMENTS PROVIDED

TELEVISION OR COMMUNICATIONS SYSTEMS LINES OR CABLES TO ALL PARCELS IN THE

10A FASEMENTS IF ANY OF THE PUBLIC OR ANY SCHOOL DISTRICT UTILITY MUNICIPALITY OR

11A. COVENANTS SET FROTH ON CERTIFIED SURVEY MAP NO. 4554 AND CERTIFIED SURVEY MAP NO.

12A. COVENANT PROHIBITING LAND DIVISIONS AS SET FORTH ON CERTIFIED SURVEY MAP NO. 2318.

13A. UNRECORDED RIGHTS, IF ANY, WITH RESPECT TO THE MAINTENANCE AND USE OF SEWERS,

14A. RIGHTS AND EASEMENTS, IF ANY, IN AND TO ANY AND ALL RAILROAD SWITCHES, SIDETRACKS,

15A. UTILITY EASEMENT GRANTED TO WISCONSIN ELECTRIC POWER COMPANY RECORDED AS

16A. CITY OF MILWAUKEE SEWER EASEMENT SET FORTH ON CERTIFIED SURVEY MAP NO. 2318,

17A. EASEMENT FOR INGRESS AND EGRESS SET FORTH ON CERTIFIED SURVEY MAP NOS. 2219, 2318,

10B. EASEMENT RECORDED AS DOCUMENT NO. 1809080. DOES NOT AFFECT SITE BY LOCATION -

AFFECTS SITE BY LOCATION - GENERAL IN NATURE, CANNOT BE PLOTTED

11C. EASEMENT RECORDED AS DOCUMENT NO. 4907138. AFFECTS SITE BY LOCATION – SHOWN

ACCORDING TO FLOOD INSURANCE RATE MAP OF THE CITY OF MILWAUKEE, COMMUNITY PANEL NO.

550278 0013C. EFFECTIVE DATE OF NOVEMBER 11, 1985, THIS SITE FALLS IN ZONES A2 (AREAS OF 100

THE BASIC ZONING INFORMATION LISTED BELOW IS TAKEN FROM MUNICIPAL CODES AND DOES NOT

COVENANT AND AGREEMENT AS SET FORTH ON THE CERTIFIED SURVEY MAP DESCRIBED ON

SCHEDULE A HEREOF, AS MODIFIED BY RESOLUTION RECORDED AS DOCUMENT NO. 4970290.

JTILITY PIPES. CABLES OR CONDUITS WHICH MAY BE INSTALLED UNDER THE SURFACE OF THE

SUBJECT PREMISES AND NOT RECORDED. AFFECTS SITE BY LOCATION - GENERAL IN NATURE,

SPUR TRACKS AND RIGHTS OF WAY LOCATED UPON OR APPURTENANT TO THE SUBJECT

PREMISES, AND NOT RECORDED IN THE REGISTER OF DEEDS OFFICE OF MILWAUKEE COUNTY.

RECORDED MAY 3, 1974, IN REEL 783, IMAGE 1056, AS DOCUMENT NO. 4837903. AFFECTS SITE BY

THIS AGREEMENT SHALL BE BINDING ON THE UNDERSIGNED AND ASSIGNS."

AFFECTS SITE BY LOCATION – GENERAL IN NATURE, CANNOT BE PLOTTED

AFFECTS SITE BY LOCATION – GENERAL IN NATURE, CANNOT BE PLOTTED

AFFECTS SITE BY LOCATION - GENERAL IN NATURE, CANNOT BE PLOTTED

DOCUMENT NO. 4976689. AFFECTS SITE BY LOCATION - SHOWN

4554 AND 6824. AFFECTS SITE BY LOCATION - SHOWN

GENERAL IN NATURE, CANNOT BE PLOTTED

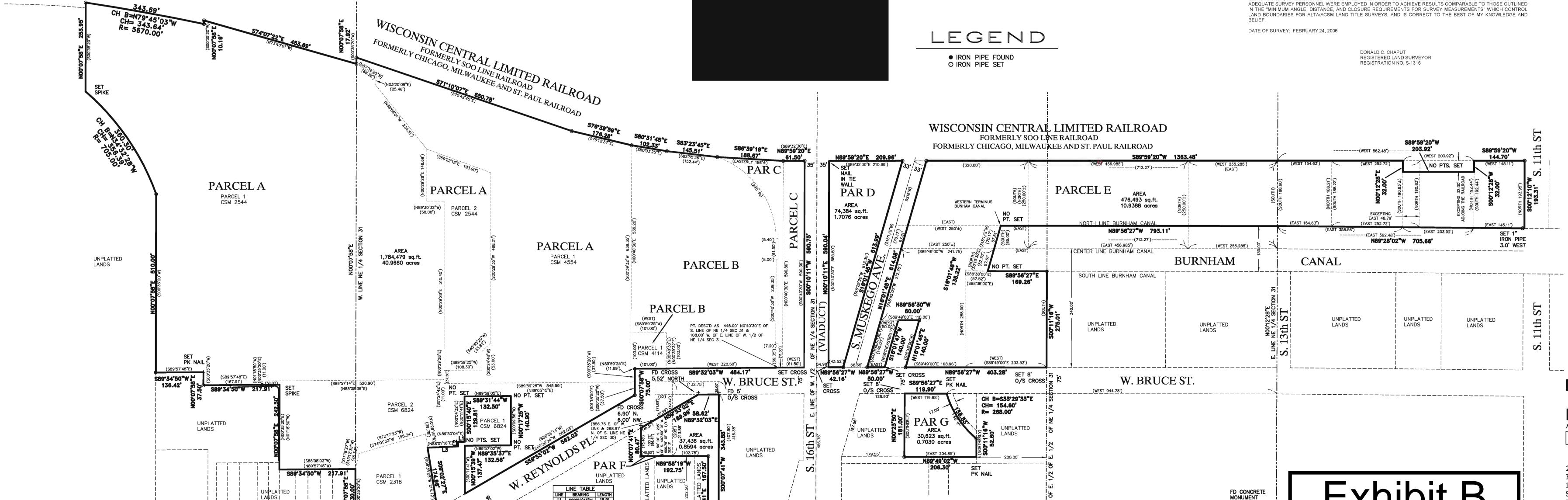
YEAR FLOOD) AND C (AREAS OF MINIMAL FLOODING)

REFLECT ALL REGULATIONS THAT MAY APPLY - SITE IS ZONED PD AND IH

ASSOCIATES AND MUSKEGO REALTY CO. RECORDED AS DOCUMENT NO. 5377059. (AFFECTS

CHASE AS ADMINISTRATIVE AGENT FOR THE BENEFIT OF A SYNDICATE OF BANKS, FINANCIAL INSTITUTIONS AND OTHER ENTITIES, INCLUDING CHASE, ARRANGED BY CHASE MILLER COMPRESSING COMPANY, A WISCONSIN CORPORATION. CHICAGO TITLE INSURANCE COMPANY

WITH "MINIMUM STANDARD DETAIL REQUIREMENTS FOR ALTA/ACSM LAND TITLE SURVEYS," JOINTLY ESTABLISHED AND ADOPTED BY ALTA AND NSPS IN 2005 AND INCLUDES ITEMS 1, 2, 3, 4, 5, 6, 7(A), 8, 10, AND 11(A) OF TABLE "A" THEREOF PURSUANT TO THE ACCURACY STANDARDS AS ADOPTED BY ALTA AND MSPS AND IN EFFECT ON THE DATE OF THIS CERTIFICATION, UNDERSIGNED FURTHER CERTIFIES THAT PROPER FIELD PROCEDURES, INSTRUMENTATION, AND ADEQUATE SURVEY PERSONNEL WERE EMPLOYED IN ORDER TO ACHIEVE RESULTS COMPARABLE TO THOSE OUTLINED



S89'58'19"E 2635.64' S. LINE OF NE 1/4 SECTION31
W. PIERCE ST.

DRAWING SCALE: 1 INCH = 120 FEET

REVISED CERTIFICATION

REVISION DATE REVISION NO.1-RMK JPMORGAN CHASE BANK, N.A. ("CHASE"), IT'S SUCCESSORS AND ASSIGNS

THIS IS TO CERTIFY THAT THIS MAP OR PLAT AND THE SURVEY ON WHICH IT IS BASED WERE MADE IN ACCORDANCE

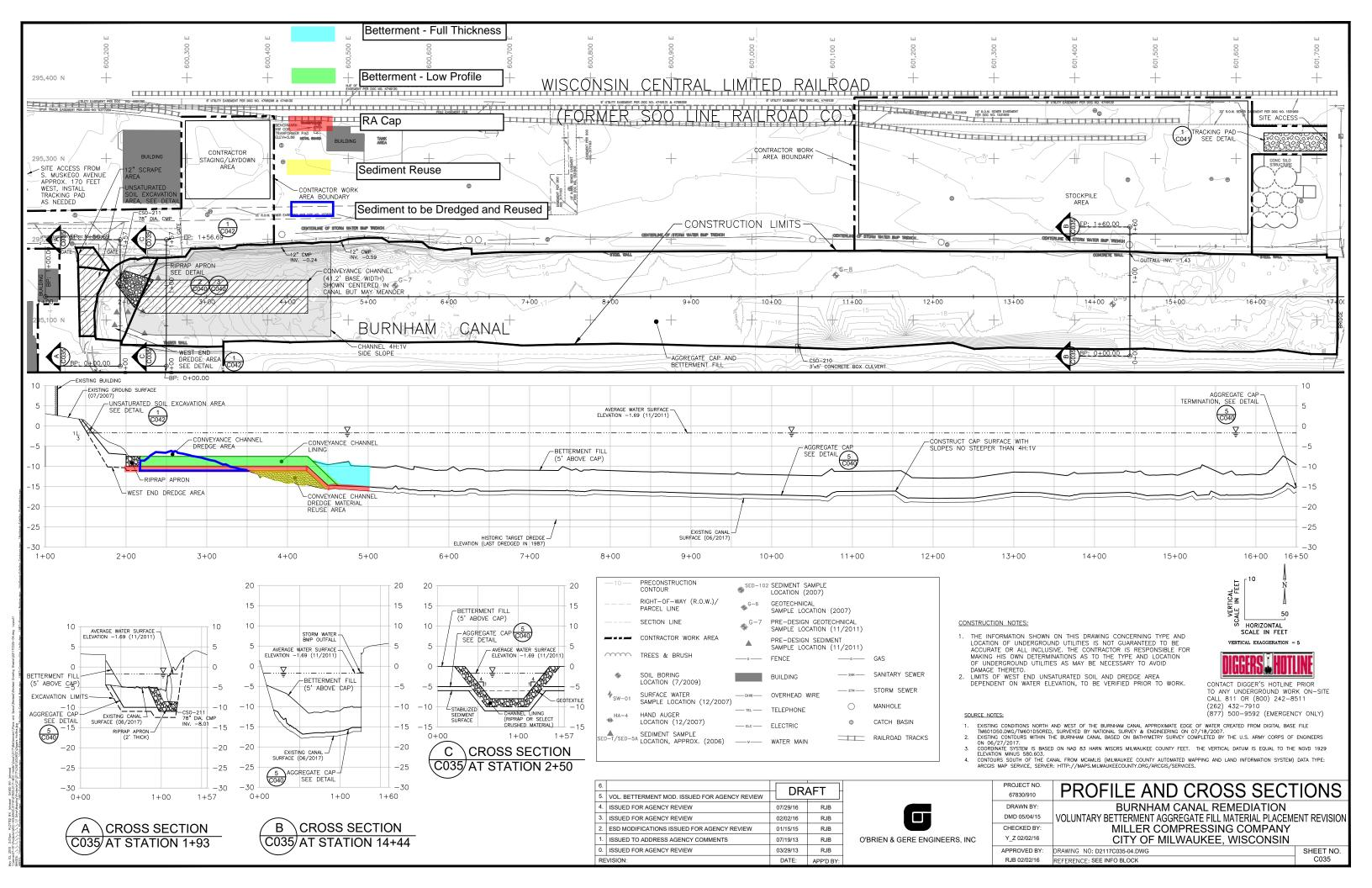
Survey & Engineering
A Division of R.A. Smith & Associates, Inc.

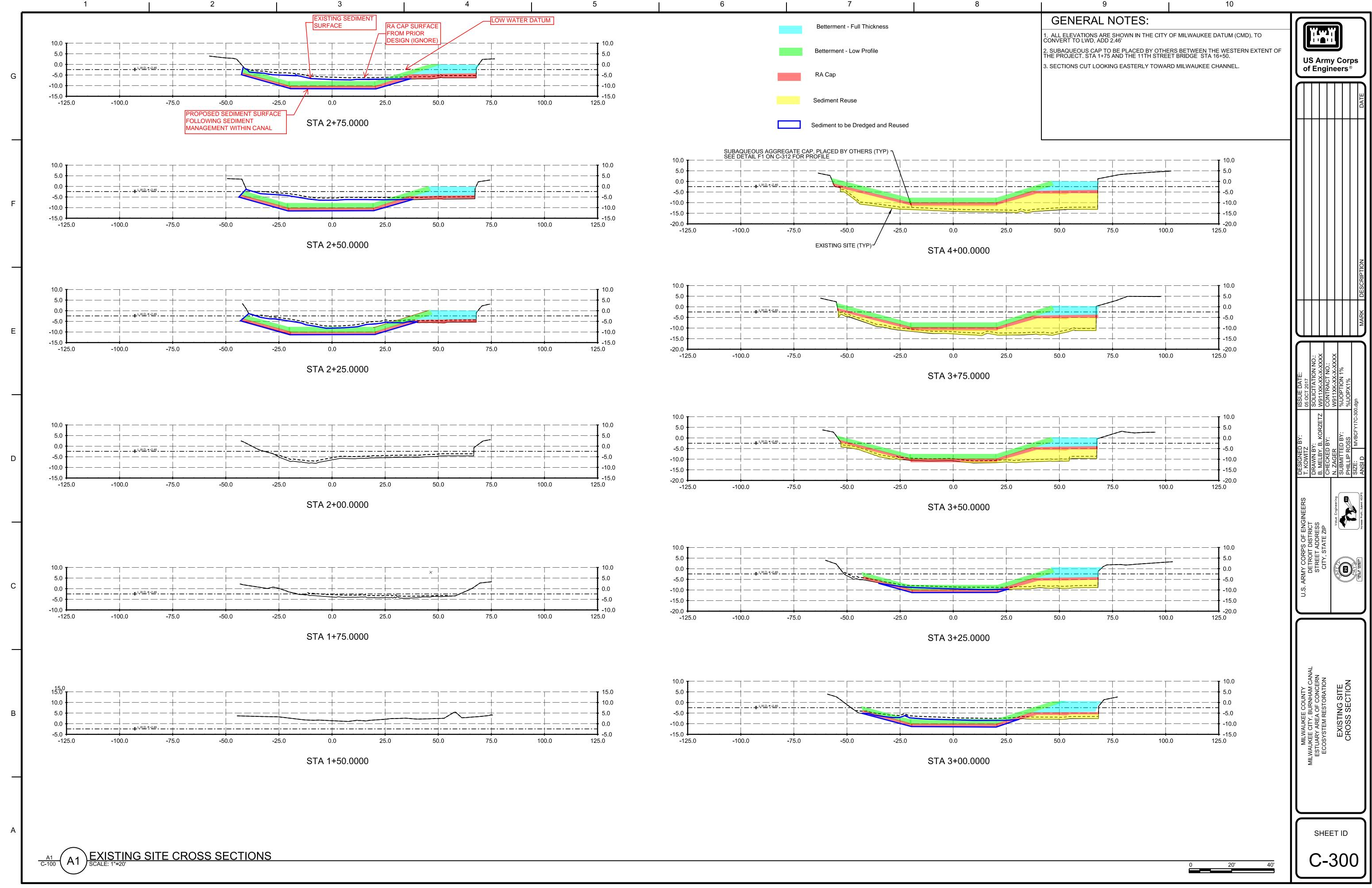
Fax 262-797-7373 16745 W. Bluemound Road Suite 200 Brookfield, WI 53005-5938 www.nsae.com

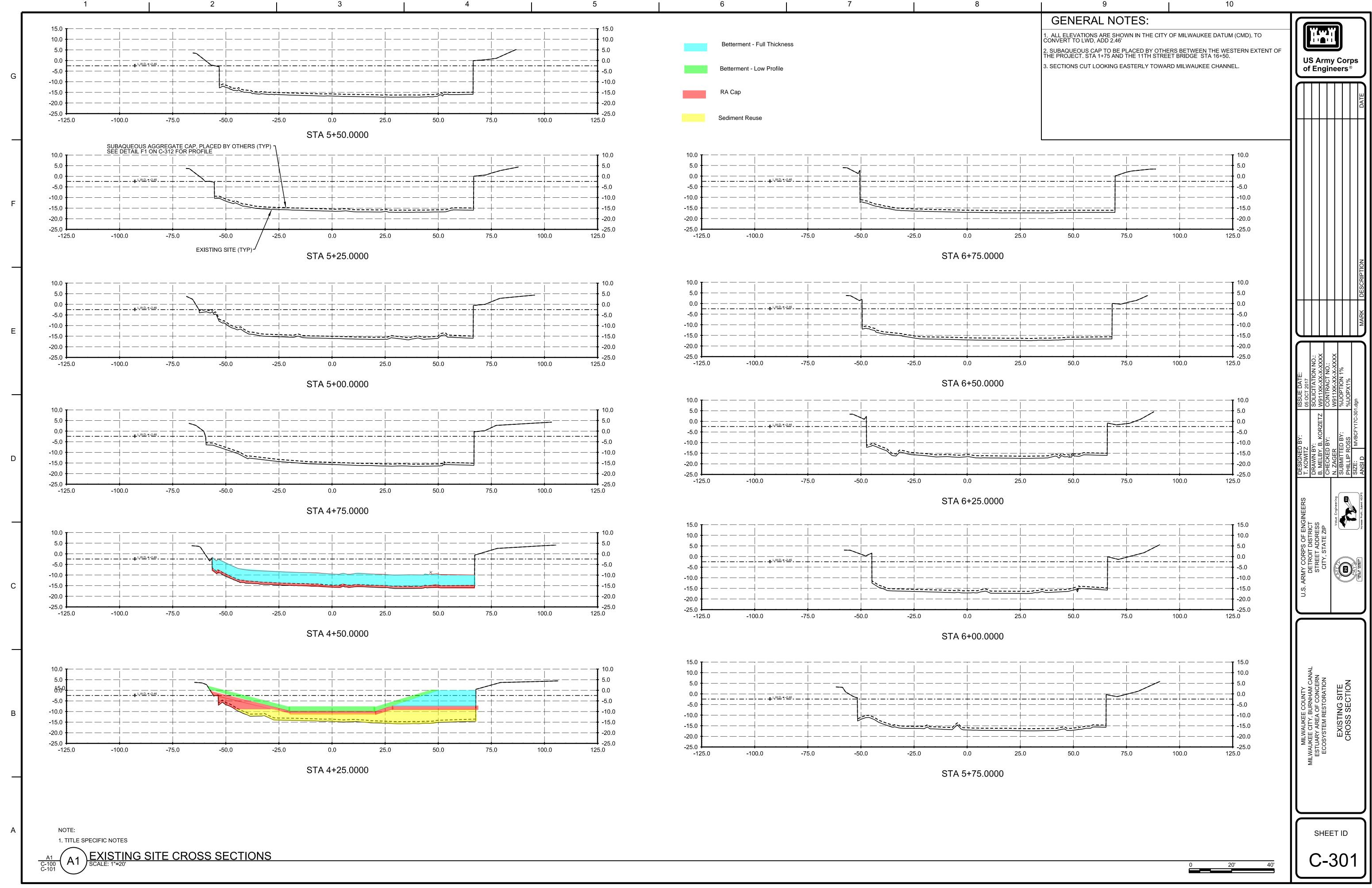
S:\5162917\dwg\ AS110EXX.dwg \ AS111E150

SHEET 1 OF 4

APPENDIX C SHEET C035 AND REUSE CROSS-SECTIONS FROM NR 718.15 LOW HAZARD EXEMPTION REQUEST







APPENDIX D WDNR AND U.S. EPA SEDIMENT RELOCATION CORRESPONDENCE

State of Wisconsin **DEPARTMENT OF NATURAL RESOURCES** 2300 N. Dr. Martin Luther King, Jr. Drive Milwaukee WI 53212-3128

Scott Walker, Governor Daniel L. Meyer, Secretary Telephone 608-266-2621 Toll Free 1-888-936-7463



August 31, 2018

Mr. Jon Spigel Miller Compressing Company 1640 West Bruce Street Milwaukee, WI 53204

Subject: Approval to Manage Contaminated Material under Wis. Admin. Code § NR 718.15

Miller Compressing (Burnham Canal) (ALT SF), 1640 West Bruce Street, Milwaukee, WI

DNR BRRTS Activity #s: 02-41-552940, 15-41-581667;

FID #: 241213720

Dear Mr. Spigel:

On June 26, 2018, Mark Walter of O'Brien & Gere Engineers, Inc. (OBG) submitted a completed 'Recommended Format for Exemption Request' on your behalf requesting to manage 1,400 cubic yards of contaminated material on the same site from which it will be excavated in accordance with Wis. Admin. Code § NR 718.15. The Department of Natural Resources (DNR) received all applicable technical assistance and database fees for providing review and response, in accordance with Wis. Admin. Code § NR 749.04(1).

Contaminated sediment within the western portion of the Burnham Canal is being addressed through limited dredging and offsite disposal of sediment and the installation of a cap over remaining contamination. In order to complete the remediation and to maintain storm water flow through the canal a channel must be formed at the base of the canal east of the West End Dredge Area. To form the channel, 1400 cubic yards of sediment will be excayated and replaced to an adjacent portion of the canal. Polycyclic aromatic hydrocarbon (PAH) and metal contamination was identified in samples collected from sediments within the canal. The approved cover will be installed over both the excavation and reuse areas within the canal.

Wis. Admin. Code § NR 718.15 Exemption

This letter grants an exemption from the solid waste requirements in Wis. Stats. § 289 and Wis. Admin. Code §§ NR 500 to NR 538 for the proposed material management activities. Approval of the exemption is based on the following:

- 1) Managing contaminated waste material in areas of the site identified on Figure A1, Sample Locations (1/14/16) included with the completed 'Recommended Format for Exemption Request' will meet the locational criteria listed under Wis. Admin. Code § NR 718.12(1)(c), with the exception of the following:
 - Within a floodplain
 - Within 3 feet of the high groundwater level
 - At a depth greater than the depth of the original excavation from which the contaminated soil was removed

Grant of exemption to s. NR 718.12(1)(c)1, 5, and 6

In consideration that sediment is being excavated from within a canal and will be replaced in an adjacent portion of the canal under similar conditions (with the exception of that the reuse area is located downslope from the excavation area), and the material will pose no greater risk to human health or the



Miller Compressing (Burnham Canal) (ALT SF) 1640 West Bruce Street, Milwaukee, WI WDNR BRRTS #: 02-41-552940, 15-41-581667

FID #: 241213720

environment after it is replaced within the canal, the DNR grants an exemption to the location criteria of Wis. Admin. Code § 718.12(1)(c)1, 5, and 6 will allow placement of contaminated waste material within the floodplain, below the waterline, and at a greater depth from which it was excavated.

- 2) Soil samples have been collected for analysis of contaminants previously detected or expected to be present at this site including PAHs and metals from areas most likely to contain residual contamination. Based on an estimated volume of 1,400 cubic yards of material, and a sampling frequency of 1 sample per 160 cubic yards, the sampling protocol described in Wis. Admin. Code § NR 718.12(1)(e) has been met.
- A complete soil management plan, as defined by Wis. Admin. Code §§ NR 718.12(2)(b) and (c), has been provided to the DNR.
- 4) The proposed management of contaminated material at the Miller Compressing (Burnham Canal) (ALT SF) is expected to meet the criteria of Wis. Admin. Code §§ NR 726.13(1)(b)1 to 5.
- Per Wis. Admin. Code § NR 718.12(2), the DNR was provided with at least 7 days' notice prior to commencing to proposed material management.
- 6) You have acknowledged that the continuing obligations described below will be required as a condition of managing the contaminated material on your property as proposed.

Continuing Obligations

The current property owner of the Miller Compressing (Burnham Canal) (ALT SF), and any subsequent property owners, must comply with the following continuing obligations, established under Wis. Admin. Code § NR 718.12(2)(d) at this site, to ensure that conditions will remain protective. DNR staff will conduct periodic prearranged inspections to ensure that the conditions included in this letter and the "Institutional Control Implementation Plan" are met. If these requirements are not followed, the DNR may take enforcement action under Wis. Stat. § 292.11 to ensure compliance with the specified requirements, limitations or other conditions related to the property.

Documents submitted to the DNR to request the Wis. Admin. Code § 718.15 exemption meet the requirements of Wis. Admin. Code § NR 718.12(2)(e) and are available in Portable Document Format (PDF) on the Bureau for Remediation and Redevelopment Tracking System (BRRTS on the Web) at http://dnr.wi.gov/topic/Brownfields/wrrd.html. Additionally, this site will be identified on the Remediation and Redevelopment Sites Map (RRSM), available at http://dnr.wi.gov/topic/Brownfields/wrrd.html, as having <a href="http://dnr.wi.gov/

The DNR fact sheet "Continuing Obligations for Environmental Protection," RR-819, helps to explain a property owner's responsibility for continuing obligations on their property. The fact sheet may be obtained at http://dnr.wi.gov/files/PDF/pubs/rr/RR819.pdf.

Please send written notifications in accordance with the following requirements to:

Department of Natural Resources
Attn: Remediation and Redevelopment Program Environmental Program Associate
2300 N. Dr. Martin Luther King, Jr. Drive
Milwaukee, WI 53212-3128

Miller Compressing (Burnham Canal) (ALT SF) 1640 West Bruce Street, Milwaukee, WI WDNR BRRTS #: 02-41-552940, 15-41-581667

FID #: 241213720

Site Specific Condition - Residual Sediment Contamination:

If contaminated sediment that was managed as proposed in the completed 'Recommended Format for Exemption Request' is excavated in the future, the property owner at the time of excavation will be responsible for the following:

- · determine if contamination is present,
- determine whether the material would be considered solid or hazardous waste,
- ensure that any storage, treatment or disposal is in compliance with applicable statutes and rules.

Excavated material may be managed in accordance with Wis. Admin. Code § NR 718, with DNR approval obtained at that time. In addition, all current and future property owners and occupants of the property need to be aware that excavation of the contaminated soil may pose a hazard and special precautions may need to be taken to prevent a health threat to humans. If material managed under this exemption included solid waste other than soil, a historic fill exemption may be required to be obtained from the DNR prior to excavating the waste or constructing any structure over the materials.

The location(s) where contaminated soil is proposed to be managed at the Miller Compressing (Burnham Canal) (ALT SF) site is depicted on the attached Figure A1, Sample Locations (1/14/2016).

DNR approval prior to well construction or reconstruction is required where contaminated sediment has been managed, in accordance with Wis. Admin. Code § NR 812.09(4)(w). This requirement applies to private drinking water wells and high capacity wells. To obtain approval, complete and submit Form 3300-254 to the DNR Drinking and Groundwater program's regional water supply specialist. This form can be obtained at http://dnr.wi.gov/topic/wells/documents/3300254.pdf.

Maintenance of a cover:

A cover of approximately five feet of aggregate fill overlying a one-foot gravel remedial subaquous cap is proposed to be installed and maintained over contaminated solid waste that will managed at the Miller Compressing (Burnham Canal) (ALT SF) site as proposed in the completed 'Recommended Format for Exemption Request'. Once constructed, inspections of the cover will be required, and submittal of inspection reports may also be required. If the cover is approved for industrial land use the DNR is required to be notified before changing to a non-industrial use, to determine if the cover will be protective for that use. Institutional Controls will be implemented to ensure that the sand cover remains in place and is not disturbed. The Institutional Control Implementation and Assurance Plan (ICIAP) must be updated as part of the remedial design for the Site which will describe the inspection and maintenance activities that will apply to the proposed barrier. The attached Figure A1, Sample Locations (1/14/2016), shows where contaminated material is proposed to be managed and covered. An updated ICIAP must be provided to the DNR once the barrier has been constructed if changes were made to address actual site conditions.

Certain activities will be prohibited in areas of this site where maintenance of a cover or barrier is intended to prevent contact with any remaining contamination. When a barrier is required, the DNR must be notified before making a change, in order to determine if further action is needed to maintain the protectiveness of the remedy employed. The following activities are prohibited on any portion of the property where the cover is required, <u>unless prior written approval has been obtained from the DNR</u>:

- removal of the existing barrier or cover;
- replacement with another barrier or cover;
- excavating or grading of the land surface;
- · filling on covered or paved areas;

Miller Compressing (Burnham Canal) (ALT SF) 1640 West Bruce Street, Milwaukee, WI WDNR BRRTS #: 02-41-552940, 15-41-581667 FID #: 241213720

• plowing for agricultural cultivation;

- construction or placement of a building or other structure;
- changing the use or occupancy of the property to a non-industrial exposure setting.

Other Information

- 1) Any hazardous substance discharge discovered during material management activities must be reported to the DNR following the requirements of Wis. Admin. Code § NR 706.
- 2) Material management activities exempted by this letter are scheduled to be completed within one year. Notify the DNR if this schedule will change.
- 3) Unless otherwise directed by the DNR, documentation of material management activities shall be provided within 60 days of the completion of this project. The documentation must describe how the activities complied with the approved management plan and must also, comply with the requirements of Wis. Admin. Code § NR 724.15(3). Documentation must include:
 - a. A cover letter that contains the information required by Wis. Admin. Code § NR 724.05(2)(e)1.
 - b. Owner contact and property location information for the Miller Compressing (Burnham Canal) (ALT SF) site.
 - c. Maps, drawings, and cross sections that depict how contaminated material was managed.
 - d. A synopsis of the work conducted and an explanation as to how it complied with the material management plan and the conditions in this exemption approval.
 - e. A description of any changes made to the planned management activity and an explanation as to why they were necessary for the project.
 - f. Any field observations or results of monitoring conducted during the management activity.
 - g. A description of how new site conditions are protective of human health, safety, welfare and the environment at the Miller Compressing (Burnham Canal) (ALT SF) site.
 - h. A revised cover maintenance plan, if needed.

The DNR will request that incomplete documentation be amended as allowed by Wis. Admin. Code § NR 724.07(2).

- 4) This exemption is granted under Wis. Admin. Code § NR 718.15 and applies only to the specific activities described within the submitted 'Recommended Format for Exemption Request'. Any contaminated material that is excavated or otherwise disturbed at the Miller Compressing (Burnham Canal) (ALT SF) site, not covered under this or another exemption, must be managed in compliance with the requirements of Wis. Admin. Code §§ NR 500 through NR 538, the solid waste rules administered by the DNR's Waste and Materials Management Program. The management of contaminated material on a property that does not comply with these rules may be considered a hazardous substance discharge and would be required to be addressed following the process outlined in Wis. Admin. Code §§ NR 700 to NR 750.
- 5) Miller Compressing Company is responsible for obtaining any local, federal, or other applicable state permits to carry out the project.

All remediation sites are included in DNR's Bureau of Remediation and Redevelopment Tracking System (BRRTS) database. All documents and project milestones related to the cleanup of each of the involved sites are listed in the database entry identified by BRRTS activity #(s) 02-41-552940. Actions relating only to the management of contaminated material are tracked in the BRRTS system under activity # 15-41-552940.

FID #: 241213720

We appreciate your efforts to protect the environment at this site. If you have any questions regarding this approval decision, please contact me by calling (608) 266-0941, or by email at paul.grittner@wisconsin.gov. Other questions regarding this site can be directed to the DNR project manager Margaret Brunette at (414) 263-8557, or margaret.brunette@wisconsin.gov.

Sincerely,

Paul Grittner

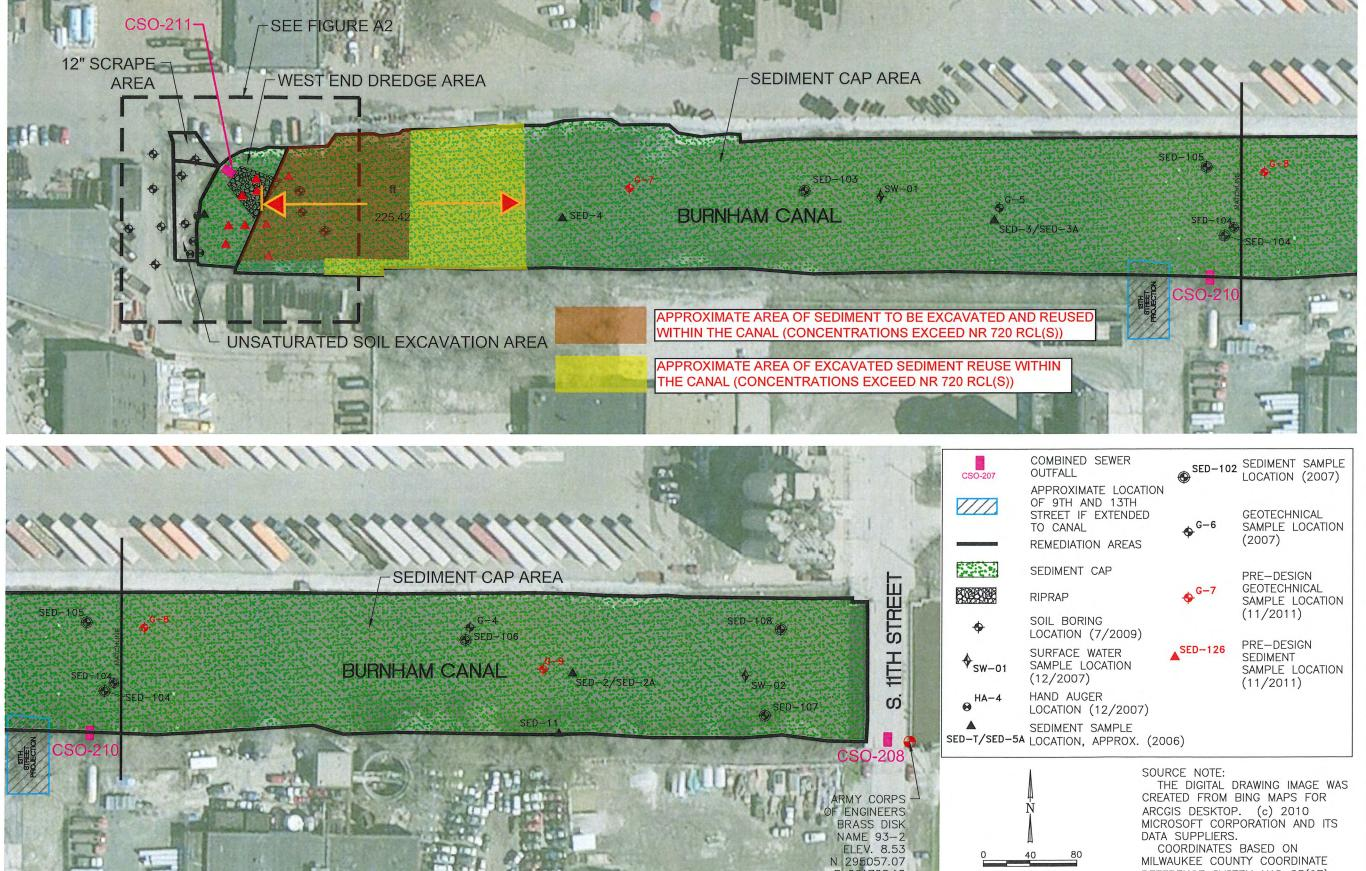
Contaminated Material Management Specialist Remediation & Redevelopment Program

Attachments:

- Figure A1, Sample Locations, Natural Resource Technology

cc: Mark Walter, O'Brien & Gere Engineers, Inc., 234 W. Florida Street, Fifth Floor, Milwaukee, WI 53204 (electronic)

Leah Evison - EPA Region V (electronic)



E 601762.10

SCALE IN FEET

SITE ALTERNATIVE M CANAL SUPERFUND ALTERNAT FINAL DESIGN MILLER COMPRESSING COMPANY MILWAUKEE, WISCONSIN OCATION AMPI BURNHAM CANAL

01/14/16 01/14/1 01/14/

DMD

DATE:

RJB RJB

CHECKED BY: APPROVED BY:

Natural RESOURCE

TECHNOLOGY

PROJECT NO. 2117/7.0

FIGURE NO. A1

MILWAUKEE COUNTY COORDINATE

REFERENCE SYSTEM NAD 83(97).

Mark Walter

To: Evison, Leah

Subject: RE: Burnham Canal - EPA

From: Evison, Leah [mailto:evison.leah@epa.gov]

Sent: Monday, April 30, 2018 11:29 AM **To:** Mark Walter < Mark.Walter@obg.com> **Cc:** Laurie Parsons < Laurie.Parsons@obg.com>

Subject: Re: Burnham Canal - EPA

Thanks for the summary. As I mentioned on the phone, I do not consider the implementation adjustments you describe to be design changes. Please continue to coordinate with WDNR as you explore management options for the additional material.

Leah

Leah Evison
US EPA Remedial Project Manager/Region 5
outstationed at
520 Lafayette Rd N
St. Paul MN 55155
evison.leah@epa.gov

St. Paul office 651-757-2898

From: Mark Walter < Mark.Walter@obg.com > Sent: Monday, April 30, 2018 11:00:13 AM

To: Evison, Leah **Cc:** Laurie Parsons

Subject: RE: Burnham Canal - EPA

Hi Leah,

Thank you for your 3/27/18 response and for the discussion earlier this morning. A summary of today's discussion is provided below. As always, please feel free to contact us if you have any questions.

- Sediment designated to be removed from the West End Dredge Area, as called out in the EPA-approved ESD/ROD Design, will be removed, stabilized, and disposed at a landfill per the EPA-approved Design.
- Additional dredging will be performed, outside the footprint of (east of) the West End Dredge Area shown in the EPA-approved ESD/ROD Design, to allow placement of betterment material without obstructing canal hydraulics.
- The ESD/ROD cap will still be constructed in accordance with the EPA-approved Design.
- We will work with WDNR on management (and associated permitting) of sediment to be removed outside the footprint of (east of) the West End Dredge Area shown in the EPA-approved ESD/ROD Design. Management

options to be discussed with WDNR include in-place management of this material within the canal project area, east of the West End Dredge Area shown in the EPA-approved ESD/ROD Design.

Thanks again,

Mark

Mark D. Walter, PE
OBG | Environmental Engineer
414-837-3563 | c 608-220-2480
Mark.Walter@obg.com | www.obg.com

APPENDIX E WDNR FORM 4400-305 CONTINUING OBLIGATIONS INSPECTION AND MAINTENANCE LOG

State of Wisconsin Department of Natural Resources dnr.wi.gov

Continuing Obligations Inspection and Maintenance Log

Form 4400-305 (2/14)

Page 1 of 2

Directions: In accordance with s. NR 727.05 (1) (b) 3., Wis. Adm. Code, use of this form for documenting the inspections and maintenance of certain continuing obligations is required. Personal information collected will be used for administrative purposes and may be provided to requesters to the extent required by Wisconsin's Open Records law [ss. 19.31-19.39, Wis. Stats.]. When using this form, identify the condition that is being inspected. See the closure approval letter for this site for requirements regarding the submittal of this form to the Department of Natural Resources. A copy of this inspection log is required to be maintained either on the property, or at a location specified in the closure approval letter. Do NOT delete previous inspection results. This form was developed to provide a continuous history of site inspection results. The Department of Natural Resources project manager is identified in the closure letter. The project manager may also be identified from the database, BRRTS on the Web, at http://dnr.wi.gov/botw/SetUpBasicSearchForm.do, by searching for the site using the BRRTS ID number, and then looking in the "Who" section.

Activity (Site) Name				When submittal of this form is required, submit the form electronically to the DNR project manager. An electronic version of this filled out form, or a scanned version may be sent to the following email address (see closure approval letter):			
Inspections are required to be conducted (see closure approval letter): annually semi-annually other – specify							
Inspection Date	Inspector Name	Item	Describe the condition of the item that is being inspected	Recommendations for repair or mainte	recomm	vious endations nented?	Photographs taken and attached?
		monitoring well cover/barrier vapor mitigation system other:			OY	○ N	OY ON
		monitoring well cover/barrier vapor mitigation system other:			OY	○ N	OY ON
		monitoring well cover/barrier vapor mitigation system other:			OY	○ N	OY ON
		monitoring well cover/barrier vapor mitigation system other:			OY	○ N	OY ON
		monitoring well cover/barrier vapor mitigation system other:			OY	○ N	OY ON
		monitoring well cover/barrier vapor mitigation system other:			OY	○ N	OY ON

RRTS No.	Activity (Site) Name	9	Continuing Obligations Form 4400-305 (2/14)			
{Click to Add/E	Edit Image}	Date added:	{Click to Add/Edit Image}	Date added:		
Title:			Title:			