TOWN OF NORWAY Sanitary District No. 1

Water Quality Trading Plan



WATER QUALITY TRADING PLAN Town of Norway Sanitary District No.1

APRIL 2020

Prepared by:

Applied Technologies, Inc. 13400 Bishops Lane, Suite 270 Brookfield, WI 53005 (262) 784-7690 PN6236

TABLE OF CONTENTS

Section 1 – Executive Summary	1
Section 2 – Water Quality Trading Plan	2
Appendix	

SECTION 1 EXECUTIVE SUMMARY

The Town of Norway Sanitary District No. 1 (District) owns and operates a wastewater treatment plant (WWTP) with an interim total phosphorus (TP) effluent limit of 1.0 mg/L. The Water Quality Based Effluent Limits (WQBELs) for TP will decrease to 0.075 mg/L, expected to begin in 2022.

The District submitted a Final Compliance Alternatives Plan (CAP) to the Wisconsin Department of Natural Resources (WDNR) in July 2019. The Final CAP documented the District's continued efforts to reduce phosphorus loadings in its effluent, evaluated compliance alternatives, and identified the actions that will be implemented to meet the final phosphorus WQBELs.

Operational improvements and minor facility modifications alone would not enable the District to meet the new ultra-low effluent limits. Based on the Final CAP, it was recommended that the District achieve compliance using chemical phosphorus removal to reduce most of the effluent phosphorus load, and water quality trading (WQT) for the remaining required reductions.

A Water Quality Trade agreement was reached on September 27, 2019. Lindsey Drought plans to plant annual small grain cover crops on 114 acres, which will reduce phosphorus loadings to the watershed by 102 pounds per year. The District applied to register this nonpoint-to-point source trade. The District will provide a cost-share payment for Ms. Drought to plant annual small grain cover crops. In exchange, the District will receive the Water Quality Trading credits generated by this best management practice (BMP).

Based on a downstream trade ratio of 2.4, the District will be able to apply approximately 43 pounds per year toward meeting its annual WQBEL requirements. In the submitted Final CAP, it was estimated that the District would need to apply approximately 36 pounds to its permit per year under current conditions. This was based on an average effluent concentration and limit of 0.087 and 0.075 mg/L, respectively. The average of 0.087 mg/L was rounded to the same number of significant figures as the limit of 0.075 mg/L. Therefore, the 43 pounds per year gained through this WQT agreement is expected to be more than sufficient to enable the District to meet its WQBEL requirements, as this provides a margin of safety of 19% (43/36 = 119%).

SECTION 2 WATER QUALITY TRADING PLAN

The Town of Norway Sanitary District No. 1 (District) owns and operates a wastewater treatment plant (WWTP) with an interim total phosphorus (TP) effluent limit of 1.0 mg/L. The Water Quality Based Effluent Limits (WQBELs) for TP will decrease to 0.075 mg/L, expected to begin in 2022.

The District has removed phosphorus via chemical addition for many years. In August 2017, the District initiated a full-scale pilot study of polyaluminum chloride (PAC) addition for chemical phosphorus removal (CPR). PAC is commonly used in the water treatment industry and is available from several suppliers within the wastewater treatment industry.

The addition of PAC led to an average effluent phosphorus concentration of 0.087 mg/L. This ultra-low level is not low enough to consistently meet the six-month effluent phosphorus limit of 0.075 mg/L. Consequently, operational improvements and minor facility modifications alone would not enable the District to meet the new ultra-low effluent limits. Therefore, other compliance alternatives are necessary.

WATER QUALITY TRADING

Water quality trading (WQT) allows point source dischargers to purchase pollutant credits from point source or non-point source dischargers and apply them toward meeting regulatory requirements.

Land Conservation Department

As part of the Compliance Alternatives Plan, the Racine County Land Conservation Department (LCD) was contacted to discuss potential collaboration and involvement in projects for either WQT or adaptive management (AM). The LCD did not present any opportunities within the District's HUC-12 watershed.

Number of Water Quality Trading Credits Required

To achieve phosphorus compliance via WQT, the District would need to apply 36 and 58 lb/year of phosphorus credits toward its permit at current and design flows, respectively. At the current

PAC pilot effluent concentration of 0.087 mg/L and flow of 1.01 MGD, the effluent phosphorus load from the District is approximately 267 lb/year. At design year flows of 1.6 MGD, this effluent load would grow to approximately 424 lb/year. By comparison, the ultra-low 0.075 mg/L phosphorus WQBEL will translate to wasteload allocations of approximately 231 and 366 lb/year under current and design flows, respectively.

To achieve compliance via WQT, the District would need to apply credits of approximately 36 and 58 lb/year under current and design years, respectively. As detailed previously, there is one MS4 located within the District's HUC-12 watershed. Therefore, potential point source phosphorus credit generators could be available, but nonpoint sources would be a more likely option to provide the necessary phosphorus credits.

Water Quality Trade Agreement

As shown in the Appendix, a Water Quality Trade agreement was reached on September 27, 2019. Lindsey Drought produces cash crops1 (corn, soybeans, wheat) in the northeast corner of same HUC-12 as the District. Ms. Drought was interested in planting annual small grain cover crops to support her cash crop production, but she had not planted cover crops previously. Based on SnapPlus modeling, phosphorus loadings to the watershed would be reduced by 102 pounds per year if cover crops would be planted on Ms. Drought's 114 acres.

Therefore, the District applied to register this nonpoint-to-point source trade. An agreement was reached for the District to provide a cost-share payment for Ms. Drought to plant annual small grain cover crops. In exchange, the District will receive the Water Quality Trading credits generated by this best management practice (BMP).

Ms. Drought first planted this BMP in Fall 2019, and she plans to maintain winter cover crops through at least Spring 2025. The BMP will continue to be operated and maintained in accordance with standards from the NRCS. The District or its representatives will conduct site inspections and track the BMP with photographs and annual reports on file. The credits will be available starting on January 1 of each year following establishment of Fall plantings.

¹ Ms. Drought also grows hay on Fields 1, 2, 6, and 8, but no cover crops will be planted on these fields.

As part of its conditional approval of this plan in February 2020, the Wisconsin Department of Natural Resources (WDNR) requires a Nutrient Management Plan (NMP) to be submitted by November 30, 2020. This NMP submittal will include SnapPlus information through Crop Year 2024.

Following approval of the NMP, the credits generated by this BMP will be subject to a downstream trade ratio of 2.4. Based on a downstream trade ratio of 2.4, the District will be able to apply approximately 43 pounds per year toward meeting its annual WQBEL requirements. These 43 pounds per year can be applied during any month because this is a nonpoint-to-point source trade.

In the submitted Final Compliance Alternatives Plan, it was estimated that the District would need to apply approximately 36 pounds to its permit per year under current conditions. This was based on an average effluent concentration and limit of 0.087 and 0.075 mg/L, respectively. The average of 0.087 mg/L was rounded to the same number of significant figures as the limit of 0.075 mg/L. Therefore, the 43 pounds per year gained through this WQT agreement will be more than sufficient to enable the District to meet its WQBEL requirements, as this provides a margin of safety of 19% (43 / 36 = 119%).

In the future, Ms. Drought has indicated that she will consider implementing additional BMPs such as grassed waterways and conservation tillage to improve the trade ratio from 2.4 to 1.4 lb credit generated/ lb credit received. If these or similar BMPs are pursued, the practices will be registered in the year they are first adopted, and WQT agreements will be revised or developed prior to the District's need to apply any new credits.

Based on this Water Quality Trading Plan, the District expects to be in compliance with these new, ultra-low phosphorus limits starting in January 2022. This timing is based on two key factors:

1) Until the NMP is approved, the WDNR has confirmed that the trade ratio would be 3.4. This less favorable trade ratio results in only 30 pounds per year available for the District to apply toward meeting its annual WQBEL requirements, as opposed to the current estimate of 36 pounds per year necessary for compliance.

2) After the NMP is submitted and the trade ratio of 2.4 is achieved, it is *expected* that the District will have enough WQT credits (approximately 43 pounds per year) to be in

compliance. However, additional SnapPlus modeling will be completed by November 30, 2020 as part of the NMP submittal. It is *possible* that the new modeling may result in a different estimate of available credits. If the recalculation of credits results in insufficient credits, the District would need time to implement additional practices to generate sufficient WQT credits. Among the various BMPs capable of generating WQT credits, seasonal cover crops have received the most interest in the District's watershed, including in this WQT Plan. Following the November 30, 2020 deadline, the earliest opportunity to plant more seasonal cover crop acres would be Fall 2021, resulting in additional available credits by January 2022 at the earliest.

APPENDIX

BEST MANAGEMENT PRACTICE REGISTRATION

Management Practice Registration

State of Wisconsin Department of Natural Resources 101 South Webster Street Madison, WI 53707

Water Quality Trading Management Practice Registration Form 8700-nnn (R10/12)

Notice: Any personally identifiable information submitted on this form will be used for program purposes only, but is available for inspection and copying under Wisconsin's public records laws. This form should be completed by any permittee that intends to pursue pollutant trading as a method for complying with a permit limitation. Failure to complete this form would not result in penalties.

Permittee Informat	tion							
Permittee Name		Permit Number		Facility Site Nur	nber			
Norway TN Sa	nitary District 1	wi- 0031470-07-0						
Facility Address	x		City		State	ZIP Code		
6801 Milwau	kee Ave		Wir	nd Lake	WI	53185		
Project Contact Nan	ne(if applicable) Addr	ess	City State			Zip Code		
Project Name Annual Cove	r Crops							
Broker/Exchange Int	formation (if applicable	e)						
Was a broker/excha	nge be used to facilita	te trade?	🗌 Yes					
·			X No					
Broker/Exchange Or Name:	ganization		Contact:					
Address:			Phone/E	-mail:				
Trade Registration I	nformation (Use a sep	arate form for each trade	agreeme	ent)		5 di - 11		
Туре	Trade Agreement	Practices Used to Gen	erate	Anticipated Load Red	Anticipated Load Reduction Method of			
	Number	Credits		& Trade Ratio	QL	antification		
Urban NPS Agricultural NPS Other	WQT-2019	Annual Cover	Crops	102, 1.4	S	SnapPlus		
County:	Closest Receiving Wat	er Name:		HUC 12:	Pa	rameter(s) Traded:		
Racine	Wind Lake Ca			071200060304		Phosphorus		
	wner certify all of the			in the second second		ter i ter i t		
 I have com 	pleted this document	to the best of my knowle	edge and	have not excluded pert	inent info	rmation.		
I certify th	at the information in t	his document is true to th						
Signature of Prepare	r	Da	te Signed					
Authorized Represe	ntative Signature:	1 1	-					
		mont and all attachments				· · ·		

I certify under penalty of law that this document and all attachments were prepared under my direction or supervision. Based on my inquiry of those persons directly responsible for gathering and entering the information, the information is, to the best of my knowledge and belief, accurate and complete. I am aware that there are significant penalties for submitting false information, including the possibility of fine and imprisonment for knowing violations.

Signature of Authorized Representative	Date Signed
Pater Talan	Sept 26,2019
For Department Use Only	

Date Received:		Trade Docket Number:				
Entered in Tracking System	Yes Date Entered:	Name of Department Reviewer:				

WATER QUALITY TRADING AGREEMENT

Water Quality Trade Agreement

Permittee Information			•		
Credit User Name (Permittee)	Permit Number				
Norway TN Sanitary District 1	WI-0031470-07-0				
Credit User Address					
6801 Milwaukee Ave Wind Lake,	WI 53185				
Permittee/Broker/Exchange Name (if applicable) Trade Agreement Number					
N/A	WQT-2019				
Permittee/Broker/Exchange Address (if applicable)					
Street Address	City	State	ZIP Code		
N/A			F1290		
Project Name					
Annual Cover Crops					
Name of Credit Generator (Landowner/Operator) (L	ast, First, M.I.)				
Drought, Lindsey 🖾.					
Street Address	City	State	ZIP Code		
22428 W 7 Mile Rd	Franksville	WI	53126		
Property Information					
Name of Landowner(s) (if not Operator) (Last, First, Drought, Lindsey B	M.I.)				
Street Address	City	State	ZIP Code		
22428 W 7 Mile Rd	Franksville	WI	53126		
Legal Description of Property - Contiguous sites under	the same ownership: (add additional sheets if necess		1		
See attached.		• •			

Parcel ID(s):

010-04-20-02-012-000; 010-04-20-02-015-000; 010-04-20-01-014-000.

County	Township	Range E/W	Section	Quarter/Quarter (e.g., NW ¼ of the NE ¼)
Racine	T4 N	R20E	2	W1/2 SE1/4 EXC V862P81
Racine	T4 N	R20E	2	N1/2 NE1/4 SE 1/4
Racine	T4 N	R20E	1	W1/2 SW1/4 EXC HWY
	N			

Agreement

The property described above is enrolled in a Water Quality Trade Agreement. Funds are provided to the landowner/ operator in return for the installation, operation and maintenance of best management practices (BMPs) designed to enhance water quality. This agreement commits the landowner/operator, their heirs, successors and assigns to fulfill the trade agreement until a satisfaction or release is filed by the grantee.

Addenda which describe the BMPs, costs, installation schedule, and conditions are hereby incorporated into this agreement and are on file with the grantee and may be given to Wisconsin DNR upon request by the Department.

Landowner/Operator	
Sigfled this 27th da	ay of September 2019.
Todreed Drop A	20 <u>11</u> .
Signature of Landowner/Operator	Signature of Landowner/Operator
Lindsey Drought	
Typed Name of Landowner/Operator	Typed Name of Landowner/Operator
STATE OF WISCONSIN	Personally came before me this 27th day of <u>September</u> 2019. Ss. The above named Lindsey Drought to me known to be
NOTAR - PUBLIC	the person(s) who executed the foregoing instrument and acknowledge the same.
NOTAR - PUBLIC	Signature of Notary Public Amy Schwabe Typed Name of Notary Public
PUBLIC /	Notary Public Kache County, Wisconsin
and the second se	My commission (is permanent) (expires 10 08 2021).
Landowners (Knot pperast 9	
Landowner is also operator	heck (X) one or both of the following that apply sidue management, cropland protection cover (green
Signed this day	y of, 20
Signature of Landowner (if not operator)	Signature of Landowner (if not operator)
Typed Name of Landowner (if not operator)	Typed Name of Landowner (if not operator)
STATE OF WISCONSIN	Personally came before me this day of 20
County) ss. The above namedto me known to be the person(s) who executed the foregoing instrument and acknowledge the same.
3	Signature of Notary Public Typed Name of Notary Public
	Notary Public County, Wisconsin
Credit user/broker/exchange	My commission (is permanent) (expires).
Signed this day	y of, 20
ignature of credit user/broker/exchange	Typed Name of credit user/broker/exchange
TATE OF WISCONSIN) Personally came before me this day of 20
County) SS. The above namedto me known to be the person(s) who executed the foregoing instrument and acknowledge the same.
	Signature of Natory Dublic
	Signature of Notary Public Notary Public County, Wisconsin
	My commission (is permanent) (expires).

Town of Norwa	y Sanitary District
	ip: District Managen
	day of September 2019.
Poter 10 2120	ton
Signature	Signature
Patrick J. Nolan	
Typed Name	Typed Name
STATE OF WISCONSIN	Personally came before me this 30th day of September 20 19.
NOTARI PUBLIC Other Signer Specify, title or, relations the	ss Alexand to be
annannannanna.	The above named <u>VAATICE</u> to me known to be the person(s) who executed the foregoing instrument and acknowledge the same.
WINNY SSCHW	Damy S. Schwabe Amy S. Schwabe
Sec. 1	Signature of Notary Public Typed Name of Notary Public County, Wisconsin
NOTARY	Notary Public Racine County, Wisconsin
Plumin	My commission (is permanent) (expires 10 08 202)
FORLIO	wy commission (is permanent) (expires).
Other Signer Specify title or relationshi	p:
Other Signer Specify title or relationships	day of, 20,
Signature	Signature
Typed Name	Typed Name
STATE OF WISCONSIN) Personally came before me this day of day of, 20,
County) ss. The above named
) The above namedto me known to be) the person(s) who executed the foregoing instrument and acknowledge the same.
	Signature of Notary Public Typed Name of Notary Public
	i jper Hane of Hotely Fubic
	Notary Public County, Wisconsin
	My commission (is permanent) (expires).
Other Signer- Specify title or relationship	D:
Signed this	day of, 20
Signature	Signature
yped Name	Typed Name
TATE OF WISCONSIN	
) Personally came before me this day of, 20,
County) ss. The above namedto me known to be
	the person(s) who executed the foregoing instrument and acknowledge the same.
	Signature of Notary Public Typed Name of Notary Public
	Notary Public County, Wisconsin
Check this box if this page is purposely	My commission (is permanent) (expires).

Check this box if this page is purposely left blank.

Addendum 1

Section A – General Requirements

A 1. This agreement may be amended by mutual agreement of either party, so long as the agreement has not yet expired. A 2. If a significant archeological or historical site is found, construction is to cease immediately and the BMP will be relocated, redesigned, or deleted to prevent damage to the archeological or historical site. The BMP may be deleted only if approved in writing by the Department of Natural Resources.

Section B - Landowner/Operator Shall:

B 1. Design, install, operate and maintain BMPs listed in Addendum 2 of this agreement.

B 2. Allow access to the installed BMP by the grantee, or an authorized representative of the grantee for site inspection of the BMP for installation, operation and maintenance. Long owner requests contact ahead of visit.

Section C – Grantee Shall:

C 1. Provide cost sharing to the landowner/operator consistent with Addendum 2.

C 2. Make cost-share payments to the landowner/operator after payment is requested and evidence of contractor payment by the landowner/operator has been received, and the grantee verifies proper BMP installation.

TA Number	Typed Name of Landowner/Operator	Initial Attack in the	
Transa and		Initials of Landowner/Operator	Date
	Lindsey Drought	1 AVV	1-27-209

Addendum 2

Installation Period

The cost-share recipient shall implement and maintain all best management practices listed in this Addendum, unless otherwise amended in accordance with this agreement.

			From (MM/) 08/1		To (MM/YY) 04/20				
Field #	Practice Name	Quantity	Unit	Unit Cost (\$)	Estimated Total Cost (\$)	Reimburs- ement Rate (\$/ac)	Estimated Cost-Share Amt. (\$)	Cost-Share Amt. From Other Programs* (\$)	Estimated Year to be Installed
3	Annual Small Grain Cover Crops	8	Acres	53	\$424	\$6	\$48	\$160	2019
4	**	8	14	53	\$424	u	\$48	\$160	"
5	11	11	.8	53	\$583		\$66	\$220	u
7		20	(H .)	53	\$1,060	4	\$120	\$400	
9	41	3	245	53	\$159	u u	\$18	\$60	
Grandmas	н.	18		53	\$954		\$108	\$360	#
North Pasture	3440	5	at .	53	\$265		\$30	\$100	a.
Oak Tree		18		53	\$954		\$108	\$360	
West Barn		23	4	53	\$1,219	<i>u</i>	\$138	\$460	H.
Identify Program N	James: <u>Racine County LWCD</u>			TOTALS			\$684	\$2,280	
CSA Number	Typed Name of L Lindsey I	^{andowner/} Drought	Operator				als of Landown	_I er/Operator	Date 9-27-2013

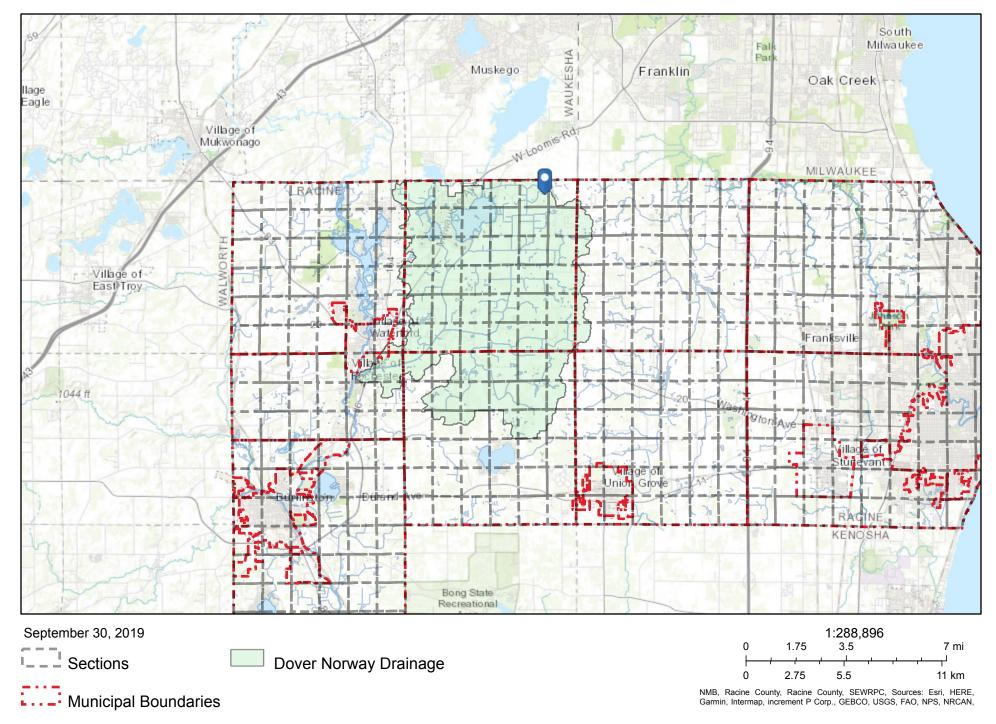
The cost-share recipient shall implement and maintain all best management practices listed in this
Addendum, unless otherwise amended in accordance with this agreement.

The cost-share reci	he cost-share recipient shall implement and maintain all best management practices listed in this dendum, unless otherwise amended in accordance with this agreement.							Installation Period			
		ce with this	agreen	nent.		From (MM/) 09/2		To (MM/YY) 04/25	Fall to Spring each year		
Field #	Practice Name	Quantity	Unit	Unit Cost (\$)	Estimated Total Cost (\$)	Reimburs- ement Rate (\$/ac)	Estimated Cost-Share Amt. (\$)	Cost-Share Amt. From Other Programs* (\$)	Estimated Year to be Installed		
3	Annual Small Grain Cover Crops	8	Асте	s 53	\$424	\$20	\$160		2019		
4	Sau -	8		53	\$424	"	\$160		"		
5	1.14	11		53	\$583	u	\$220		u		
7	(u .)	20		53	\$1,060	4	\$400				
9	14	3		53	\$159	u	\$60		u		
Grandmas	6	18		53	\$954		\$360				
North Pasture	Ű.	5		53	\$265	.0	\$100				
Oak Tree		18		53	\$954	u	\$360		u.		
West Barn	u	23		53	\$1,219	u	\$460		u		
* Identify Program N CSA Number	lames: <u>Racine County LWCD</u> Typed Name of L Lindsey D	andowner/(Operato	TOTALS	\$6,042	Initi	\$2,280 ials of Landown	er/Operator	Date 9-27-2019		

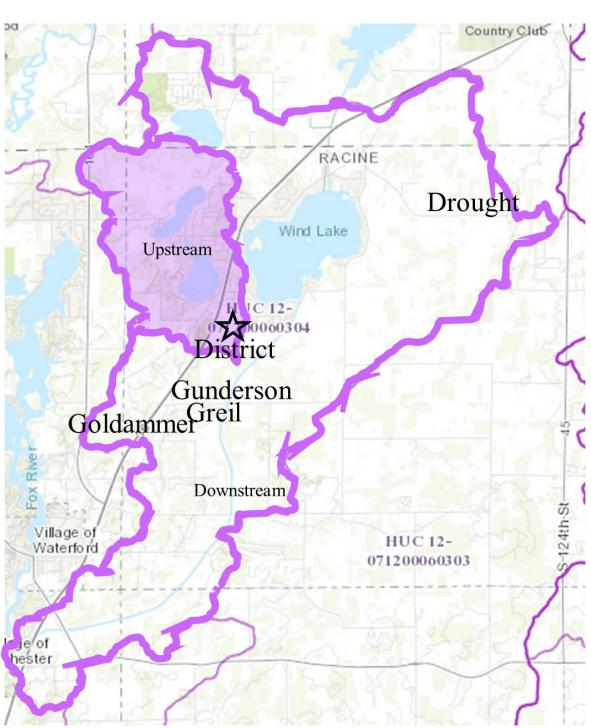
WATER QUALITY TRADE SUMMARY TABLES AND MAPS

Table 1: Phosphorus Loading to Watershed Reductions Water Quality Trading with Lindsey Drought Norway Sanitary District								
Eiald Name	Aaraa	No Cover Crop	With Cover Crop	Reduction				
Field Name	Acres	(lb P/yr)	(lb P/yr)	(lb P/yr)				
3	8	20	12	8				
4	8	53	52	1				
5	11	48	47	1				
7	20	151	147	4				
9	3	29	17	12				
Grandmas	18	84	63	21				
North Pasture	5	16	12	4				
Oak Tree	18	125	92	33				
West Barn	23	70	52	18				
Total	114	596	494	102				

ArcGIS Web Map



Esri Canada, Esri, HERE, Garmin, USGS, NGA, EPA, USDA, NPS | Racine County | NMB, Racine County | Racine County, NI, Pro-West & Associates, Inc. | Southeastern Wisconsin Regional Planning Commission, Racine County | Southeastern Wisconsin Regional Planning Commission, Racine County | NB, Racine County | NB, Racine County | NB, Racine County | NB, Racine County | Racine County | Racine County | NB, Racine County | NB, Racine County | NB, Racine County | Racine County | NB, Racine County | NB, Racine County | NB, Racine County | Southeastern Wisconsin Regional Planning Commission, Racine County | NB, Racine County | NB,



Norway Sanitary District's HUC 12 Watershed: 071200060304







- Counties
- Township/Range
- Areas contributing runoff to direct conduits to groundwater
- Nutrient prohibited areas (buffers vary by feature)
- Nutrient prohibited areas (drawn manure prohibited areas)
- Grassed waterway
- Non-eroding channel
- Ephemeral erosion channel
- Ditch
- Gully
- G Headland stacks
- 🔼 Not farmed
- Grass filter area
- Vegetated buffer
- Non-metallic mine
- Water
- Sinkhole/other karst feature
- 📉 Other
- X Soil samples
- County Defined Karst Features
- Fields
- F Drinking Well
- → Public well
- Irrigation well
- Sinkhole
- ^ℵ Non-metallic mine
- **1** Fractured bedrock at surface
- Other direct conduit
- ↓ Tile outlet

SNAPPLUS MODEL – NO COVER CROP (BASELINE CONDITION)

WQ1: P Trade Report

Reported For	Norway	Prepared for: Norway
Printed	2019-09-24	attn:Greil_10acres
Plan Completion/Update Date	2019-05-24	
SnapPlus Version 18.1 built on	2019-01-15	

C:\Users\lakucek\Desktop\Norway_190923\Norway_No Cover Crops_ LAK_190923.snapDb

The P Trade Report estimates the annual pounds of phosphorus (P) in surface runoff from cropland entering surface waters. These P loss calculations are based on a field's soil test P concentration, crops, tillage, nutrient management practices and estimates of average runoff and sheet and rill erosion for the predominant soil type. Losses from concentrated flow channel or gully erosion with a field are not included in these calculations. Field runoff losses are calculated for each year as **PTP** (lb P/field/yr). Fields are only included if there are at least 2 years of crops before the selected start year. Before using this report as part of a Water Quality Trade activity, phosphorus losses (PTP) must be converted into 'P credits' according to DNR guidance.

Questions? Please contact DNRphosphorus@wisconsin.gov

For more information go to http://dnr.wi.gov/ and type keyword: Water Quality Trading

P Trade Report				PTP
Field Name	Soil Series	Soil Symbol	Acres	2021
Drought 03	OZAUKEE	MzdB	8	20
Drought 04	OZAUKEE	MzdB	8	53
Drought 05	VARNA	VaB	11	48
Drought 07	OZAUKEE	MzdB	20	151
Drought 09	OZAUKEE	MzdB	3	29
Drought Grandmas	VARNA	VaB	18	84
Drought North Pasture HUC 12	OZAUKEE	MzdB	5	16
Drought Oak Tree	OZAUKEE	MzdB	18	125

This report was developed for Wisconsin DNR Water Quality Trading and Adaptive Management purposes and cannot be used to demonstrate compliance with NR 151 or NRCS 590 NM plan requirements.

P Trade Report				РТР
Field Name	Soil Series	Soil Symbol	Acres	2021
Drought West Barn	VARNA	VaB	23	70
Total			114	597

FM6: Soil Test Report

Reported For	Norway	Prepared for: Norway
Printed	2019-09-24	attn:Greil_10acres
Plan Completion/Update Date	2019-05-24	

SnapPlus Version 18.1 built on 2019-01-15

C:\Users\lakucek\Desktop\Norway_190923\Norway_No Cover Crops_ LAK_190923.snapDb

			Predo	minant				San	nples						in ppm		
Field Name	Subfarm	Acres	Soil Map Symbol	Soil Name	Soil Test Date	Soil Test Lab	Lab #	Rec. #	Actual #	Smpl ID	рН	ВрН	OM %	Р	К	S	CEC
Drought 03		8.1	MzdB	OZAUKEE	2018-11-02			2	3		7.0		1.8	20	67	0	11
Drought 03					2018-11-02					12	7.2	7.4	1.9	22	70	0	12
Drought 03					2018-11-02					13	6.6	6.9	1.7	23	74	0	8
Drought 03					2018-11-02					14	7.2	7.4	1.8	16	58	0	13
Drought 04		8	MzdB	OZAUKEE	2018-11-02			2	2		7.0		3.5	16	67	0	13
Drought 04					2018-11-02					15	6.9	7.4	2.2	15	46	0	13
Drought 04					2018-11-02					16	7.1	7.4	4.8	16	87	0	0
Drought 05		11.4	VaB	VARNA	2018-11-02			2	2		7.5		4.3	27	65	0	36
Drought 05					2018-11-02					5	7.4	7.4	6.0	42	72	0	36
Drought 05					2018-11-02					6	7.5	7.4	2.5	12	58	0	0
Drought 07		20.4	MzdB	OZAUKEE	2018-11-02			4	4		7.3		4	13	64	0	26
Drought 07					2018-11-02					2	7.4	7.4	2.0	14	52	0	14
Drought 07					2018-11-02					3	7.0	7.4	2.0	9	61	0	15
Drought 07					2018-11-02					4	7.1	7.4	9.0	52	93	0	52
Drought 07					2018-11-02					7	7.5	7.4	3.0	15	78	0	23
Drought 09		3.4	MzdB	OZAUKEE	2018-11-02			1	1		7.1		2.8	16	89	0	18
Drought 09					2018-11-02					1	7.1	7.4	2.8	16	89	0	18
Drought Grandmas		17.7	VaB	VARNA	2019-06-10			4	1		7.1		3.9	25	97	0	0
Drought Grandmas					2019-06-10					AVG	7.1	7.4	3.9	25	97	0	0

Norway

09/24/2019

			Predo	minant				San	nples						in ppm		
Field Name	Subfarm	Acres	Soil Map Symbol	Soil Name	Soil Test Date	Soil Test Lab	Lab #	Rec. #	Actual #	Smpl ID	рН	ВрН	OM %	Р	К	S	CEC
Drought North Pasture HUC 12		4.9	MzdB	OZAUKEE	2015-10-22			1	2		7.3		4.2	23	112	0	20
Drought North Pasture HUC 12					2015-10-22					6	7.4	7.4	4.5	29	120	0	23
Drought North Pasture HUC 12					2015-10-22					7	7.1	7.4	3.8	17	104	0	17
Drought Oak Tree		17.7	MzdB	OZAUKEE	2019-06-10			4	1		7.1		3.9	25	97	0	21
Drought Oak Tree					2019-06-10					AVG	7.1	7.4	3.9	25	97	0	21
Drought West Barn		22.5	VaB	VARNA	2015-10-22			5	5		7.0		5.5	49	176	0	19
Drought West Barn					2015-10-22					1	7.4	7.4	4.5	70	281	0	17
Drought West Barn					2015-10-22					2	6.6	7.4	4.1	40	151	0	20
Drought West Barn					2015-10-22					3	7.1	7.4	5.9	60	149	0	19
Drought West Barn					2015-10-22					4	6.7	7.4	5.3	26	121	0	20
Drought West Barn					2015-10-22					5	7.4	7.4	7.5	47	180	0	0

NM1: Narrative and Crops Report

Starting Year	2019	Prepared for:
Reported For	Norway	Norway attn:Greil_10acres
Printed	2019-09-24	
Plan Completion/Update Date:	2019-05-24	
SnapPlus Version 18.1 built on		
C:\Users\lakucek\Desktop\Norw LAK_190923.snapDb		
Farm has 9 fields totalling 114.1 acre Farm Narrative: None	s	

Annual Farm Notes:

No Annual Farm Notes

Spreader Calibration Methods: No spreader calibration rate documentation has been selected.

Narrative and Crops:

Field Name	Acres	2019	2020	2021
Drought 03	8.1	Soybeans 15-20 inch row Spring Chisel, disked 46-55 bu/acre	Corn grain Spring Chisel, disked 171-190 bu/acre	Soybeans 15-20 inch row Spring Chisel, disked 46-55 bu/acre
Drought 04	8	Corn grain Spring Chisel, disked 171-190 bu/acre	Soybeans 15-20 inch row Spring Chisel, disked 46-55 bu/acre	Winter wheat (grain +straw) Fall Chisel, disked 61-80 bu/acre
Drought 05	11.4	Corn grain Spring Chisel, disked 171-190 bu/acre	Soybeans 15-20 inch row Spring Chisel, disked 46-55 bu/acre	Winter wheat (grain +straw) Fall Chisel, disked 61-80 bu/acre

Norway

SnapPlus Narrative and Crops Report

09/24/2019

Field Name	Acres	2019	2020	2021
Drought 07	20.4	Corn grain Spring Chisel, disked 171-190 bu/acre	Soybeans 15-20 inch row Spring Chisel, disked 46-55 bu/acre	Winter wheat (grain +straw) Fall Chisel, disked 61-80 bu/acre
Drought 09	3.4	Soybeans 15-20 inch row Spring Chisel, disked 46-55 bu/acre	Winter wheat (grain +straw) Fall Chisel, disked 61-80 bu/acre	Corn grain Spring Chisel, disked 171-190 bu/acre
Drought Grandmas	17.7	Corn grain Spring Chisel, disked 171-190 bu/acre	Soybeans 15-20 inch row Spring Chisel, disked 46-55 bu/acre	Corn grain Spring Chisel, disked 171-190 bu/acre
Drought North Pasture HUC 12	4.9	Soybeans 15-20 inch row Spring Chisel, disked 46-55 bu/acre	Corn grain Spring Chisel, disked 171-190 bu/acre	Soybeans 15-20 inch row Spring Chisel, disked 46-55 bu/acre
Drought Oak Tree	ught 17.7 Corn grain Soybeans 15-20		Corn grain Spring Chisel, disked 171-190 bu/acre	
Drought West Barn	22.5	Soybeans 15-20 inch row Spring Chisel, disked 46-55 bu/acre	Corn grain Spring Chisel, disked 171-190 bu/acre	Soybeans 15-20 inch row Spring Chisel, disked 46-55 bu/acre

Summary by Crop: NOTE: Yields calculated using the midpoint of the SnapPlus yield goal range for each crop.

Crops Grouped By Category		2019	2020	2021
Corn grain	Acres	75	36	39
	bu	13,538	6,498	7,040

Norway

SnapPlus Narrative and Crops Report

09/24/2019

Crops Grouped By Category		2019	2020	2021
Soybeans 15-20 inch row	Acres	39	75	36
	bu	1,970	3,788	1,818
Winter wheat (grain	Acres		3	40
+straw)	bu		212	2,820

SNAPPLUS MODEL – WITH COVER CROP (PROPOSED CONDITION)

WQ1: P Trade Report

LAK 190610.snapDb

Reported For	Norway	Prepared fo
Printed	2019-09-24	— Norway attn:Greil_10
Plan Completion/Update Date	2019-05-24	
SnapPlus Version 18.1 built on	2019-01-15	
C:\Users\lakucek\Desktop\Norw	ay_190923\Norway_Cover Crops_	

or: 0acres

The P Trade Report estimates the annual pounds of phosphorus (P) in surface runoff from cropland entering surface waters. These P loss calculations are based on a field's soil test P concentration, crops, tillage, nutrient management practices and estimates of average runoff and sheet and rill erosion for the predominant soil type. Losses from concentrated flow channel or gully erosion with a field are not included in these calculations. Field runoff losses are calculated for each year as PTP (lb P/field/yr). Fields are only included if there are at least 2 years of crops before the selected start year. Before using this report as part of a Water Quality Trade activity, phosphorus losses (PTP) must be converted into 'P credits' according to DNR guidance.

Questions? Please contact DNRphosphorus@wisconsin.gov

For more information go to http://dnr.wi.gov/ and type keyword: Water Quality Trading

P Trade Report				PTP
Field Name	Soil Series	Soil Symbol	Acres	2021
Drought 03	OZAUKEE	MzdB	8	12
Drought 04	OZAUKEE	MzdB	8	52
Drought 05	VARNA	VaB	11	47
Drought 07	OZAUKEE	MzdB	20	147
Drought 09	OZAUKEE	MzdB	3	17
Drought Grandmas	VARNA	VaB	18	63
Drought North Pasture HUC 12	OZAUKEE	MzdB	5	12
Drought Oak Tree	OZAUKEE	MzdB	18	92

This report was developed for Wisconsin DNR Water Quality Trading and Adaptive Management purposes and cannot be used to demonstrate compliance with NR 151 or NRCS 590 NM plan requirements.

P Trade Report				РТР
Field Name	Soil Series	Soil Symbol	Acres	2021
Drought West Barn	VARNA	VaB	23	52
Total			114	493

FM6: Soil Test Report

Reported For	Norway	Prepared for: Norway
Printed	2019-09-24	attn:Greil_10acres
Plan Completion/Update Date	2019-05-24	
On an Diversity of the difference	0040 04 45	

SnapPlus Version 18.1 built on 2019-01-15

C:\Users\lakucek\Desktop\Norway_190923\Norway_Cover Crops_ LAK_190610.snapDb

			Predo	minant				Sam	ples				in ppm		
Field Name	Subfarm	Acres	Soil Map Symbol	Soil Name	Soil Test Date	Soil Test Lab	Lab Number	Rec. #	Actual #	рН	OM%	Р	к	s	CEC
Drought 03		8.1	MzdB	OZAUKEE	2018-11-02			2	3	7.0	1.8	20	67	0	11
Drought 04		8	MzdB	OZAUKEE	2018-11-02			2	2	7.0	3.5	16	67	0	13
Drought 05		11.4	VaB	VARNA	2018-11-02			2	2	7.5	4.3	27	65	0	36
Drought 07		20.4	MzdB	OZAUKEE	2018-11-02			4	4	7.3	4.0	13	64	0	26
Drought 09		3.4	MzdB	OZAUKEE	2018-11-02			1	1	7.1	2.8	16	89	0	18
Drought Grandmas		17.7	VaB	VARNA	2019-06-10			4	1	7.1	3.9	25	97	0	0
Drought North Pasture HUC 12		4.9	MzdB	OZAUKEE	2015-10-22			1	2	7.3	4.2	23	112	0	20
Drought Oak Tree		17.7	MzdB	OZAUKEE	2019-06-10			4	1	7.1	3.9	25	97	0	21
Drought West Barn		22.5	VaB	VARNA	2015-10-22			5	5	7.0	5.5	49	176	0	19

Crop Year Soil Test Needed

Field Name	Soil Test Date	2019	2020	2021	2022	2023
Drought 03	2018-11-02					Х
Drought 04	2018-11-02					Х
Drought 05	2018-11-02					Х
Drought 07	2018-11-02					Х

Norway

SnapPlus Soil Test Report

09/24/2019

Field Name	Soil Test Date	2019	2020	2021	2022	2023
Drought 09	2018-11-02					Х
Drought Grandmas	2019-06-10					
Drought North Pasture HUC 12	2015-10-22		Х			
Drought Oak Tree	2019-06-10					
Drought West Barn	2015-10-22		Х			

NM1: Narrative and Crops Report

Starting Year	2019	Prepared for:
Reported For	Norway	Norway attn:Greil_10acres
Printed	2019-09-24	
Plan Completion/Update Date:	2019-05-24	
SnapPlus Version 18.1 built on		
C:\Users\lakucek\Desktop\Norw LAK_190610.snapDb	ay_190923\Norway_Cover Crops_	
Farm has 9 fields totalling 114.1 acre Farm Narrative: None	s	

Annual Farm Notes:

No Annual Farm Notes

Spreader Calibration Methods: No spreader calibration rate documentation has been selected.

Narrative and Crops:

Field Name	Acres	2019	2020	2021
Drought 03	8.1	Soybeans to small grain cover crop Spring Chisel, no disk, cover crop disked 46-55 bu/acre	Corn grain to small grain cover crop Spring Chisel, no disk, cover crop disked 171-190 bu/acre	Soybeans to small grain cover crop Spring Chisel, no disk, cover crop disked 46-55 bu/acre
Drought 04	8	Corn grain to small grain cover crop Spring Chisel, no disk, cover crop disked 171-190 bu/acre	Soybeans to small grain cover crop Spring Chisel, no disk, cover crop disked 46-55 bu/acre	Winter wheat (grain +straw) to annual cover crop Fall Chisel, no disk , cover crop disked 61-80 bu/acre

Norway

SnapPlus Narrative and Crops Report

09/24/2019

Field Name	Acres	2019	2020	2021
Drought 05	11.4	Corn grain to small grain cover crop Spring Chisel, no disk, cover crop disked 171-190 bu/acre	Soybeans to small grain cover crop Spring Chisel, no disk, cover crop disked 46-55 bu/acre	Winter wheat (grain +straw) to annual cover crop Fall Chisel, no disk , cover crop disked 61-80 bu/acre
Drought 07	20.4	Corn grain to small grain cover crop Spring Chisel, no disk, cover crop disked 171-190 bu/acre	Soybeans to small grain cover crop Spring Chisel, no disk, cover crop disked 46-55 bu/acre	Winter wheat (grain +straw) to annual cover crop Fall Chisel, no disk , cover crop disked 61-80 bu/acre
Drought 09	3.4	Soybeans to small grain cover crop Spring Chisel, no disk, cover crop disked 46-55 bu/acre	Winter wheat (grain +straw) to annual cover crop Fall Chisel, no disk , cover crop disked 61-80 bu/acre	Corn grain to small grain cover crop Spring Chisel, no disk, cover crop disked 171-190 bu/acre
Drought Grandmas	17.7	Corn grain to small grain cover crop Spring Chisel, no disk, cover crop disked 171-190 bu/acre	Soybeans to small grain cover crop Spring Chisel, no disk, cover crop disked 46-55 bu/acre	Corn grain to small grain cover crop Spring Chisel, no disk, cover crop disked 171-190 bu/acre
Drought North Pasture HUC 12	4.9	Soybeans to small grain cover crop Spring Chisel, no disk, cover crop disked 46-55 bu/acre	Corn grain to small grain cover crop Spring Chisel, no disk, cover crop disked 171-190 bu/acre	Soybeans to small grain cover crop Spring Chisel, disked, cover crop disked 46-55 bu/acre
Drought Oak Tree	17.7	Corn grain to small grain cover crop Spring Chisel, no disk, cover crop disked 171-190 bu/acre	Soybeans to small grain cover crop Spring Chisel, no disk, cover crop disked 46-55 bu/acre	Corn grain to small grain cover crop Spring Chisel, no disk, cover crop disked 171-190 bu/acre

Norway

SnapPlus Narrative and Crops Report

09/24/2019

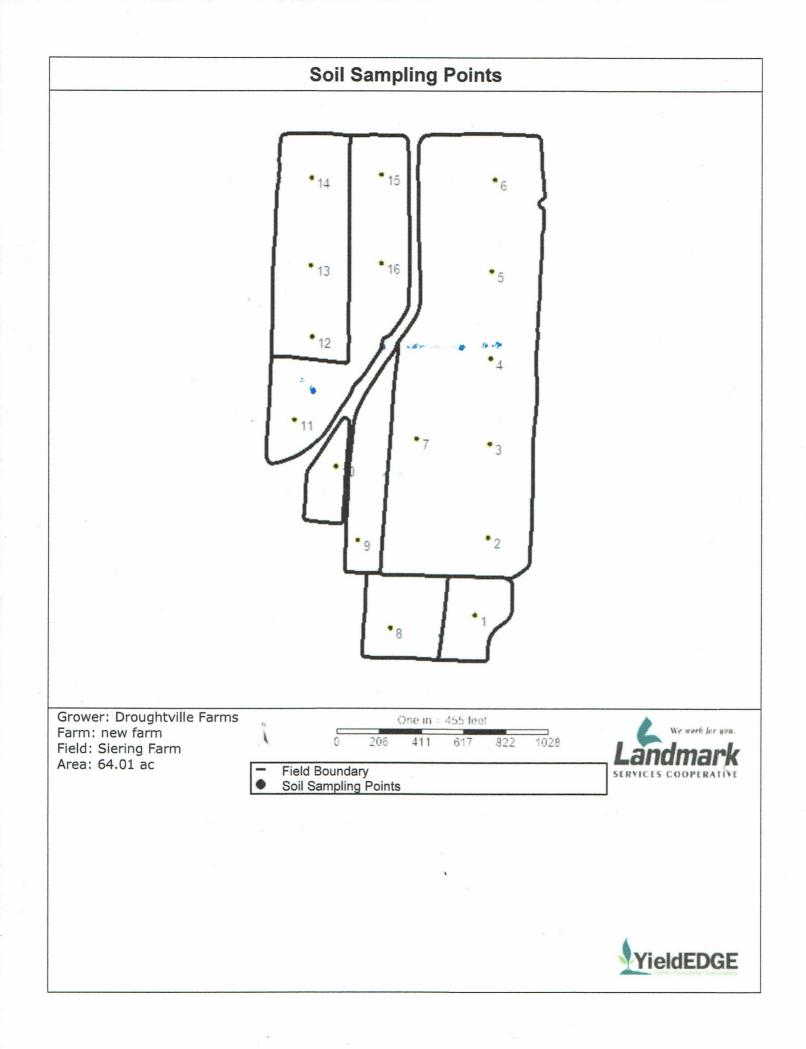
Field Name	Acres	2019	2020	2021
Drought West Barn	22.5	Soybeans to small grain cover crop Spring Chisel, disked, cover crop disked 46-55 bu/acre	Corn grain to small grain cover crop Spring Chisel, no disk, cover crop disked 171-190 bu/acre	Soybeans to small grain cover crop Spring Chisel, disked, cover crop disked 46-55 bu/acre

Summary by Crop: NOTE: Yields calculated using the midpoint of the SnapPlus yield goal range for each crop.

Crops Grouped By Category		2019	2020	2021
Corn grain to small grain cover crop	Acres	75	36	39
	bu	13,538	6,498	7,040
Soybeans to small grain cover crop	Acres	39	75	36
	bu	1,970	3,788	1,818
Winter wheat (grain +straw) to annual cover crop	Acres bu		3 212	40 2,820

RAW DATA FROM LINDSEY DROUGHT





Soil Test Results

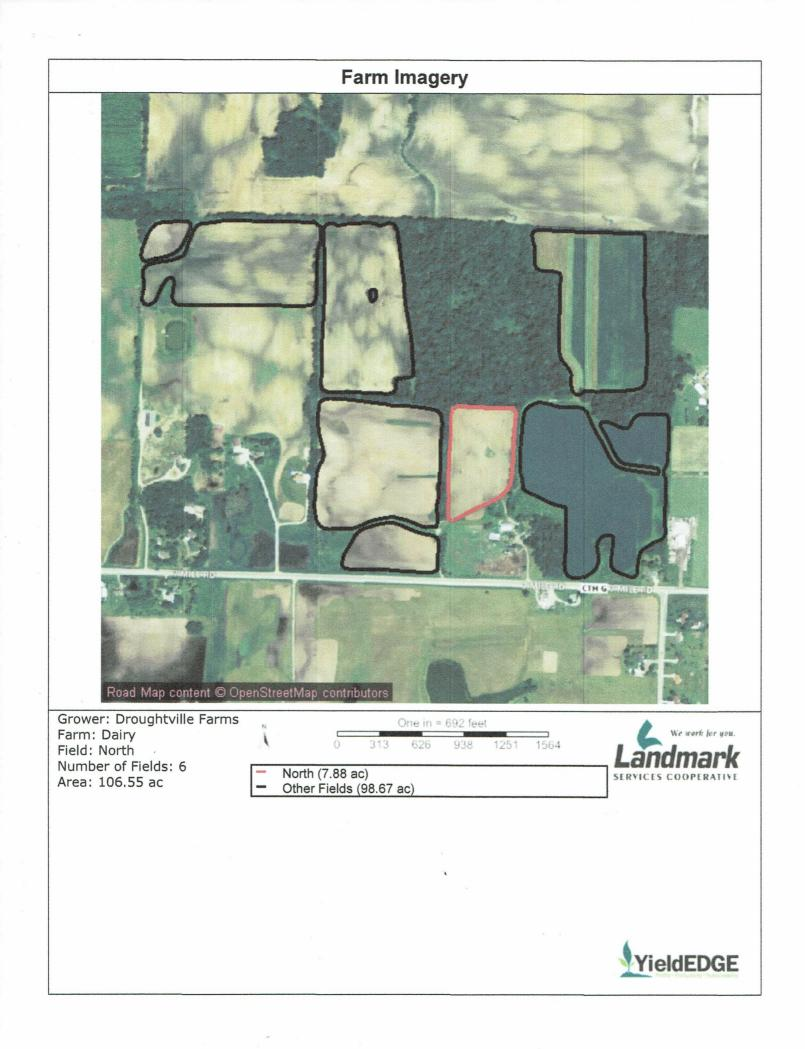
Grower: Droughtville Farms Farm: new farm Field: Siering Farm Area: 64.01 ac Lat: 42.83338°N Lon: 088.09723°W Event Date(s): 11/02/2018

Min: Max: Avg: Sample	6.6 7.5	6.9	8	46	1.7	8.4	1,118	200
Avg: Sample	7 5	C 1000 101		10	1./	0.4	1,110	306
Sample	1.5	7.4	52	93	9.0	52.2	4,626	970
	7.2	7.4	18	71	3.4	21.2	2,340	643
ID	e pH	BpH	P Bray 1	K *	OM	CEC	Са	Mg
1	7.1	7.4	16	89	2.8	18.0	1,959	645
2	7.4	7.4	14	52	2.0	13.7	1,917	509
3	7.0	7.4	9	61	2.0	14.6	1,782	519
4	7.1	7.4	52	93	9.0	52.2	4,626	970
5	7.4	7.4	42	72	6.0	35.9	3,972	950
6	7.5	7.4	12	58	2.5	22.2	2,425	717
7	7.5	7.4	15	78	3.0	22.5	2,548	759
8	7.2	7.4	15	89	4.8	26.9	3,151	849
9	7.3	7.4	8	65	3.3	18.9	2,182	626
10	7.2	7.4	9	77	3.7	23.0	2,442	715
11	6.7	7.4	12	64	2.5	13.8	1,570	492
12	7.2	7.4	22	70	1.9	11.9	1,486	439
13	6.6	6.9	23	74	1.7	8.4	1,118	306
14	7.2	7.4	16	58	1.8	12.7	1,468	433
15	6.9	7.4	15	46	2.2	12.6	1,510	500
16	7.1	7.4	16	87	4.8	32.0	3,280	861











Soil Test Results

Grower: Droughtville Farms Farm: Dairy Field: North Area: 7.88 ac Lat: 42.83203°N Lon: 088.08526°W Event Date(s): 10/22/2015

Min:	7.1	7.4	17	104	3.8	16.8	1,968	606
Max:	7.4	7.4	29	120	4.5	22.7	2,731	829
Avg:	7.2	7.4	23	112	4.2	19.8	2,349	717
Sample ID	pН	BpH	P Bray 1	К	OM	CEC	Са	Mg
6	7.4	7.4	29	120	4.5	22.7	2,731	829
7	7.1	7.4	17	104	3.8	16.8	1,968	606







Soil Test Results

Grower: Droughtville Farms Farm: Dairy Field: West Barn Area: 23.14 ac Lat: 42.83155°N Lon: 088.08813°W Event Date(s): 10/22/2015

Min:	6.6	7.4	26	121	4.1	17.0	1,916	664	
Max:	7.4	7.4	70	281	7.5	30.5	3,763	1,123	
Avg:	7.0	7.4	48	176	5.5	21.5	2,553	828	
Sample ID	pН	BpH	P Bray 1	К	ОМ	CEC	Са	Mg	
1	7.4	7.4	70	281	4.5	17.0	1,916	664	
2	6.6	7.4	40	151	4.1	20.3	2,210	692	
3	7.1	7.4	60	149	5.9	19.2	2,370	745	
4	6.7	7.4	26	121	5.3	20.3	2,505	918	
5	7.4	7.4	47	180	7.5	30.5	3,763	1,123	





BMP TECHNICAL STANDARD NATURAL RESOURCES CONSERVATION SERVICE (NRCS)

NATURAL RESOURCES CONSERVATION SERVICE CONSERVATION PRACTICE STANDARD

COVER CROP

(Ac.)

CODE 340

DEFINITION

Grasses, legumes, and forbs planted for seasonal vegetative cover.

PURPOSE

This practice is applied to support one or more of the following purposes:

- Reduce erosion from wind and water.
- Maintain or increase soil health and organic matter content.
- Reduce water quality degradation by utilizing excessive soil nutrients.
- Suppress excessive weed pressures and break pest cycles.
- Improve soil moisture use efficiency.
- Minimize soil compaction.

CONDITIONS WHERE PRACTICE APPLIES

All lands requiring seasonal vegetative cover for natural resource protection or improvement.

CRITERIA

General Criteria Applicable to All Purposes

Plant species, seedbed preparation, seeding rates, seeding dates, seeding depths, fertility requirements, and planting methods will be consistent with applicable local criteria and soil/site conditions.

Select species that are compatible with other components of the cropping system.

Ensure herbicides used with crops are compatible with cover crop selections and purpose(s).

Cover crops may be established between

successive production crops, or companionplanted or relay-planted into production crops. Select species and planting dates that will not compete with the production crop yield or harvest.

Do not burn cover crop residue.

Determine the method and timing of termination to meet the grower's objective and the current NRCS Cover Crop Termination Guidelines.

When a cover crop will be grazed or hayed ensure the planned management will not compromise the selected conservation purpose(s).

Do not harvest cover crops for seed.

If the specific rhizobium bacteria for the selected legume are not present in the soil, treat the seed with the appropriate inoculum at the time of planting.

Additional Criteria to Reduce Erosion from Wind and Water

Time the cover crop establishment in conjunction with other practices to adequately protect the soil during the critical erosion period(s).

Select cover crops that will have the physical characteristics necessary to provide adequate erosion protection.

Use the current erosion prediction technology to determine the amount of surface and/or canopy cover needed from the cover crop to achieve the erosion objective.

Additional Criteria to Maintain or Increase Soil Health and Organic Matter Content

Cover crop species will be selected on the basis of producing higher volumes of organic material and root mass to maintain or increase soil

Conservation practice standards are reviewed periodically and updated if needed. To obtain the current version of this standard, contact your Natural Resources Conservation Service State Office or visit the Field Office Technical Guide. organic matter.

The planned crop rotation including the cover crop and associated management activities will score a Soil Conditioning Index (SCI) value > 0, as determined using the current approved NRCS Soil Conditioning Index (SCI) procedure, with appropriate adjustments for additions to and or subtractions from plant biomass.

The cover crop shall be planted as early as possible and be terminated as late as practical for the producer's cropping system to maximize plant biomass production, considering crop insurance criteria, the time needed to prepare the field for planting the next crop, and soil moisture depletion.

Additional Criteria Reduce Water Quality Degradation by Utilizing Excessive Soil Nutrients

Establish cover crops as soon as practical prior to or after harvest of the production crop. (i.e. before or after harvest)

Select cover crop species for their ability to effectively utilize nutrients.

Terminate the cover crop as late as practical to maximize plant biomass production and nutrient uptake. Practical considerations for termination date may include crop insurance criteria, the amount of time needed to prepare the field for planting the next crop, weather conditions, and cover crop effects on soil moisture and nutrient availability to the following crop.

If the cover crop will be harvested for feed (hay/balage/etc.), choose species that are suitable for the planned livestock, and capable of removing the excess nutrients present.

Additional Criteria to Suppress Excessive Weed Pressures and Break Pest Cycles

Select cover crop species for their life cycles, growth habits, and other biological, chemical and or physical characteristics to provide one or more of the following:

- To suppress weeds, or compete with weeds.
- Break pest life cycles or suppress of plant pests or pathogens.
- Provide food or habitat for natural enemies of pests.
- Release compounds such as glucosinolates that suppress soil borne pathogens or pests.

Select cover crop species that do not harbor pests or diseases of subsequent crops in the rotation.

Additional Criteria to Improve Soil Moisture Use Efficiency

In areas of limited soil moisture, terminate growth of the cover crop sufficiently early to conserve soil moisture for the subsequent crop. Cover crops established for moisture conservation shall be left on the soil surface.

In areas of potential excess soil moisture, allow the cover crop to grow as long as possible to maximize soil moisture removal.

Additional Criteria to Minimize Soil Compaction

Select cover crop species that have the ability to root deeply and the capacity to penetrate or prevent compacted layers.

CONSIDERATIONS

Plant cover crops in a timely matter and when there is adequate moisture to establish a good stand.

When applicable, ensure cover crops are managed and are compatible with the client's crop insurance criteria.

Maintain an actively growing cover crop as late as feasible to maximize plant growth, allowing time to prepare the field for the next crop and to optimize soil moisture.

Select cover crops that are compatible with the production system, well adapted to the region's

climate and soils, and resistant to prevalent pests, weeds, and diseases. Avoid cover crop species that harbor or carry over potentially damaging diseases or insects.

Cover crops may be used to improve site conditions for establishment of perennial species.

When cover crops are used for grazing, select species that will have desired forage traits, be palatable to livestock, and not interfere with the production of the subsequent crop.

Use plant species that enhance forage opportunities for pollinators by using diverse legumes and other forbs.

Cover crops may be selected to provide food or habitat for natural enemies of production crop pests.

Cover crops residues should be left on the soil surface to maximize allelopathic (chemical) and mulching (physical) effects.

Seed a higher density cover crop stand to promote rapid canopy closure and greater weed suppression. Increased seeding rates (1.5 to 2 times normal) can improve weedcompetitiveness.

Cover crops may be selected that release biofumigation compounds that inhibit soil-borne plant pests and pathogens.

Species can be selected to serve as trap crops to divert pests from production crops.

Select a mixture of two or more cover crop species from different plant families to achieve one or more of the following: (1) species mix with different maturity dates, (2) attract beneficial insects, (3) attract pollinators, (4) increase soil biological diversity, (5) serve as a trap crop for insect pests, or (6) provide food and cover for wildlife habitat management.

Plant legumes or mixtures of legumes with grasses, crucifers, and/or other forbs to achieve biological nitrogen fixation. Select cover crop species or mixture, and timing and method of termination that will maximize efficiency of nitrogen utilization by the following crop, considering soil type and conditions, season and weather conditions, cropping system, C:N ratio of the cover crop at termination, and anticipated nitrogen needs of the subsequent crop. Use LGU- recommended nitrogen credits from the legume and reduce nitrogen applications to the subsequent crop accordingly. "If the specific rhizobium bacteria for the selected legume are not present in the soil, treat the seed with the appropriate inoculum at the time of planting.

Time the termination of cover crops to meet nutrient release goals. Termination at early vegetative stages may cause a more rapid release compared to termination at a more mature stage.

Both residue decomposition rates and soil fertility can affect nutrient availability following termination of cover crops

Allelopathic effects to the subsequent crop should be evaluated when selecting the appropriate cover crop.

Legumes add the most plant-available N if terminated when about 30% of the crop is in bloom.

Additional Considerations to Reduce Erosion by Wind or Water

To reduce erosion, best results are achieved when the combined canopy and surface residue cover attains 90 percent or greater during the period of potentially erosive wind or rainfall.

Additional Considerations to Reduce Water Quality Degradation by Utilizing Excessive Soil Nutrients

Use deep-rooted species to maximize nutrient recovery.

When appropriate for the crop production system, mowing certain grass cover crops (e.g., sorghum-sudangrass, pearl millet) prior to heading and allowing the cover crop to regrow can enhance rooting depth and density, thereby increasing their subsoiling and nutrient-recycling efficacy.

Additional Considerations to Increase Soil Health and Organic Matter Content

Increase the diversity of cover crops (e.g., mixtures of several plant species) to promote a wider diversity of soil organisms, and thereby promote increased soil organic matter.

Plant legumes or mixtures of legumes with grasses, crucifers, and/or other forbs to provide nitrogen through biological nitrogen fixation.

Legumes add the most plant-available N if terminated when about 30% of the crop is in bloom.

PLANS AND SPECIFICATIONS

Prepare plans and specifications for each field or treatment unit according to the planning criteria and operation and maintenance requirements of this standard. Specifications shall describe the requirements to apply the practice to achieve the intended purpose for the practice site. Plans for the establishment of cover crops shall, as a minimum, include the following specification components in an approved Cover Crop, 340, Implementation Requirements document:

- Field number and acres
- Species of plant(s) to be established.
- Seeding rates.
- Seeding dates.
- Establishment procedure.
- Rates, timing, and forms of nutrient application (if needed).
- Dates and method to terminate the cover crop.
- Other information pertinent to establishing and managing the cover crop e.g., if haying or grazing is planned specify the planned management for haying or grazing.

OPERATION AND MAINTENANCE

Evaluate the cover crop to determine if the cover crop is meeting the planned purpose(s). If the cover crop is not meeting the purpose(s) adjust

the management, change the species of cover crop, or choose a different technology.

REFERENCES

A. Clark (ed.). 2007. Managing cover crops profitably. 3rd ed. Sustainable Agriculture Network Handbook Series; bk 9.

Hargrove, W.L., ed. Cover crops for clean water. SWCS, 1991.

Magdoff, F. and H. van Es. Cover Crops. 2000. p. 87-96 *In* Building soils for better crops. 2nd ed. Sustainable Agriculture Network Handbook Series; bk 4. National Agriculture Library. Beltsville, MD.

Reeves, D.W. 1994. Cover crops and erosion. p. 125-172 *In* J.L. Hatfield and B.A. Stewart (eds.) Crops Residue Management. CRC Press, Boca Raton, FL.

NRCS Cover Crop Termination Guidelines: <u>http://www.nrcs.usda.gov/wps/portal/nrcs/detail/</u> national/climatechange/?cid=stelprdb1077238

Revised Universal Soil Loss Equation Version 2 (RUSLE2) website:

<u>http://www.nrcs.usda.gov/wps/portal/nrcs/main/</u>national/technical/tools/rusle2/_

Wind Erosion Prediction System (WEPS) website:

.http://www.nrcs.usda.gov/wps/portal/nrcs/main/ national/technical/tools/weps/

USDA, Natural Resources Conservation Service, National Agronomy Manual, 4th Edition, Feb. 2011. Website: <u>http://directives.sc.egov.usda.gov/</u> Under Manuals and Title 190.

NRCS NHCP September 2014

WATER QUALITY TRADING CHECKLIST

State of Wisconsin Department of Natural Resources 101 South Webster Street Madison WI 53707-7921 dnr.wi.gov

Notice: Pursuant to s. 283,84, Wis. Stats., this form must be completed by any WPDES permittee that intends to pursue pollutant trading as a method of complying with a permit limitation. Failure to complete this form would not result in penalties. Personal information collected will be used for administrative purposes and may be provided to requesters to the extent required by Wisconsin's Open Records Law (ss. 19,31 - 19,39, Wis. Stats.).

Applicant Inf	ormation			6 8 - P		1	
Permittee Nar	ne		Permit Number			Facility Site Num	ber
Town of Nor	way Sanitary Distri	ct No. 1	WI-0031470-07-1				
Facility Addres	SS				City		State ZIP Code
6801 Milwa	ikee Ave				Wind	Lake	WI 53185
Project Conta	ct Name (if applicable)	Address			City		State ZIP Code
Project Name		-			1		
Annual Cove	er Crops						
Receiving Wa	ter Name	Paramete	er(s) being traded		H	UC 12(s)	
Wind Lake C	Canal	Phospho	rus		0	71200060304	
Credit Gener	ator Information	i n in		in dae f		ita di kata	
apply):	credit generators in a	Perr	mitted Discharge (non mitted MS4 mitted CAFO HUC 12 than the applie	cant? () Yes	Agri	an nonpoint source icultural nonpoint s er - Specify: 12:	5
				No			
Are any of the	credit generators dow	nstream c	f the applicant?	 Yes No 	S		
	xchange be used to fa			No	s (include	e description and con	ntact information in WQT plan)
	t Trades (Traditiona						
requirements?	e point source credit g	enerators	identified in this section	on in compliar	ice with	their WDPES perr	mit () Yes
requirements							○ No
Discharge Type	Permit Number	Name		Contact In	formatio	n Tra	ade Agreement Number
 Traditional MS4 CAFO 							
 Traditional MS4 CAFO 							
 ○ Traditional ○ MS4 ○ CAFO 							
 Traditional MS4 CAFO 							
 Traditional MS4 CAFO 							

Water Quality Trading Checklist Form 3400-208 (1/14) Page 2 of 3

Point to Point Trades Does plan have a narra		Industrial, MS4, CAFO) co	nt.	Plan Section
	e and existing treatment in	⊖ Yes ⊖ No		
b. Amount of credit bein	g generated	⊖ Yes ⊖ No		
c. Timeline for credits a	nd agreements		⊖ Yes ⊖ No	
d. Method for quantifyin	g credits		⊖ Yes ⊖ No	
e. Tracking and verification	tion procedures		⊖ Yes ⊖ No	
f. Location of credit gen	erator in proximity to receiv	ving water and credit user	⊖ Yes ⊖ No	
g. Other:			⊖ Yes ⊖ No	
Point to Nonpoint Tra Discharge Type	des (Non-Permitted Urba Practices Used to	an, Agricultural, Other) Method of Quantification	Trade Agreement	Have the practice(s) been
	Generate Credits		Number	formally registered?
 Urban NPS Agricultural NPS Other 	Annual Cover Crops	SnapPlus	WQT-2020-0002	Yes No Only in part
O Urban NPS Agricultural NPS O Other				 ○ Yes ○ No ○ Only in part
 Urban NPS Agricultural NPS Other 				 ○ Yes ○ No ○ Only in part
OUrban NPS Agricultural NPS Other				 ○ Yes ○ No ○ Only in part
O Urban NPS Agricultural NPS O Other			-	 ○ Yes ○ No ○ Only in part
O Urban NPS Agricultural NPS O Other				 ◯ Yes ◯ No ◯ Only in part
O Urban NPS Agricultural NPS O Other				 ○ Yes ○ No ○ Only in part
O Urban NPS Agricultural NPS O Other				 ○ Yes ○ No ○ Only in part
Does plan have a narra	tive that describes:			Plan Section
a. Description of existin	g land uses		● Yes 🔵 No	pp. 3, 26
b. Management practice	es used to generate credits	3	● Yes ○ No	pp. 3, 34
c, Amount of credit bein	g generated		● Yes 🔵 No	pp. 3-4, 16
d. Description of applica	able trade ratio per agreem	ent/management practice	● Yes 🔿 No	p. 4
e. Location where credi	ts will be generated		Yes O No	pp. 3, 18-19
f, Timeline for credits an	nd agreements		● Yes ○ No	pp. 3, 5, 14
g. Method for quantifyin	ig credits		Yes O No	pp. 3, 22, 30

Water Quality Trading Checklist

Form 3400-208 (1/14) Page 3 of 3

Does plan have a narrative that describes;			Plan Section
h. Tracking procedures	Yes	⊖ No	pp. 3, 13
i. Conditions under which the management practices may be inspected	• Yes	() No	p. 13
j. Reporting requirements should the management practice fail	() Yes	No	
k. Operation and maintenance plan for each management practice	• Yes	O No	pp. 3, 47
I. Location of credit generator in proximity to receiving water and credit user	 Yes 	⊖ No	p. 18
m. Practice registration documents, if available	Yes	O No	p. 8
n. History of project site(s)	• Yes	⊖ No	p. 3
o. Other:	() Yes	O No	

The preparer certifies all of the following:

I am familiar with the specifications submitted for this application, and I believe all applicable items in this checklist have been addressed.

- I have completed this document to the best of my knowledge and have not excluded pertinent information.
- · I certify that the information in this document is true to the best of my knowledge.

Signature of Preparer	Date Signed
Lip A. Kneck	14 Jan 2020
Authorized Representative Signature	والمراجع والمراجع المتحد والمعاد التوهون

I certify under penalty of law that this document and all attachments were prepared under my direction or supervision. Based on my inquiry of those persons directly responsible for gathering and entering the information, the information is, to the best of my knowledge and belief, accurate and complete. I am aware that there are significant penalties for submitting false information, including the possibility of fine and imprisonment for knowing violations.

Signature of Authorized Representative	Date Signed
	1/19/2020