

Wisconsin Department of Natural Resources Tier 3 Management Plan

Property Name: Uhrenholdt Memorial Demonstration Forest

Property Designation or Type: Demonstration Forest

DNR Property Code Number: 6970 **Forestry Property Code:** 5802

Property Location-County: Sawyer County

Real Estate:

Fee acres owned: 123.39

Easement acres owned: none

NRB approved acreage goal (land records): UNKNOWN

<u>Maps</u>

1. Ownership Boundary with State Locator

2. Access: Parking, Trails and Road Systems

3. Topographic Map

4. WisFIRS Cover Type Boundaries

Property Manager: James Kujala

Address 1: 10220 State Road 27
Address 2: DNR Service Center
City, State, Zip: Hayward, WI 54843
Office Phone: 715-634-9658 ext. 3502



Approved by Natural Resources Board: Date: Oct. 29, 2014

A. Regional and Property Assessment

1.Landscape and Regional Context

The Uhrenholdt Memorial Demonstration Forest is located primarily within the Northwest Sands Ecological Landscape, although the southern portion of the property crosses into the North Central Forest. The property is within the Upper Namekagon River watershed. The local landscape is almost entirely forested, with relatively minor amounts of agriculture present, including a nearby cranberry operation to the north.

2.Ownership and Adjacent Land Uses

The Uhrenholdt Memorial Demonstration Forest is located near Seeley, Wisconsin in Sawyer County, less than 1/8 mile from U.S. Highway 63. County Highway OO bisects the Uhrenholdt Forest, and a town road, Old Highway OO, borders the forest on a portion of its' southeastern side. A town road, Valley Road, borders the property on its northeastern side.

Adjacent ownership includes the Sawyer County Forest (Seeley Hills Block) on the south boundary, and many small privately owned parcels (developed and undeveloped) surrounding the rest of the property, including the Vortanz Sawmill on the western boundary. Although it is not immediately adjacent, the Namekagon River, part of the St. Croix National Scenic Riverway, is less than ¼ mile away to the west.

3. General Property Description and Management History and Use

Located in the Namekagon River valley, much of the Uhrenholdt Memorial Demonstration Forest is dominated by flat topography with sandy and sandy loam soils, primarily supporting red and white pine, and aspen forest types. The south end of the property includes land that rises in elevation and climbs to the Seeley Hills, and this part of the property includes a red oak forest type with slightly more fertile soils. There are wetland areas within the Uhrenholdt, comprised of tamarack and black spruce timber types, as well as non-forested tag alder and lowland grass types. There are not any navigable streams, lakes, or ponds located on the property.

DNR records indicate that the Uhrenholdt Memorial Demonstration Forest was acquired by the State of Wisconsin in several steps beginning in 1947 with a purchase of 104 acres from Jens Uhrenholdt, a local farmer, logger, and son of Soren and Kristine. Jens Uhrenholdt sold an additional 3.5 acres to the state in 1969. In 1974 two additional purchases were made from William Flavell and Edward Cody totaling approximately 15 acres, completing the current ownership and boundaries of the Uhrenholdt Forest.

Soren and Kristine Uhrenholdt established a family farm in the Namekagon River valley in 1900. As with many farmers, logging and caring for the land played a large role in the family's survival. After World War II, the children of Soren and Kristine desired to create a

memorial forest as a sanctuary for the memory of their parents, as well as for son Andrew and grandson Curtis, who were lost in World Wars I and II respectively. In 1947 a large memorial stone was engraved with an inscription in memory of these 4 family members, and placed in the forest by the Wisconsin Conservation Department on the north side of Highway OO.

Records indicate the old growth stand of white pine located *north of Highway OO* where the memorial stone was placed has been unmanaged or passively managed, with the primary objective of leaving this area as a "memorial sanctuary" to Soren, Kristine, Andrew, and Curtis. This unmanaged white pine stand has also been used as an educational comparison to the managed part of the Demonstration Forest located south of the highway, and those managed areas on the north side of the highway surrounding the old growth stand. The portion of the property located *south of Highway OO* has a long history of active forest management, with the purpose of demonstrating sustainable forest management techniques.

4.Land Management Cover Types

See attachments from WisFIRS.

5. Endangered, Threatened, Special Concern Species or Habitats, and Wildlife Species of Greatest Conservation Need

The NHI database lists Northern Wet Forest and Northern Mesic Forest as occurring on the Uhrenholdt Demonstration Forest. The NHI database does not list any wildlife or plant species as occurring on the property, but comprehensive surveys have not taken place.

6.Invasive Species

An invasive species survey has not been completed for the property. A survey is planned to be completed in the summer of 2014.

7.Cultural and Archaeological Features

A search of the state database for cultural and archeological features indicates that a burial site is located within the Uhrenholdt Memorial Demonstration Forest. This area must be protected against any unauthorized disturbance by WI stats 157.70.

Within the defined burial site area:

- Any ground disturbing activities such as stump pulling and road construction will be prohibited.
- Harvesting should be restricted to be done only on <u>well</u>-frozen ground, ideally with snow cover, to minimize soil disturbance.
- All other vehicle use within burial site area will be prohibited year round.

8. Public Uses and Infrastructure

- A small parking area is located on the south side of Highway OO. There is a sign located at the parking area.
- Recreational users include walkers, hikers, runners, bikers, cross country skiers, hunters and snowmobilers.
- The Seeley Lions Club hosts an annual children's fat tire bike event that utilizes a portion of the trail system.
- A short stretch of snowmobile trail crosses the property on the north side of Hwy OO on its' western edge. Sawyer County currently has an approved DNR Snowmobile Use Permit to use and manage this very short section of trail in the winter.
- A simple weather resistant pamphlet holder contains a map and information about the
 educational foot/walking path and the stands of timber along the path. The walking
 paths include several wooden walkways that pass through wetlands. These wooden
 walkways were built in the 1970s and 1980s.
- Service roads, which are better described as "woods roads", are present and open for
 foot and bike travel, as well as cross country skiing, but are normally gated and closed
 to motorized travel except when needed for working staff and contractors, or for special
 public events.
- A gated forest road allows access to a block of the Sawyer County Forest to the south, but the hill leading from the Demonstration Forest to the County Forest is so steep it is not practical to use it for timber hauling purposes.

9.Refuges and other Closed Areas

There are not any areas on the property that are closed to the public. Access roads within the property are normally gated and closed to vehicle access. These access roads are occasionally opened for organized public recreation events or for work access by staff or contractors.

10.Administrative Facilities

• There are not any administrative facilities located on the property.

Significant Property Management Issues, Trends and Needs:

Robert Olson, son of famous writer and outdoorsman Sigurd Olson and his wife Elizabeth Olson, and grandson of Soren and Kristine Uhrenholdt, currently lives on the original Uhrenholdt homestead that is adjacent to the Uhrenholdt Demonstration Memorial Forest. Mr. Olson has been actively involved in the development of this plan by providing a history of the property and his family's ideas for future management. His comments have primarily focused on the past and future management of the area of the property located north of Highway OO.

In the area of the Demonstration Forest north of Highway OO, Mr. Olson has requested the area be managed primarily as a "Memorial", or area of "sanctuary", as was originally proposed and practiced since 1947. He did state that his extended family's current wishes for

management of this area would include:

- maintenance of the parking area and trail system, as well as the main sign, and;
- the felling and removal of dead and dying timber, and the removal of fallen timber, and;
- the forest "be kept open to the public for educational, spiritual, aesthetic, historic, and scientific purposes."

In essence, Mr. Olson indicated that some management could take place in the memorial area, but that management primarily be done to provide a clean and safe forest for the public to walk and reflect in.

The following activities would need to be completed on the north side of Highway OO to fulfill Mr. Olson's requests:

- addition of signage on north side of Highway OO
- trail system improvements including clearing downed trees, and brushing
- felling and removal of standing dead trees
- removal of fallen trees
- maintenance/improvement to boardwalk over wetland

The following activities are recommended to be completed on the south side of Highway OO:

- gating and gate replacement
- signing
- boardwalk maintenance/improvement
- continued brushing and mowing of current trail system.
- parking lot improvement.

B. Property Purpose and Goals Management Objectives and Prescriptions

1. Property Purpose and Goals

Originally named "Timber Harvest Demonstration Forests", these areas were established in the 1940's to demonstrate growing timber and woodlot management to farmers. Over the years, the emphasis changed to include total ecosystem management and education. In 1990, the tracts were renamed "Stewardship Demonstration Forests" (SDF) to reflect their use to educate the general public about managing land for multiple benefits.

The present purpose of the Stewardship Demonstration Forests is to demonstrate sustainable forest management and responsible stewardship while also using these lands as educational tools for students, professional foresters and non-industrial private forest landowners. The forests provide an opportunity to demonstrate active timber management and sustainable forest management. While growth and yield records are no longer maintained on a regular basis, most of the tracts do have good historical information that may be useful in research, and the lands are open for potential "new" research opportunities.

2. Current and Planned Land Management Objectives and Prescriptions Use table below if desired **OR** narrative to describe objectives / prescriptions

Cover Types	Total Acres	Management Objectives	Management Practices	Management Issues and Constraints
Aspen	10	Maintain in aspen timber type.	Coppice regeneration harvests	None
Red Pine	14	Maintain as red pine timber type	Periodic thinnings with clearcutting at rotation	None
Oak	15	Maintain as oak type but assess possibilities for partial conversion to white pine at rotation	Intermediate thinnings with even-age rotation method	None
White Pine	57	Managed Area: Maintain as white pine in managed area. Implement practices to regenerate white pine. Unmanaged Old	Managed Area: Periodic thinnings with clearcut at rotation age. Unmanaged	Management of old growth stand on north side of Hwy OO will be restricted to

		Growth Area: Allow natural processes to determine future timber composition.	Area: Active management is not planned at this time.	clean up of dead trees from trail system.
Black Spruce	13	Maintain as black spruce timber type.	Some of spruce was planted on upland and used as a seed nursery.	Water Quality BMP use required in wetland areas
Tamarack	7	Maintain as tamarack timber type.	Part of stand has previously served as a seed nursery.	Water Quality BMP use required in wetland areas
Lowland Grass	1	Allow natural ecological process to determine future type.	No active management planned.	None
Lowland Brush - Alder	4	Protect and release experimental planting of wet/fenced area. In other areas allow natural ecological processes to determine future type.	Monitor/measure results of experimental planting of tamarack, spruce, white pine.	None

Current and Planned Facilities or Infrastructure

Type of Facility	Total (number/length)	Management Activities	Management Issues and Constraints
Roads - public	none	n/a	n/a
Roads – non- public	More than 2 miles	These roads were originally constructed for forest management activities such as logging, and now serve a dual purpose of interpretive and recreational trails	These roads/trails will continue to be needed for periodic logging activities. Interaction with recreational user groups before and during logging activities will help reduce conflicts.
Parking lots	One parking lot on the south side of Hwy OO with room for approximately 6 vehicles.	An additional parking area, if built on the north side of Hwy OO, would likely encourage more visits to the old growth and memorial stone.	Since reconstruction of Co. Hwy OO, the approach to the parking area needs to be lifted adjacent to the Hwy.
Boat landings	none	n/a	n/a
Designated trails	2.75 miles of trails, including 4 board walks with a total length of 715 feet.	Trails include sign posts with a self-guided interpretive brochure. Four board walks cross wetlands.	The trails on the north side of Hwy. OO need trees removed, brushing, and mowing. All trails need some sign replacement or maintenance.
Managed, non- designated trails	Cross country ski trails. Snowshoeing and winter fat bike trails.	Interpretive trails on the south side of Hwy OO have been "unofficially" mowed and then groomed in winter for ski trails, snowshoeing, and biking by local ski club.	These uses are very compatible with the property goals. Formal agreements with partners/user groups doing trail maintenance will be needed in the future to continue to allow these management activities.
Dikes, ditches	none	n/a	n/a
Dams	none	n/a	n/a
Other	"Memorial". A rock with approximate dimensions	A large Memorial stone, etched with a dedication in memorium to 4 Uhrenholdt family members in 1947	The rock currently has lichens and mold growing on it due to age and its location in a dark, damp

4'x3'x3'	and placed adjacent to the	forest understory. Also, it
	trail system on the north	is located just far enough
	side of Hwy OO.	off the highway that it is
	-	not readily apparent to
		visitors that it is there. A
		sign indicating its presence
		and a cleaning of the
		stone's surface is
		recommended.

Other On-going Management Activities (add additional items as necessary)

	Current Management Actions	Management Issues and Constraints
Project Boundary Modification	None	None
Invasive exotic species	None known. Survey planned for summer 2014.	None at this time.
Endangered, Threatened, Special Concern Species or Habitats, and Wildlife Species of Greatest Conservation Need	Search of Natural Heritage Inventory database shows 2 forest communities, a special concern mussel, and a threatened reptile within the 1 mile buffer area.	None of these NHI hits are known to exist or have suitable habitat within the Uhrenholdt Forest.
Cultural and Archeological Resources	Archeological records indicate a burial site may be located on the south and west side of the property.	Future ground disturbing activities prohibited in the designated area.

SUMMARY OF PUBLIC INVOLVEMENT ACTIVITIES FOR THIS PLAN AND COMMENTS RECEIVED

Gordon Christians, Retired DNR Forester and assigned Uhrenholdt property manager for more than 30 years. (1980-2012)

Robert Olson, local resident, grandson of original owners and homesteaders Soren and Kristine Uhrenholdt

Terry Penman, volunteer and Seeley Lions Club member

On May 20, 2014, a 21-day public review period for revision of Stewardship Demonstration Forest property management plans was publicly noticed statewide. Publics and partners were informed by way of a statewide press release and an email distribution to subscribers of 'eGov', a statewide government delivery system.


A comprehensive DNR web page was developed for Stewardship Demonstration Forests to describe their history and purpose, and to identify individual properties and locations. Draft management plans were posted on the website for public viewing.

The public was invited to respond by on-line electronic comment form, paper comment forms and email. Consultation occurred for Stewardship Demonstration Forests located within the tribal ceded territory.

No comments were received by the public.

Uhrenholdt Memorial Demonstration Forest Sawyer County Wisconsin

Sawyer County, Wisconsin State Hwy 63 Seeley Co Hwy OO Uhrenholdt Memorial **Demonstration Forest** Old Hwy OO




Legend

Uhrenholdt Memorial Demonstration Forest

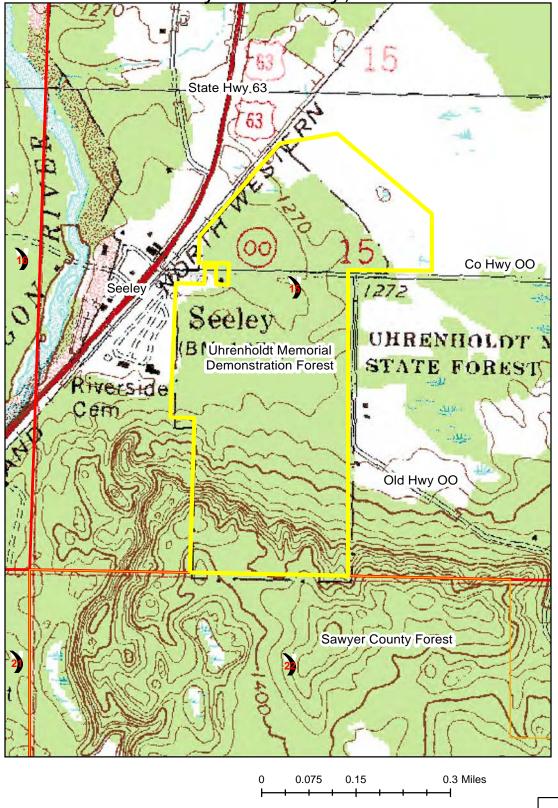
Sawyer County Forest

County Forest

Sections



Uhrenholdt Memorial Demonstration Forest Sawyer County, Wisconsin



Legend

Uhrenholdt Memorial Demonstration Forest

County Forest

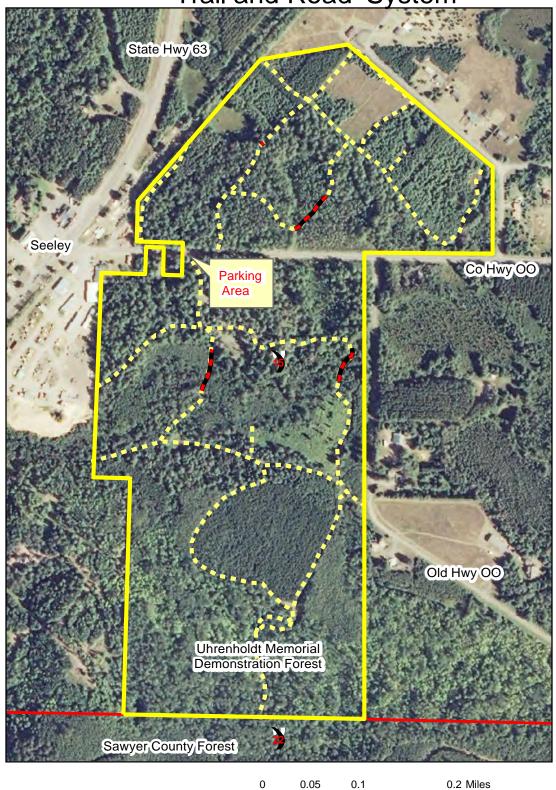
Sections

Date Saved: 05/09/2014 8:41:00 AM



Uhrenholdt Memorial Demonstration Forest

Trail and Road System



Legend



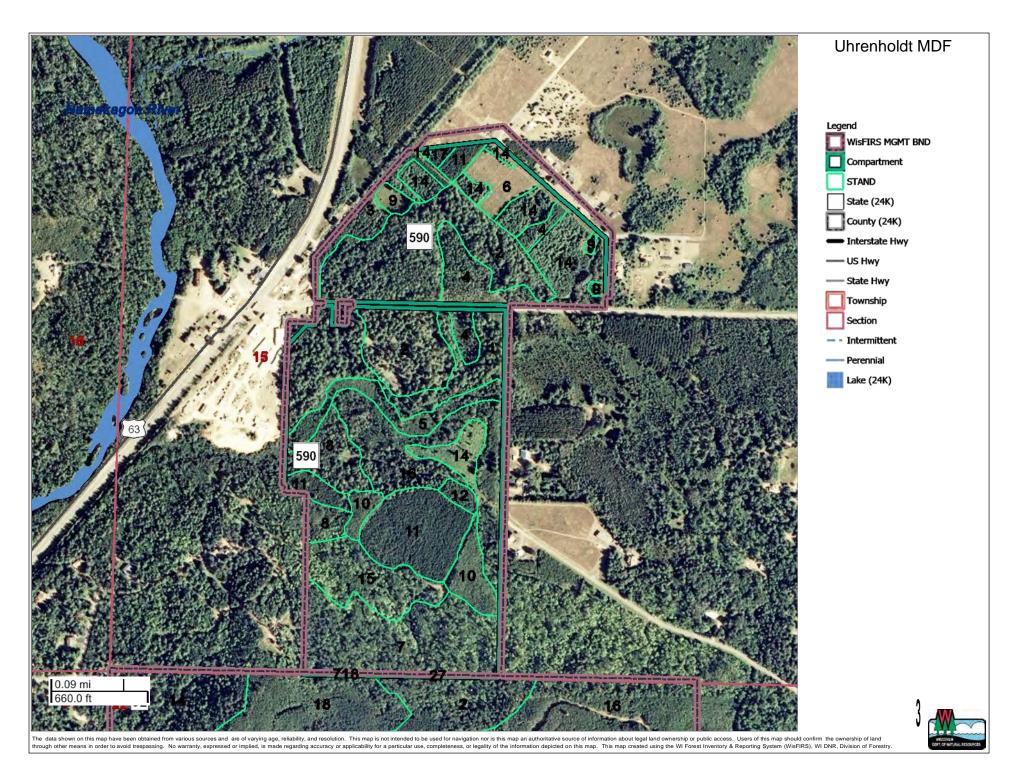
Unrennolat Boardwalks

Sections

Uhrenholdt Trails 2014



Date Saved: 05/08/2014 10:30:10 AM





Property Cover Type Acreage

Print Date: 7/10/2014

Report 101

5802 - UHRENHOLDT MEM TIMBER DEMO FOREST

Acreage

Recon Acres	121	
Forested Acres	116	Forested acres include acreage from stands that have a true forest type for their primary forest type.
Scheduled for Management	93	
Not Scheduled for Management	23	Acreage not scheduled for management includes acreage from stands with a prefix of:
		R - Designated Wild River Zone
	_	Y - Designated Wilderness Area
Non-Forested Acres	5	Z - Other Stand Omitted from Management





Property Cover Type Acreage

Print Date:

7/10/2014 Report 101

5802 - UHRENHOLDT MEM TIMBER DEMO FOREST

Forest	Type	Acreage

Forest Type	Forest Type Description	Stands	Acres	Percent of Forested Acres	Percent of Recon Acres
Α	ASPEN	2	10	9 %	8 %
0	OAK	1	15	13 %	12 %
PR	RED PINE	2	14	12 %	12 %
PW	WHITE PINE	6	57	49 %	47 %
SB	BLACK SPRUCE	2	13	11 %	11 %
Т	TAMARACK	2	7	6 %	6 %
	То	tal: 15	116	100 %	96 %





Property Cover Type Acreage

Print Date: 7/10/2014

Report 101

5802 - UHRENHOLDT MEM TIMBER DEMO FOREST

Non-Forest Type	
Acreage	

Forest					Percent of Non-	Percent of
Type	Forest Type Description		Stands	Acres	Forested Acres	Recon Acres
KG	LOWLAND GRASS		1	1	20 %	1 %
LBA	LOWLAND BRUSH - ALDER		1	4	80 %	3 %
		Total:	2	5	100 %	4 %

*Percentages may not sum to 100% due to rounding





Stand Information by Compartment

SP - Site Prep

Print Date:

Harvest Status

7/10/2014

Report 110

Treatment Description

aged harvest

TN - Thinning, non-commercial HM - Habitat maintenance, non-commercial T - Thinning, commercial RE - Regeneration even-aged

RA - Regeneration all-

A -Active

X - Tract # assigned, contract not signed

PL - Planting Release Property: 5802 - UHRENHOLDT MEM TIMBER DEMO FOREST

PR - Pruning

	Property: 5802 - UHRENHOLDT MEM TIMBER DEMO FORESTStand ExamPrimarySecondaryUnderstory O																								_			
Stand				-				-			•			Origin			Site II					Inv.		_				Harvest
Pre	# Y	'ear	Т	S	D	Т	S	D	Т	S	D	Habitat	Acres	Yr.	Ht.	MSD	Spp.	SI#	ВА	CD	BDFT	LvI	Soil	Obj	Treat	Codes	Year	Status
Compa	rtmen	t No	: 590)																								
Α	1 2	800	PW	1500	5	NH	0511	1					12	1890	120	24	PW	68	138	4	34,380	32	С	0	RE	10,0,0	2024	
2007: 7 a	cres pre	ep'd fo	r plan	ting/na	tural	regen	ı - fecon	/spra	aying (1	1/08)																		
AZ	2 2	800	PW	1500	5	PR	1500	3					23	1890	120	24	PW	68	157	4	37,900	32	С	Α				
No Cut C	omparis	on Sta	and (1	1/08)																								
Р	3 2	800	PR	0509	5	PW	0509	1					3	1962	63	8	PR	68	143	41	0	32	С	0	Т	2,0,0	2014	
																									RE	10,0,0	2062	
TRACT #	198 SA	ALE #8	37 (06	/00)																								
Р	4 2	014	Т	0509	4	PW	0509	1					6	1989	55	7	Т	54	145	25	0	32	F	Α	Т	2,0,0	2014	
	5 2	000	ΙDΛ					—					4		0	0		0			0	22	F	۸				
	5 2	.006	LDA										4		U	U		U			U	32	Г	A				
	6 2	014	PW	0005	1					-			3	2000	10	1	PW	55	1	1	0	31	С	0	T	2,0,0	2030	
	7 2	800	0	1115	4								15	1924	80	14	OR	62	78	2	6,000	32	С	Α	Т	1,0,0	2015	
																									RE	3,0,0	2024	
	8 2	800	Α	1115	3								6	1986	36	7	Α	70	115	15	1,200	32	С	Α	RE	1,0,0	2031	
Pocket of	AB and	T sho	ould be	e left at	time	of ha	rvest (1	1/08)																			
AP	9 2	800	PW	0509	1								1	1984	32	6	PW	78	90	4	0	32	С	0	TN	1,0,0	2012	
																									Т	2,0,0	2038	
																									RE	3,0,0	2068	
Portion of	stand ir	nclude	s apa	lachian	whit	te pine) plantat	tion ((11/08)																			
	10 2	800	Α	0005	3	NH	0005	5 1					4	1984	20	4	Α	46	10	0	0	32	С	Α	RE	1,0,0	2029	
Р	11 2	800	PR	0509	3								11	1986	38	6	PR	85	160	16	0	32	С	0	Т	2,0,0	2016	
																									RE	10,0,0	2076	
1 acre Ta		•				nere (r	orth of	main	ı stand)	(11/08))																	
AP	12 20	800	Т	0005	3								1	1986	42	4	Т	77	73	0	0	32	С	0	Т	2,0,0	2016	
																									RE	10,0,0	2076	





Stand Information by Compartment

Print Date:

7/10/2014 Report 110

Harvest Status

X - Tract # assigned, contract not signed

A -Active

TN - Thinning, non-commercial HM - Habitat maintenance, non-commercial T - Thinning, commercial PR - Pruning RL -SP - Site Prep

Release

PL - Planting

RE - Regeneration even-aged RA - Regeneration all-

aged harvest

Pr	Property : 5802 - UHRENHOLDT MEM TIMBER DEMO FOREST																											
Stand ExamPrimarySecondaryUnderstory Origin Site Index														Inv.					Mgt.	MgtForester Pres			Harvest					
Pre	#	Year	Т	S	D	Т	S	D	Т	S	D Ha	abitat	Acres	Yr.	Ht.	MSD	Spp.	SI#	ВА	CD	BDFT	LvI	Soil	Obj	Treat	Codes	Year	Status
Compar	tme	nt No	: 590)																								
	13	2008	KG										1		0	0		0			0	32	С	Α				
Р	14	2014	PW	0509	5	Α	0511	1					11	1989	40	10	PW	62	167	28	0	30	С	0	Т	2,0,0	2014	
Р	15	2008	PW	0005	2								7	2000	4	1	PW	65	0	0	0	32	С	С	TN	1,0,0	2024	
S	16	2008	SB	0005	2								12	1980	35	4	SB	56	80	3	0	32	С	Α	TN	1,0,0	2016	
Will thin as	con	es becc	me av	ailable/	neces	sary (11/08)																					
	17	2014	SB	0509	3								1	1989	35	5	SB	62	80	10	0	31	С	Α	Т	2,0,0	2030	
											1	SubTotal :	121															

Treatment Description

Total: 121





Long Term Harvest Goals

Print Date: 7/10/2014

Report 201

5802 - UHRENHOLDT MEM TIMBER DEMO FOREST

Forest Type	15 Year Total (acres)	15 Year Average (acres)	Forest Type Description
0	30	2	OAK
PR	15	1	RED PINE
PW	12	1	WHITE PINE
Т	1	0	TAMARACK
	Total: 58	4	

^{*} This report reflects average acreage goals over a 15 year period. The specific acreage goals for each year are presented on the Annual Goals page. The information presented above should not be used for annual target amounts.

