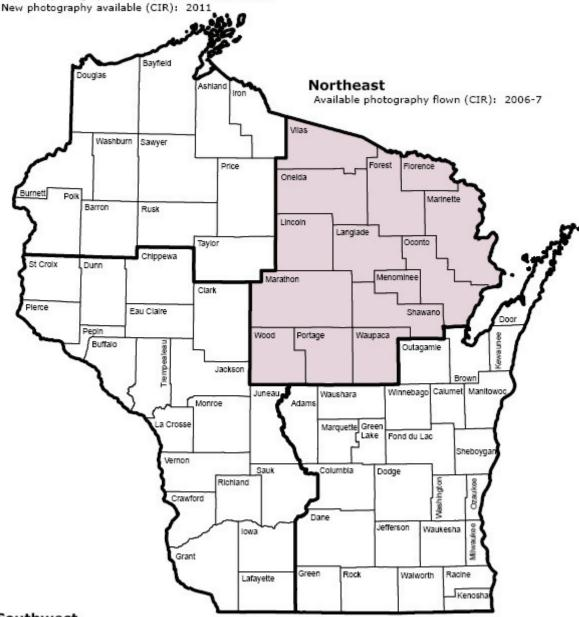
Aerial Photography Purchasing Information

Wisconsin Department of Natural Resources, Division of Forestry

Revolving Aerial Photography Units

Northwest

Available photography flown (B&W IR): 1998-1999



Southwest

Available photography flown (B&W IR): 2000-2001 New photography available (CIR): 2013

Southeast

Available photography flown (B&W IR): 2002-2003 New photography available (CIR): 2015





Table of Contents

About the Wisconsin Statewide Forestry Aerial Photography Project	1
Contact Print Ordering Information	4
Stereoscopic Viewing	4
Contact Print Pricing	4
Contract Print Delivery Times	4
Digital Scan Ordering Information	5
Digital Scan Pricing	5
Digital Scan Delivery Times	5
Custom Orders	5
Forestry Aerial Photography Project Order Form	6, 7 & 8

If you have any questions after reading the information in this packet, please contact one of the following:

Division of Forestry

101 S. Webster Street P.O. Box 7921 Madison, WI 53707-7921 Phone: (608) 267-7494 Fax: (608) 266-8576

Email: Forestry.Webmail@dnr.state.wi.us

HAS Images, Inc.

136 N. St. Clair Street

Suite 300

Dayton, OH 45402 Phone: (937) 222-3856 Fax: (937) 222-2443

Email: hasimage@ix.netcom.com


About the Wisconsin Statewide Forestry Aerial Photography Project

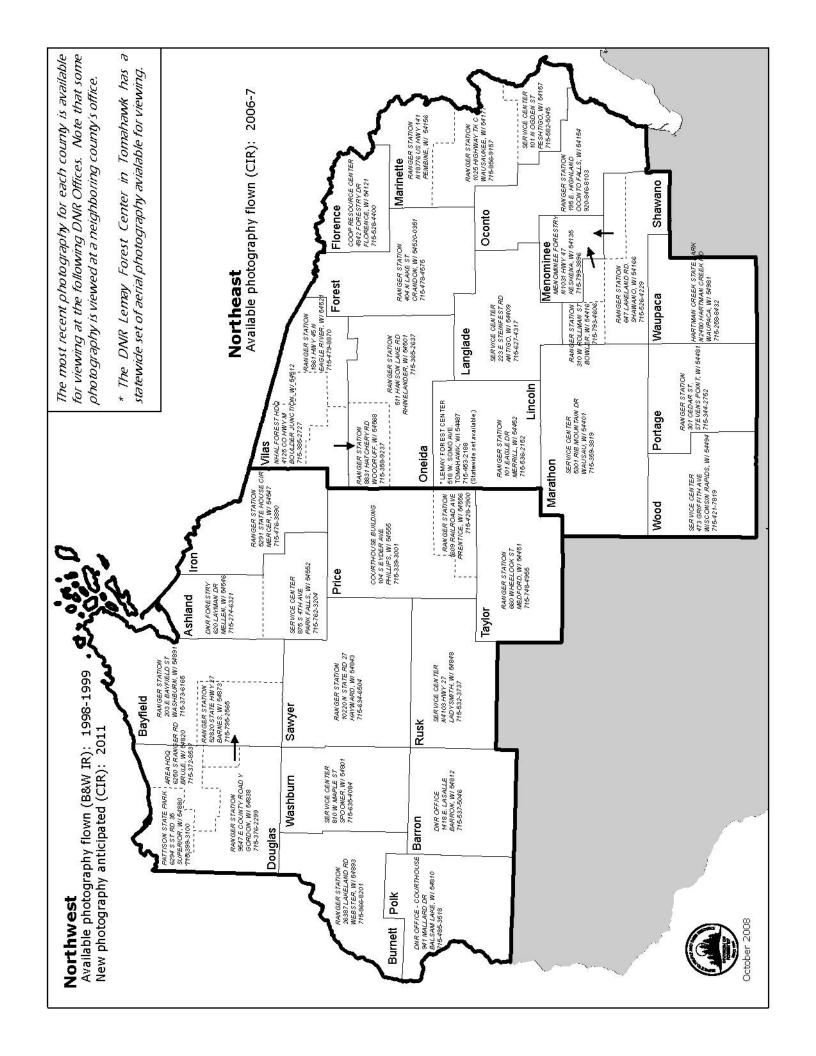
The Photography Project, managed by the Division of Forestry, includes coverage for the entire state. The date of the photography varies across the state from 1999 to 2007. The aerial photos are black and white infrared prior to 2006 and fall color infrared after 2006, with a scale of 1:15,840 (4" to the mile) taken with the leaves on the trees. A photo will **not** show four legal sections of a township because the photos do not follow specific sections. Forestry's aerial photos, along with other photography products, can be purchased from our vending contractor for any location within the state.

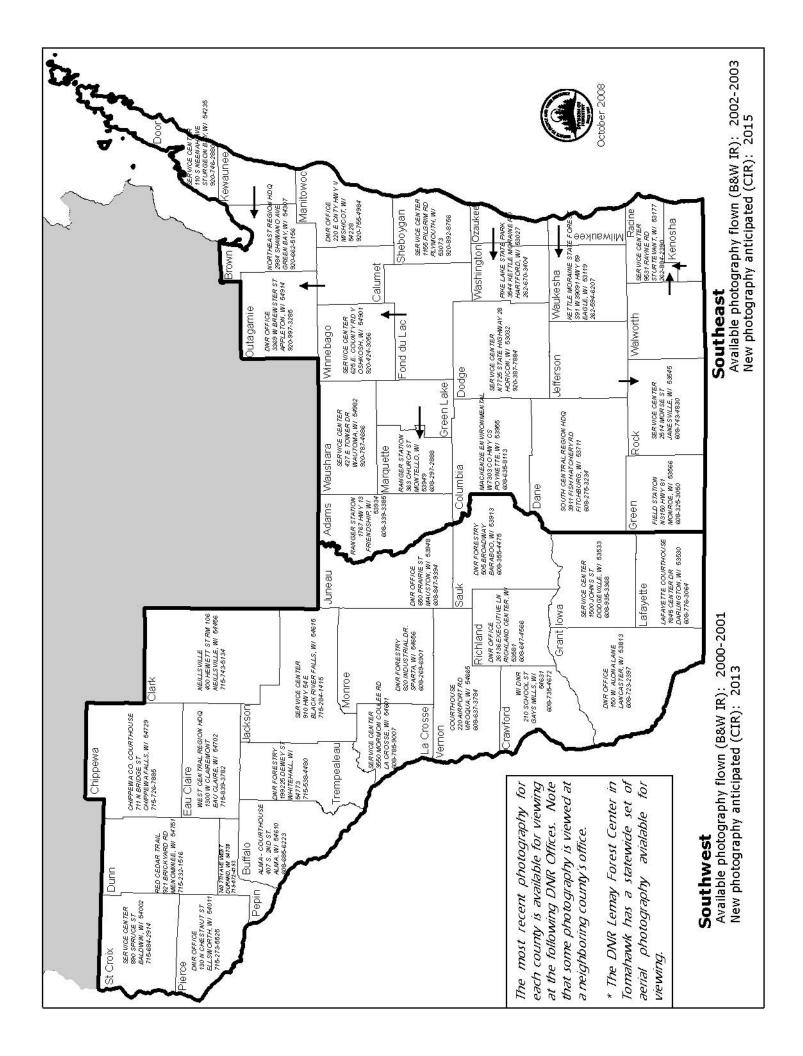
HAS Images, Inc. 136 N. St. Clair St. Suite 300, Dayton, OH 45402 Phone 937-222-3856 Fax 937-222-2443 Email info@hasimages.com

Included is an order form along with the necessary information to complete it. Each of the DNR Forestry field offices has a stereo set of photos for their work area. You can view the photographs before purchasing your own by contacting the local DNR Forestry office in the county where the land of interest is located (see maps on pages 2 and 3).

For more information about Forestry's aerial photography project, visit http://dnr.wi.gov/forestry/airphoto/, or contact the Division of Forestry office at (608) 267-7494.







Contact Print Ordering Information

Order form is at end of packet.

Contact prints are 9"x 9" images printed on photographic paper with an approximate scale of 1"=1,320'. Each print covers an area of approximately 4 square miles, or about 2,600 acres.

Quantities of 1 through 9 may be ordered by using the legal description - township, range and section. Order quantities of 10 or more must include the roll number, flight number and frame number. This information is available on photo index maps, which may be viewed at the local DNR field office, online at http://dnr.wi.gov/forestry/airphoto/order/index.htm, or you may contact HAS Images, Inc. @ 937-222-3856 or info@hasimages.com for an electronic version.

Stereoscopic Viewing

Stereoscopic viewing provides the third dimension of height and requires two 60% overlapping aerial photos and a stereoscope. *HAS Images, Inc. does not provide stereoscopes.* More information on stereo viewing is available on the DNR's website: http://dnr.wi.gov/forestry/airphoto/overview/definitn.htm.

Contact Print Prices per print

	1-50 prints	51-100 prints	101-250 prints	251-500 prints	>500 prints
BW	\$9.95	\$9.80	\$9.45	\$9.15	\$8.95
Color	\$13.80	\$13.45	\$12.25	\$10.50	\$10.25
Shipping & handling	\$12.00	\$14.00	\$14.00	\$16.00	\$16.00 + \$3.00/hundred over 500

Contact Print Delivery Times

	1-100 prints	101-500 prints	501-1000 prints	> 1000 prints
No. business				
days	10	15	30	60

For expedited orders, please contact HAS Images, Inc. @ 937-222-3856 or info@hasimages.com for a price quote and delivery time.

Digital Scans Reproduction Ordering Information

Digital files are reproduced from 1' pixel resolution digital scans and delivered on CD or DVD. Other scan resolutions are available as custom orders. *Digital scan products are only available for 2006 and later flights.* For more information on the difference between "raw" reproductions and geo-referenced scans, visit: http://dnr.wi.gov/forestry/airphoto/order/diginfo.htm

Digital Scan Prices per image (.jpg approx. 100MB each)

	1-50 images	51-100 images	101-250 images	251-500 images	>500 images
Color scan reproduction	\$7.90	\$7.20	\$6.90	\$6.70	\$6.45
Shipping & handling	\$12.00	\$14.00	\$14.00	\$16.00	\$16.00 + \$3.00/hundred over 500

Scans are also available as georeferenced images. Imagery is georeferenced to Wisconsin Transverse Mercator (WTM) projection to associate each image with a geographic location. Georeferencing is the process of scaling, rotating, translating and de-skewing the image to match a particular size and position. For more information and parameter definition of the WTM projection, visit: http://dnr.wi.gov/maps/gis/wtm8391.html

Georeferenced Digital Scan Prices per image (.tiff approx. 600MB each)

	1-50 images	51-100 images	101-250 images	251-500 images	>500 images
Color scan reproduction	\$31.70	\$30.10	\$28.80	\$27.90	\$26.10
Shipping & handling	\$12.00	\$14.00	\$14.00	\$16.00	\$16.00 + \$4.00/hundred over 500

Digital Scan Reproduction Delivery Times

	1-100 images	101-500 images	501-1000 images	> 1000 images
No. business days	10	15	20	60
	10	15	30	60

For expedited orders, please contact HAS Images, Inc. @ 937-222-3856 or info@hasimages.com for a price quote and delivery time.

Custom Orders

Please contact HAS Images, Inc. @ 937-222-3856 or info@hasimages.com to order enlargements, transparencies and custom scanning products.

State of Wisconsin Department of Natural Resources Box 7921 Madison, WI 53707-7921

> Phone: (937) 222-3856 Fax: (937) 222-2443 Email:info@hasimages.com

Forestry Aerial Photography Project Order

Form 2400-127 (R 11/08)

NOTICE: Personal information collected on this form, including your name, address, phone number and credit card information, is voluntary.

Information provided is only intended for ordering aerial photos and other than your credit card number, may be subject to disclosure under Wisconsin's Open Records Law. [s. 19.31-19.39, Wis. Stats.].

First Name	Middle	Initial	Last Na	ame
Street Address (no PO b	oxes)			
City			State	Zip Code
Phone	Fax		<u> </u>	Order Date
Contact, Proof and E	for the prints you wish to nlargement Print sections			e totals from the
Contact Print Total Digital Scan Total Custom Order Total		contact HAS, Im	ordering multiple ages at (937) 222-3 pay for shipping cl	3856 to determin
\$ Grand Total \$				
ment Method Check or mo	ney order enclosed.			
OR Charge to th	e following credit card nur	mber:		
American Expre	ss Master Card	Visa	Date card exp	ires:/_/
Name on card:		Signature:		
	1 f this completed form (pag	ges 6-8 of this packet)	to:	
HAS Images, Inc. 136 N. St. Clair Stree Suite 300 Dayton, OH 45402	et .			

Contact Prints

For orders of 9 or fewer, contact prints may be ordered by a legal description (Township, Range and Section). For orders of 10 or more, contact prints **must** be ordered by using photo index map information (Roll, Flight Line and Frame numbers).

Quantity (e.g., 8)	County (e.g., Shawano)	Legal Description (only for orders of 1-9 photos)			Roll Number (e.g., 45)	Flight Line Number	Frame Number(s)	
		Township (e.g., 26 N)	Range (e.g., 12 E)	Section (e.g., 3)	(6.9., 40)	(e.g., 65)	(e.g., 33-40)	

Number of CIR Prints*	x \$ea	ı. =\$
Number of B&W IR Prints*	x \$ea	a. =\$
Shipping & Handling Total for contact print	s	\$ \$

* Note: Each county has only one type (B&W IR or CIR) available. Please refer to the cover map of this order form to determine if the county you are interested in is available as CIR or B&W IR.



Wisconsin Department of Natural Resources Division of Forestry 101 S. Webster Street P.O. Box 7921 Madison, WI 53707-7921

Digital Scan Reproductions

For orders of 9 or fewer, digital scan reproductions may be ordered by a legal description (Township, Range and Section). For orders of 10 or more, digital scan reproductions **must** be ordered by using photo index map information (Roll, Flight Line and Frame numbers).

Quan	ntity (8)	County (e.g.,	Legal Description (only for orders of 1-9 photos)		Roll Number	Flight Line Number	Frame Number(s)	
Geo- referenced	Raw	Shawano)	Township (e.g., 26 N)	Range (e.g., 12 E)	Section (e.g., 3)	(e.g., 45)	(e.g., 65)	(e.g., 33-40)

Number of Raw Scans	x \$	ea. :	\$
Number of Geo-Ref Scans	x \$	ea.	\$
Shipping & Handling)			\$
Total for Scans			\$



Wisconsin Department of Natural Resources Division of Forestry 101 S. Webster Street P.O. Box 7921

Madison, WI 53707-7921