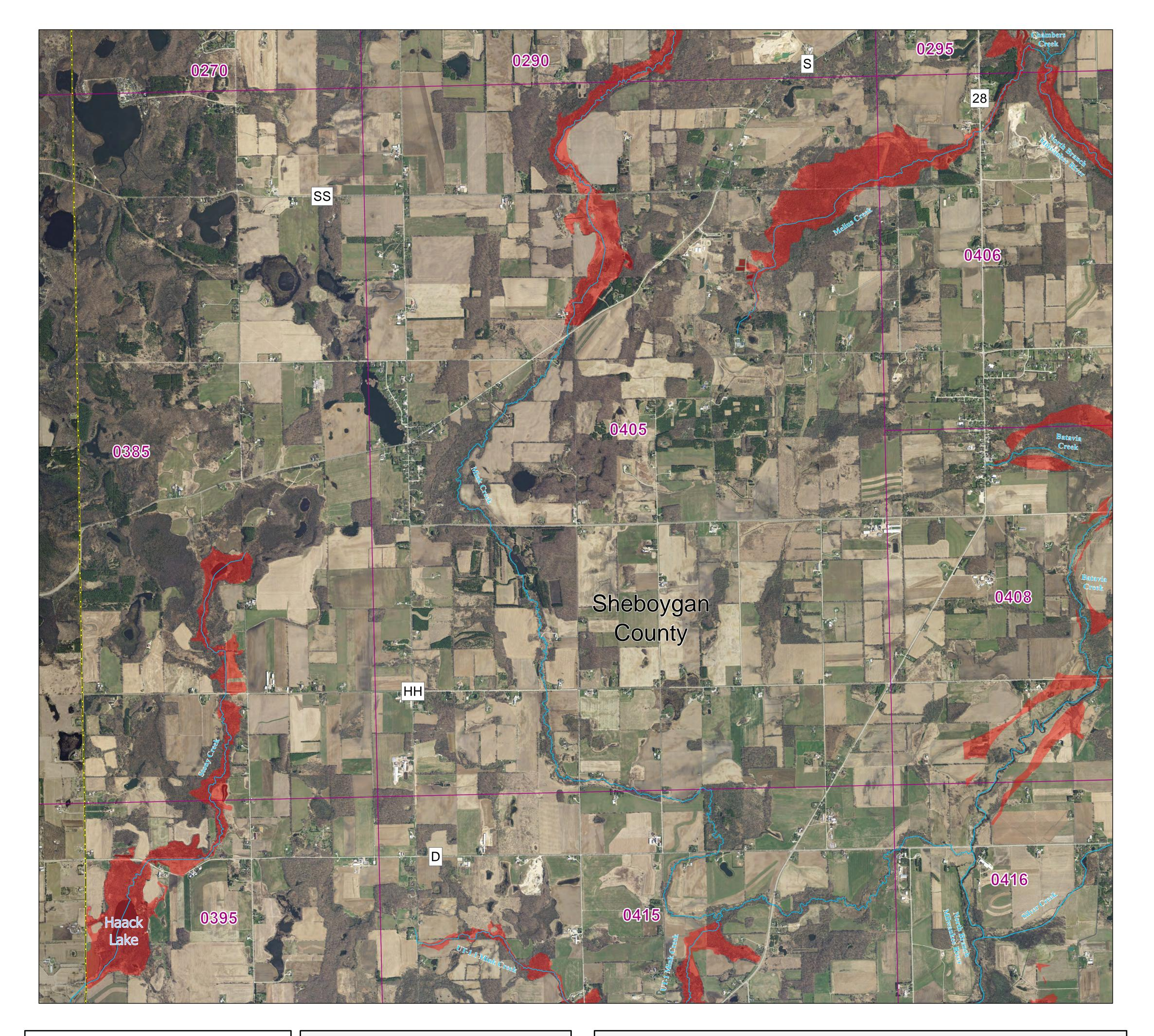
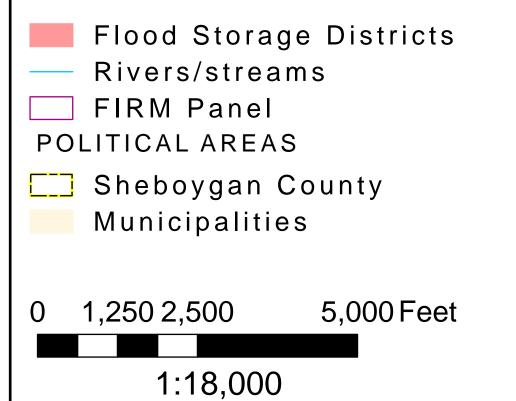
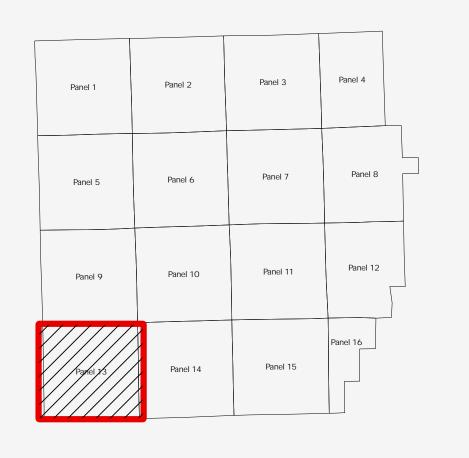
Sheboygan County and incorporated areas Flood Storage Districts T13N R20E Panel 13

Sources of Study: WDNR Effective Date: August 28, 2024 Approved by: WDNR



LEGEND





Coordinate System: NAD 1983 HARN UTM Zone 16

Aerial photography was acquired in the Spring of 2020 and was provided in digital format by the Wisconsin Regional Orthophotography Consortium (WROC).

Flood Storage Districts available for download at DNR's Surface Water Data Viewer: dnr.wisconsin.gov/topic/SurfaceWater/swdv (or go to dnr.wi.gov and search "SWDV")

