

FEMA Region V

Risk MAP: Marinette County Floodplain Update

Countywide Map Update Kick-Off Meeting June 29, 2023





Meeting Agenda

- Introductions
- Risk MAP Overview / NFIP
- Countywide Map Update Project Scope
- Desired Input from Communities
- Engineering Methods / Mitigation
- Individual questions/discussion
- Close





Introductions

Zoom reminder

- Risk MAP Project Team, Wisconsin Department of Natural Resources (WDNR)
 - Emily Szajna Project Lead
 - Chris Olds Floodplain Engineer
 - Ryan Pichler Regional Engineer
- Wisconsin Emergency Management (WEM)
 - Heather Thole

 State Hazard Mitigation Officer





Introductions

- Federal Emergency Management Agency (FEMA)
 - Munib Ahmad Region V Engineer
 - Ken Hinterlong Region V Engineer
 - Gabriel Jackson Region V Senior NFIP Specialist
 - Cadence Peterson Region V Planner






The Vision for Risk MAP

FEMA's Risk Mapping, Assessment, and Planning (Risk MAP) program involves collaboration with State, Local, and Tribal entities to deliver <u>quality data</u> that increases <u>public awareness</u> and leads to <u>action that reduces risk</u> to life and property











National Flood Insurance Program (NFIP)

- A voluntary program based on a mutual agreement between the Federal government and the local community:
 - In exchange for adopting and enforcing floodplain management ordinances, Federally-backed flood insurance is made available to community property owners and disaster assistance.

NFIP Goals:

- Reduce the loss of life and property caused by flooding
- Reduce rising disaster relief costs caused by flooding
- Maintain the natural and beneficial functions of the floodplains
- Minimize business interruptions and other economic disruptions





Flood Insurance



All buildings can experience flooding

 Homeowner policies do not cover flooding

 Floods are caused by many sources

Floodplains | Wisconsin DNR





National Flood Insurance Program (NFIP)-Participating/Non-Participating Communities

What kind of assistance or support would you benefit from related to the

NFIP?

CID	Community Name	Init FHBM	Init FIRM	Current Effective Map Date	Reg-Emer Date
550260	Village of Coleman	05/31/1974	09/01/1986	09/01/1986	09/01/1986
550597	Village of Crivitz*	03/17/1978			
550259	Marinette County	08/26/1974	03/18/1991	11/04/1992	03/18/1991
550261	City of Marinette	07/06/1973	03/15/1978	03/15/1978	03/15/1978
550262	City of Niagara	02/01/1974	04/03/1978	04/03/1978	04/03/1978
550263	City of Peshtigo	12/07/1973	03/04/1991	03/04/1991	03/09/1991
550569	Village of Pound*				
50264	Village of Wausaukee	05/24/1974	07/01/1987	07/01/1987	07/01/1987

^{*} Not in the NFIP





National Flood Insurance Program (NFIP)-Participating/Non-Participating Communities

What kind of assistance or support would you benefit from related to the NFIP?

CID	Community	Policies in Force	Insurance In Force	Total Paid Losses	Total Paid Amount
550260	Village of Coleman	0	\$0	0	\$0
550597	Village of Crivitz*	0	\$0	0	\$0
550259	Marinette County	37	\$6,559,000	11	\$172,692
550261	City of Marinette	16	\$3,498,000	5	\$6,915
550262	City of Niagara	4	\$916,000	3	\$13,123
550263	City of Peshtigo	2	\$471,000	2	\$2,761
550569	Village of Pound*	0	\$0	0	\$0
550264	Village of Wausaukee	0	\$0	0	\$0

^{*}Not in the NFIP





Countywide Map Update Timeline Marinette County

- November 5, 2020: Previous Flood Risk Review Meeting
 - Updated detailed studies on Menominee and Peshtigo Rivers,
 Coastal analysis, and zone A updates
- June 29, 2023: Kick-off Meeting
 - Revisions to zone A studies
- 2025/26: Flood Risk Review Meeting
 - Hydraulic Modeling Completed, draft data made available to community officials
- Future efforts (yet to be funded) would include preliminary and final countywide FIRMS





Countywide Map Update: Marinette County

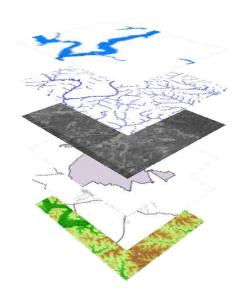
- Areas on the existing Flood Insurance Rate Maps (FIRMs) will be updated. Goals are to:
 - Incorporate updated topographic data
 - Keep same level of detail: areas studied using approximate methods (A zones) will remain A zones
 - Base Flood Elevations (BFE's), or the elevation to which floodwaters are anticipated to rise during a 1% annual chance flood, will not be published if not currently shown.
 - Share updated work map products digitally with communities





What data are we looking for from you?

Data listed below:



Transportation Layers

High Water Marks

Political Boundaries

Areas of Mitigation Interest



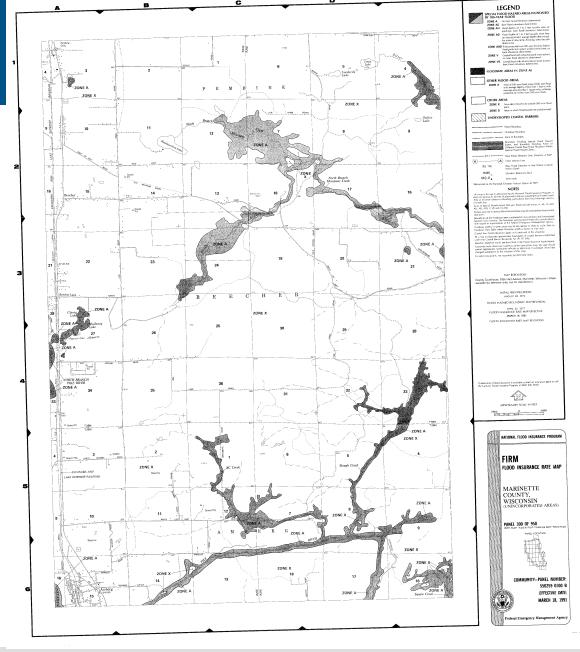


Current Floodplains

Surface Water Data Viewer

FEMA's National
Flood Hazard Layer
(NFHL) Viewer

FEMA Flood Map Service Center

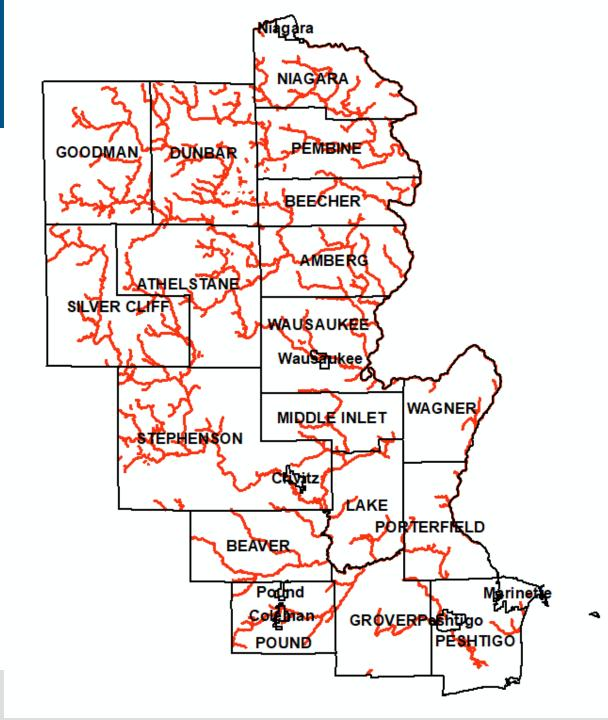






Studied Streams

Updated approximate (Zone A) streams : 820.2 miles





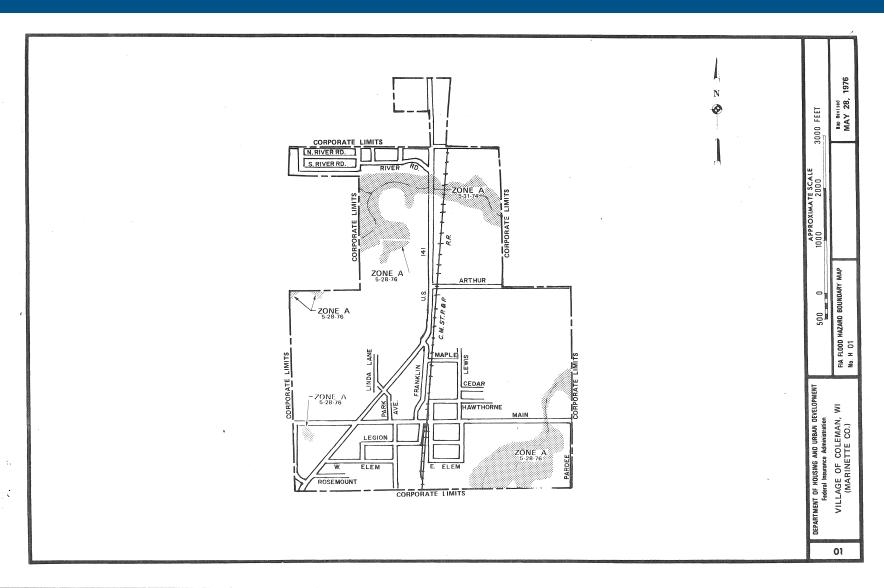


Existing Zone A:

Example

-No Cross Sections with Base Flood Elevations

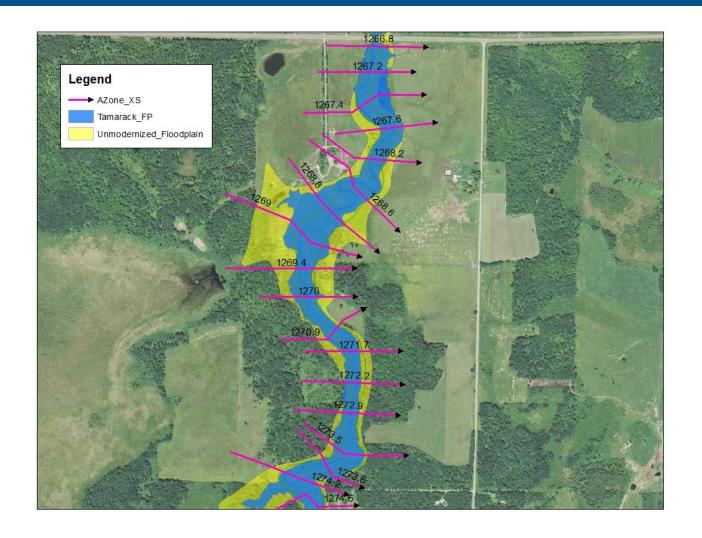
- -Not based on updated topography
- -Doesn't use updated hydrology







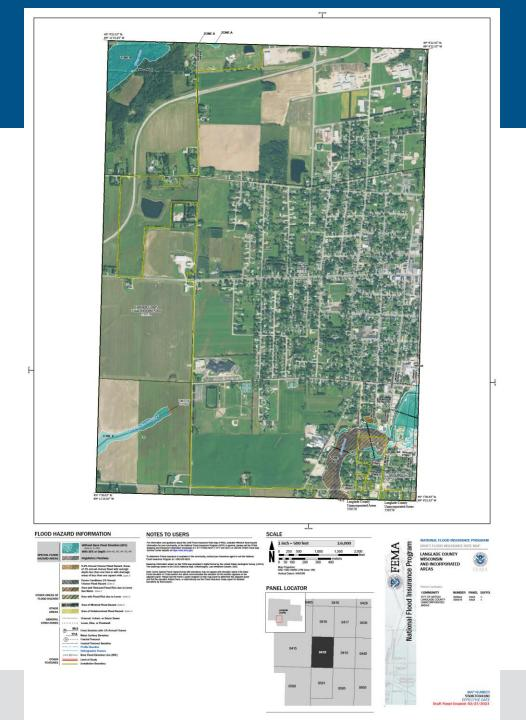
Updated Digital Zone A Mapping With Estimated Base Flood Elevations







Work map example







Hazard Mitigation Planning Status

- Marinette County's current All Hazards Mitigation Plan: 2020-2025
- Benefits of mitigation planning
- Do you desire support with planning in the future?
 - FEMA, DNR and WEM can help
 - Hazard Mitigation Assistance Grants | FEMA.gov





Impacts of Digital Data

- Mapping may be incorporated in future HMP planning
- More accurate mapping may help in emergency planning
- Mitigation actions more easily identified
- Flood insurance determinations are easier
- Floodplain permitting may be easier





Community Engagement Possibilities

- Mitigation Funding 101 (WEM)
- Safe Room Workshop (WEM)
- Floodplain regulation workshop (DNR)
- Flood insurance workshop (DNR)
- CRS workshop (DNR)



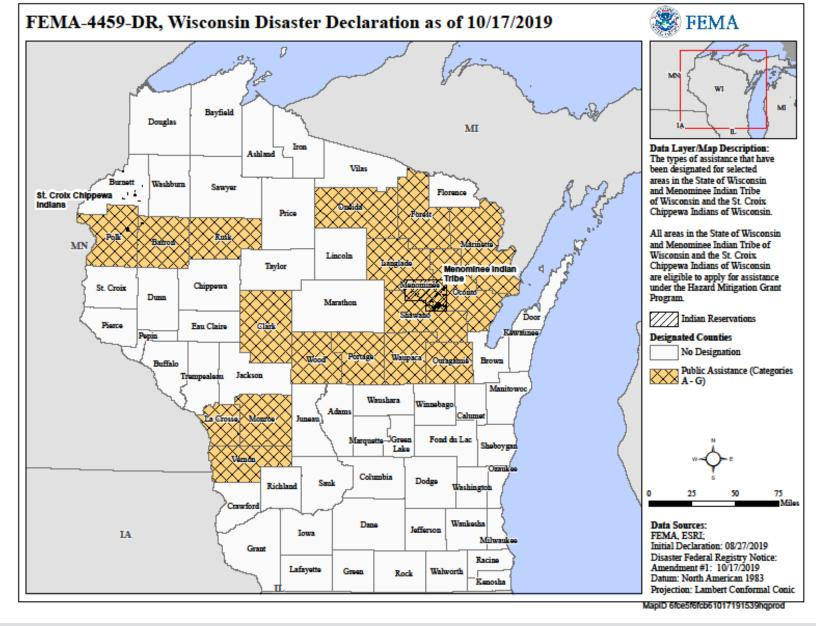


Disaster Assistance

Presidential Disaster
 Declarations resulting
 in Individual Assistance
 and/or Public Assistance
 being made available:

• 04/27/1973: DR-4459

• 08/27/2019: DR-376







FEMA and State Contacts

FEMA Region V

Risk Analysis Branch

Civil Engineer– Munib Ahmad munib.ahmad@fema.dhs.gov

202-702-9043

Planning Specialist – Cadence Peterson cadence.peterson@fema.dhs.gov 312-408-5260

Flood Mapping/ Risk MAP
National Dam Safety Program
Mitigation Planning
National Earthquake Hazards Reduction
Building Science

State CTP Coordinator

Emily Szajna (07/03/2023) emily.szajna@wisconsin.gov 608-422-0365

Hazard Mitigation Assistance Branch

Please contact WEM for assistance

Hazard Mitigation Assistance Grant Programs

State Hazard Mitigation Officer

Heather Thole

heather.thole@widma.gov

Floodplain Management and Insurance Branch

Gabriel Jackson

Gabriel.jackson@fema.dhs.gov
202-957-4208

National Flood Insurance Program Community Rating System

NFIP Coordinator

Interim Contact: Tanya Lourigan Tanya.Lourigan@wisconsin.gov 608-444-2089

Wisconsin DNR and WEM





Discussion & Questions

Engineering Methods materials and 30-day comment period

Questions



