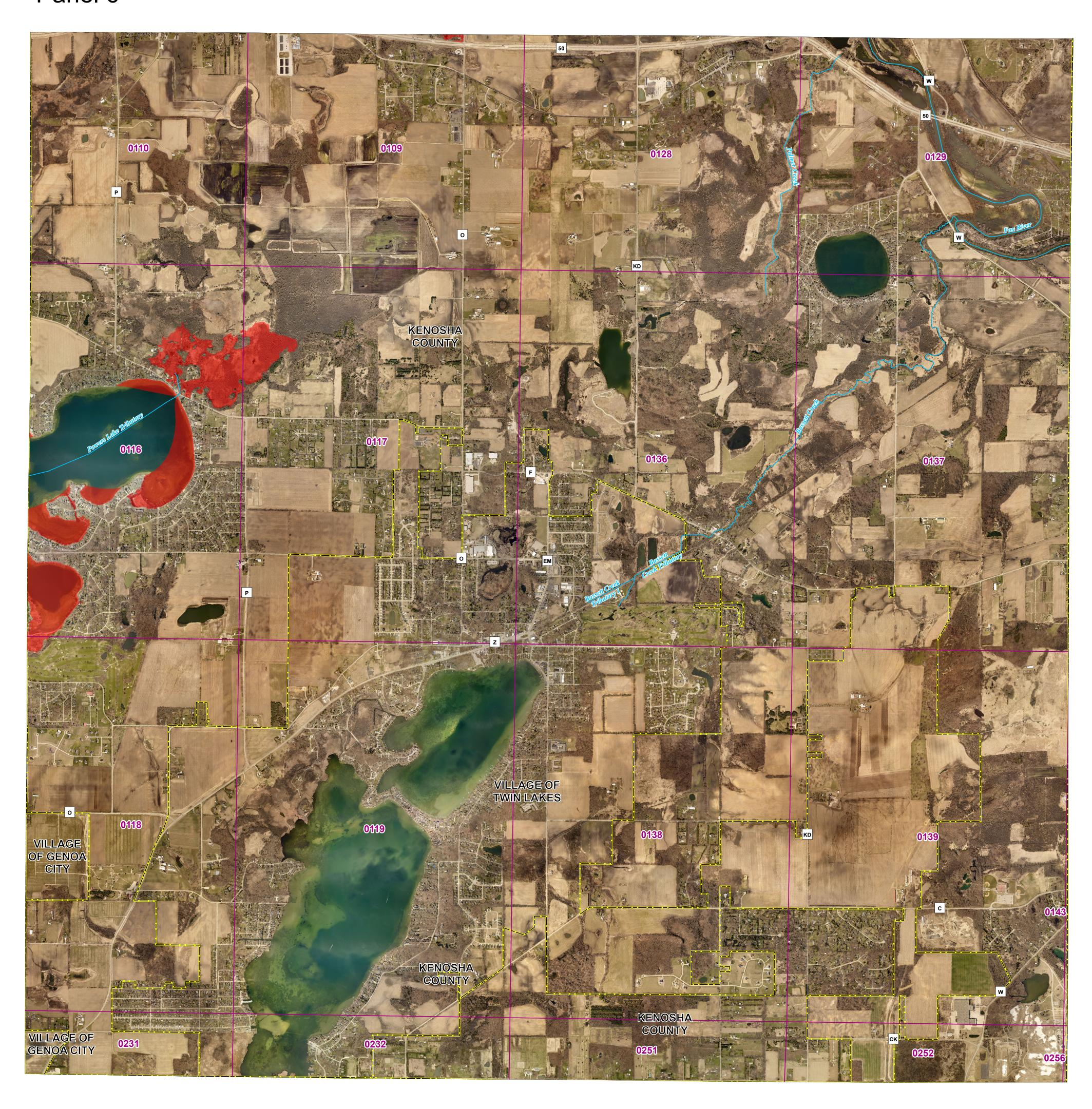

## Kenosha County and incorporated areas

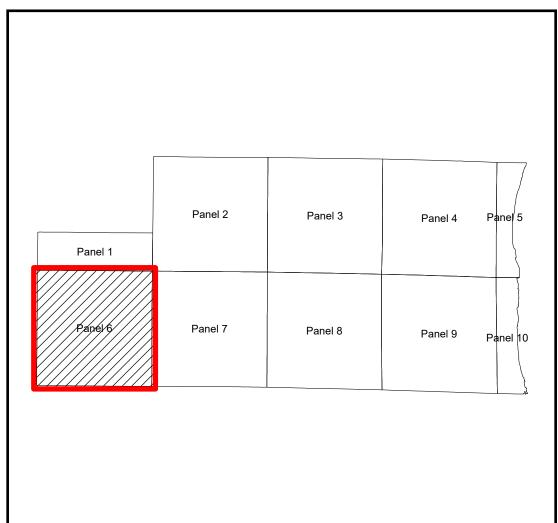
Flood Storage Districts T1N R19E

Panel 6

Sources of Study: WDNR Effective date: April 11, 2024 Approved by: WDNR









Aerial photography was acquired in the Spring of 2020 and was provided in digital format by the Southeastern Wisconsin Regional Planning Commission (SEWRPC).

Flood Storage Districts available for download at DNR's Surface Water Data Viewer: dnr.wisconsin.gov/topic/SurfaceWater/swdv (or go to dnr.wi.gov and search "SWDV")

