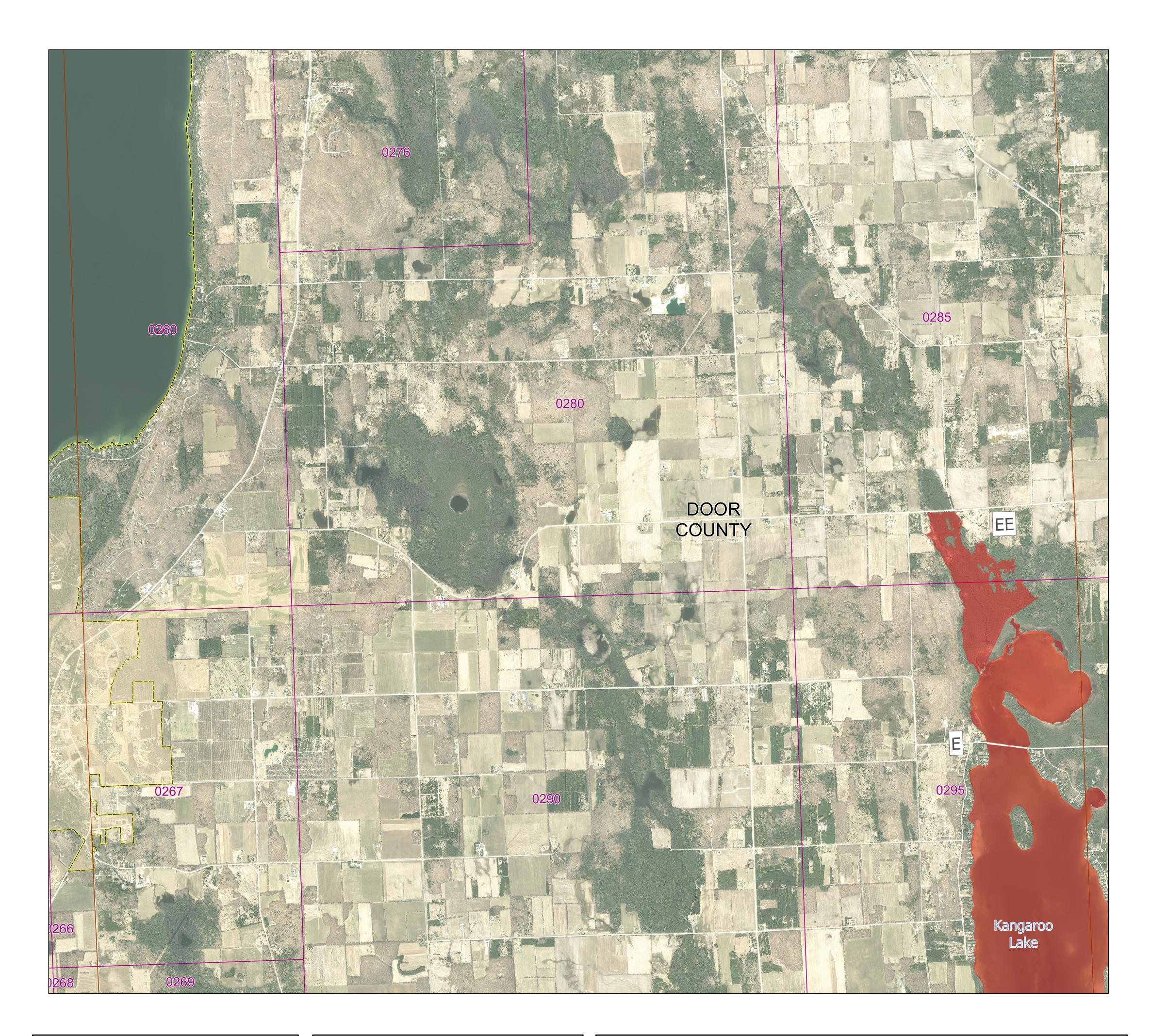

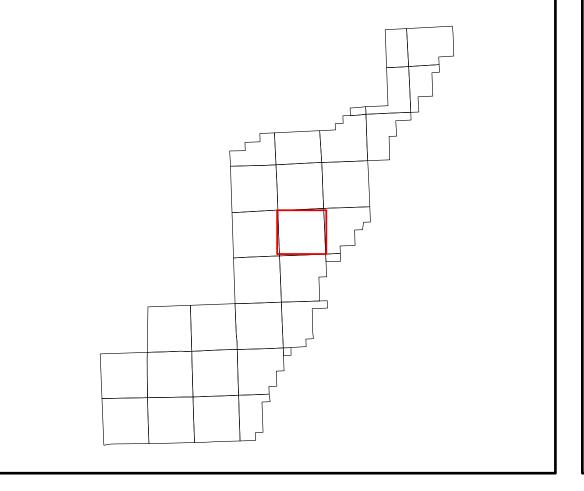
Door County and incorporated areas Flood Storage Districts

T30N R27E Panel 14 Sources of Study: WDNR Effective Date: May 8, 2024 Approved by: WDNR







Coordinate System: NAD 1983 HARN UTM

Aerial photography was acquired in the Spring of 2019 and was provided in digital format by the Wisconsin Regional Orthophotography Consortium (WROC).

Flood Storage Districts available for download at DNR's Surface Water Data Viewer: dnr.wisconsin.gov/topic/SurfaceWater/swdv (or go to dnr.wi.gov and search "SWDV")

