WISCONSIN DEPARTMENT OF NATURAL RESOURCES CREEL SURVEY REPORT

LIPSETT LAKE

BURNETT COUNTY

2019-2020



Treaty Fisheries Publication

March 2020

INTRODUCTION

The Wisconsin Department of Natural Resources regularly conducts fishery surveys of area lakes and reservoirs to gather information on species composition, population size, reproductive success, size/age distribution, and growth rates. The information from the netting and electrofishing surveys helps the WDNR determine the best management practices for that body of water. Another important aspect of a fishery is the amount of harvest that is occurring on the lake. This information is collected by creel census or creel survey.

On lakes in the Ceded Territory of Wisconsin, harvest of fish is divided between sport anglers and the six Chippewa tribal bands. The six Chippewa tribal bands harvest fish under rights governed by federal treaties of 1837 and 1842. Most tribal fish harvest is done by spearing during a short period of time in the spring. All speared fish are individually counted by tribal creel clerks, allowing for a complete "census" of the tribal fish harvest in the spring.

Information is also collected on the effects of sport angler harvest on fish populations. Because it would be impractical and costly to conduct a complete "census" of the fish harvested by sport anglers on area lakes, a creel survey is conducted to estimate the amount of fish harvested by sports anglers.

A creel survey is a sampling tool used to measure the fishing activities of the sport anglers and to estimate the amount of fish harvested on a body of water. Creel surveys are designed to have a creel clerk on a lake, work random shifts, and forty hours each week throughout the fishing season. Each month these shifts cover a sample of all the daylight hours. Creel clerks travel their lakes using a boat, snowmobile or vehicle to count and to interview anglers.

The information collected from anglers during the interview includes the species of fish being targeted, catch and harvest, lengths of harvested fish, and hours of fishing effort. Typically, only anglers that have completed their fishing trip are interviewed because it provides the most accurate information and it avoids the need to disturb anglers while they are fishing.

You may have encountered one of the DNR creel clerks on a recent fishing trip. The survey only takes a moment of your time and we appreciate your cooperation during an interview. The information collected gives the DNR valuable knowledge required for management of the fishery.

The data collected during the survey is processed by a computer program and summarized by month to calculate estimates of the total fishing pressure, fishing effort directed at each species, catch and harvest rates, and the number of fish caught and harvested.

This creel survey report will provide you with four types of estimated information for this body of water:

- 1. Overall fishing pressure
- 2. Fishing effort directed at each species
- 3. Catch and harvest rates
- 4. Numbers of fish caught and harvested.

Also included in this report are physical information about the lake, discussion of results of this survey and detailed summaries by species.

GENERAL LAKE INFORMATION

Location

Lipsett Lake is in eastern Burnett County, west of Spooner. The public boat access is located on the south end off S. Lipsett Lake Road.

Physical Characteristics

Lipsett Lake is a 393-acre drainage lake with low water clarity. The lake has a mean depth of 13 feet, and a maximum depth of 24 feet. The fishery consists of musky, panfish, largemouth bass, northern pike and walleye.

Seasons Surveyed

An open water creel survey was conducted from opening day of gamefish season on May 4th, 2019 and ran through the end of October. Winter creel was conducted from December 1st through the close of the gamefish season on March 1st, 2020.

Harvest Regulations

The following seasons, daily bag limits, and length limits were in place on this lake in 2019-2020:

<u>Species</u>	<u>Season</u>	Bag <u>Limit</u>	Min. <u>Size</u>
Walleye	5/4-3/1	5	15"*
Largemouth Bass	5/4-3/1	5	none
Smallmouth Bass	5/4-3/1	5	none
Muskellunge	5/25-11/30	1	40"
Northern Pike	5/4-3/1	5	none
Panfish	all year	25	none

^{*} Walleye 15"-20" may be kept, except one fish may be over 24"

SPECIES CATCH AND HARVEST INFORMATION

Angling information is summarized on a single page for each species. If a page for a species is not present in this section, it is because no one reported fishing for that species and/or none were caught. Each species page has up to five graphs covering the following:

FIGURE 1

ESTIMATED DIRECTED FISHING EFFORT

Total calculated number of hours during each month that anglers spent fishing for this species.

FIGURE 2

ESTIMATED DIRECTED ANGLER CATCH AND HARVEST RATES

Calculated number of hours it takes an angler to catch or harvest a fish of this species. Only information from anglers who were **specifically** targeting this species is reported here.

FIGURE 3

ESTIMATED TOTAL ANGLER CATCH AND HARVEST

Calculated number of fish of this species caught or harvested by all anglers. This estimate also includes **incidental** catch and harvest of fish by anglers that were not specifically targeting this species.

FIGURE 4

LENGTH DISTRIBUTION OF HARVESTED FISH MEASURED BY CLERK

All fish of this species measured by the clerk during the entire creel survey season.

FIGURE 5

AVERAGE LENGTH AND LARGEST FISH HARVESTED

Average length and the largest fish of this species harvested each month. Only those fish measured by the creel clerk are reported here.

Questions about the report can be directed to Gene Hatzenbeler WDNR Spooner Office 810 W. Maple Street Spooner, WI 54801 Phone: (715)635-4164

Email: Gene.Hatzenbeler@Wisconson.gov

Seasonal Angler Effort Summary

The table provides a summary by month of the total angler hours and total angler hours per acre. Also, the table compares county average and ceded territory average to current survey results.

ACKNOWLEDGEMENTS

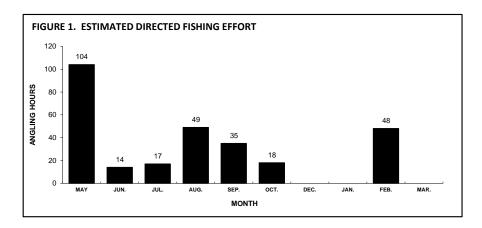
The completion of this survey was possible because of the efforts of the following Treaty Assessment Staff: Gene Hatzenbeler, Todd Brecka, Misty Rood, Jake Jacobson, Bill Sobaski, and Reed Miller. We would especially like to recognize the efforts of our creel clerk Gina Winther who collected the angler interviews.


The Department would like to thank Dean and Doris Perry. They generously allowed the department to keep a boat at their property during this survey.

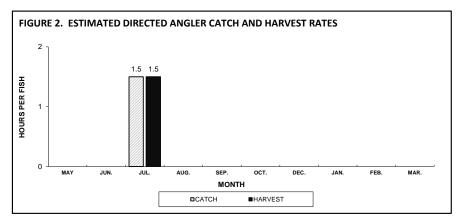
We would also like to thank all the anglers who took the time to offer information about their fishing trip to the survey clerk. Without your cooperation this survey would not have been possible.

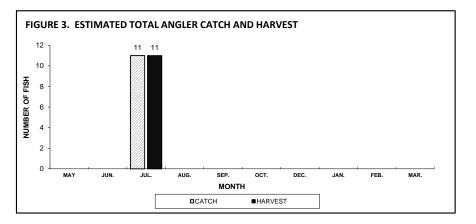
Additional copies of this report and those covering other local lakes can be obtained from the Treaty Fisheries Biologist in Spooner or WDNR Webpage.

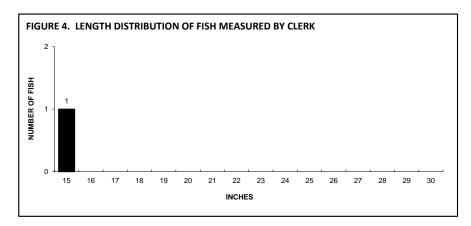
WALLEYE

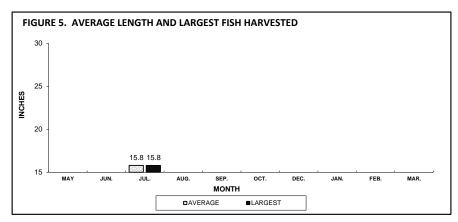




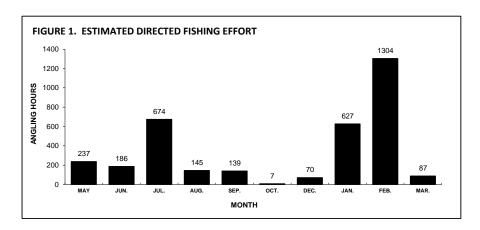





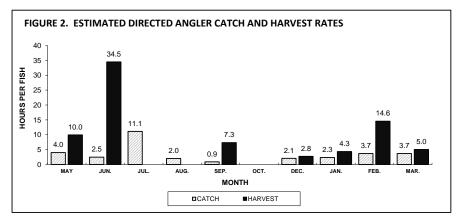


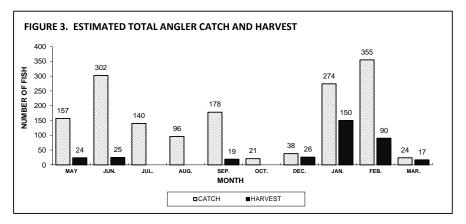


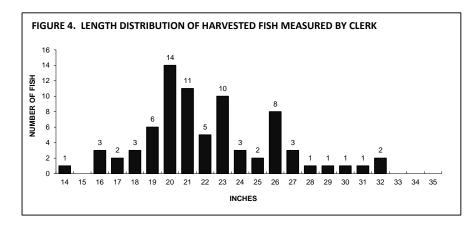
NORTHERN PIKE

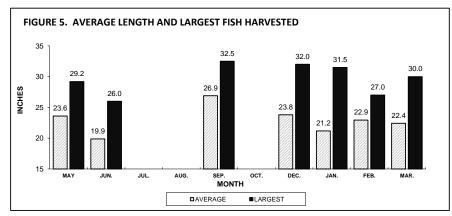




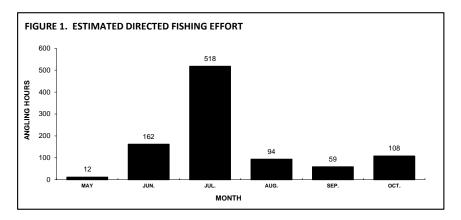





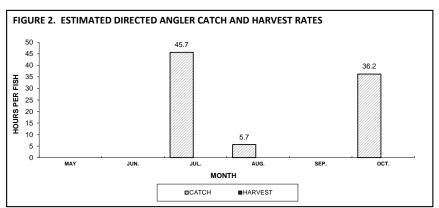


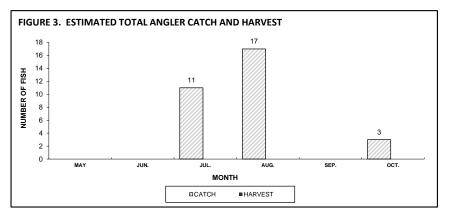


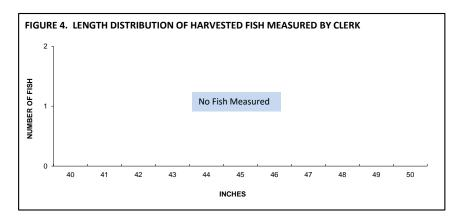
MUSKELLUNGE

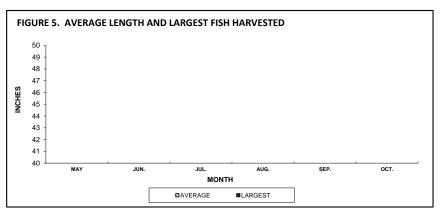




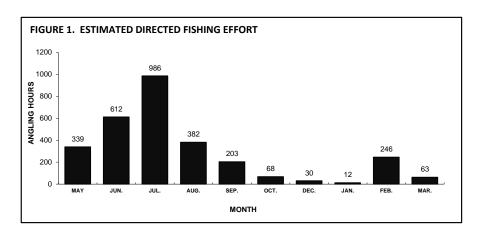





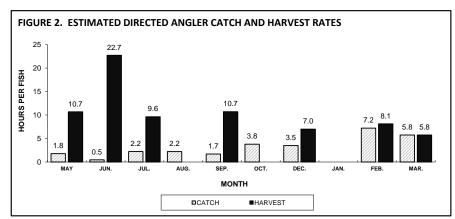


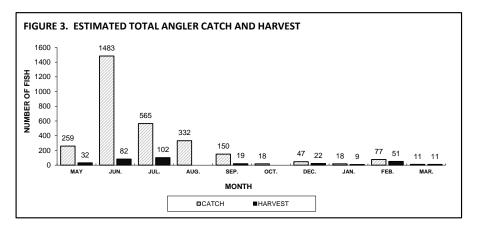


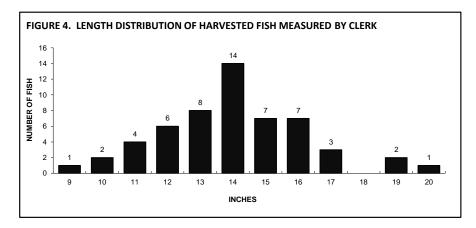
LARGEMOUTH BASS

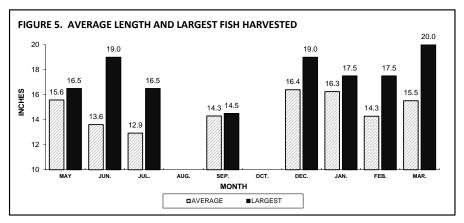




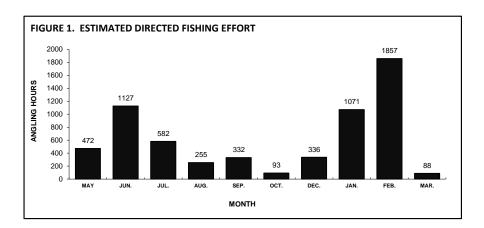





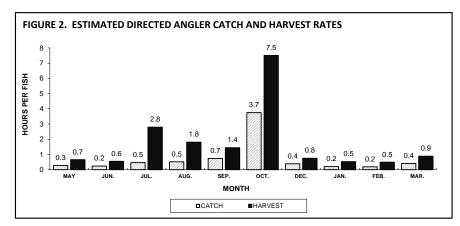


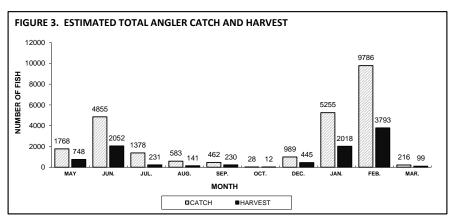


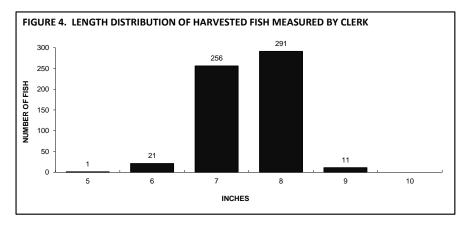
BLUEGILL

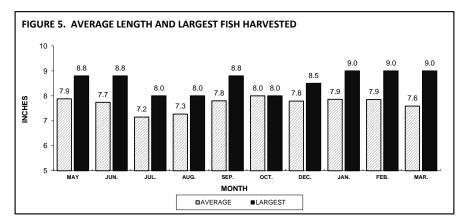




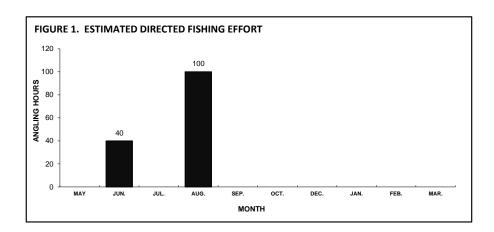





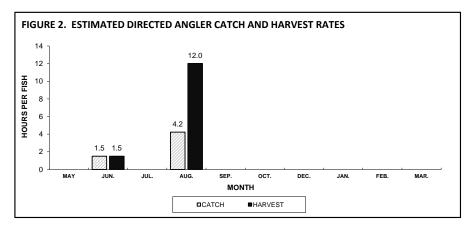


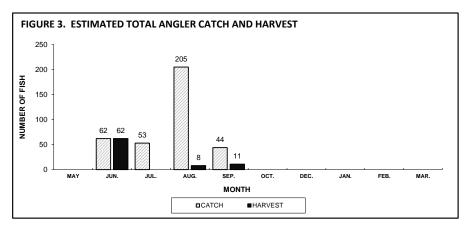


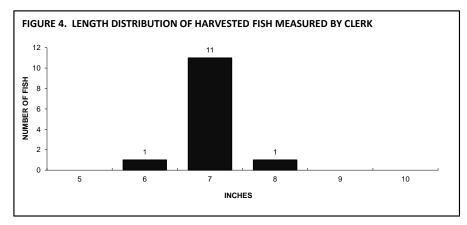
PUMPKINSEED

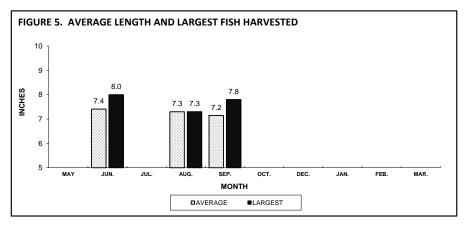




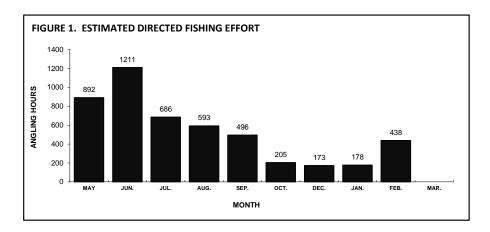





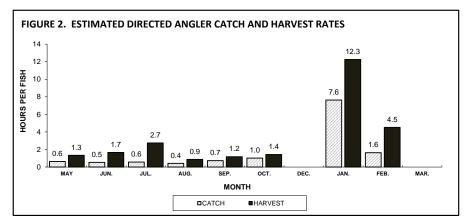


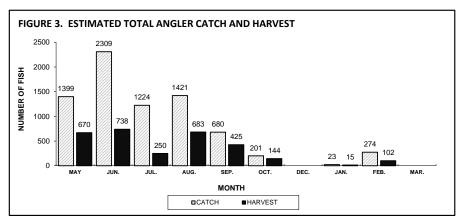


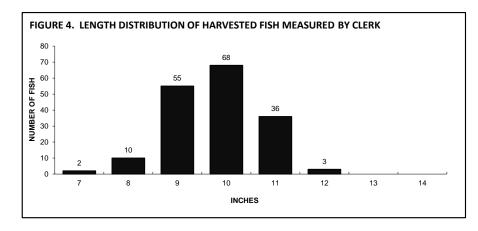
BLACK CRAPPIE

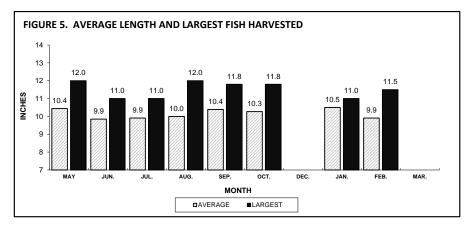




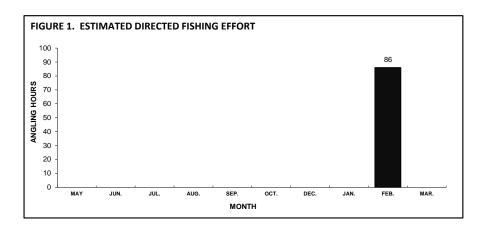





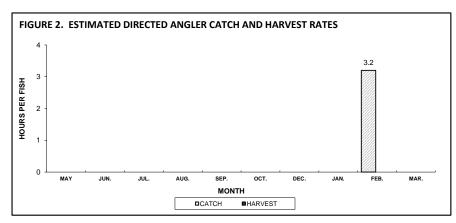


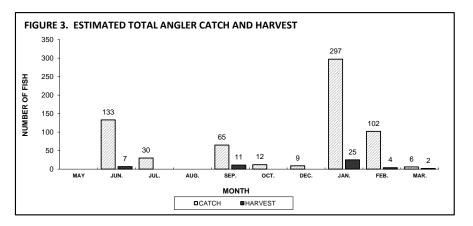


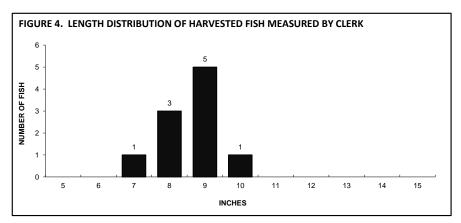
YELLOW PERCH

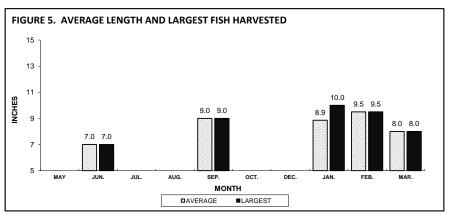




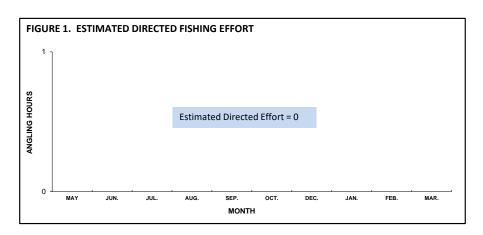





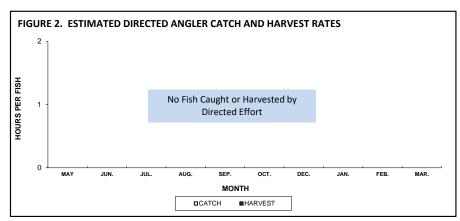


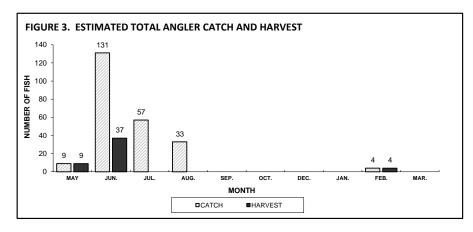


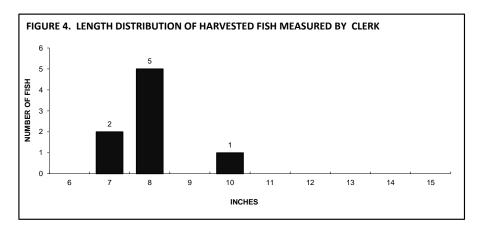
ROCK BASS

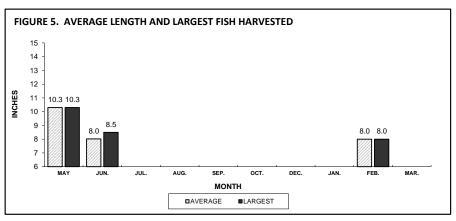






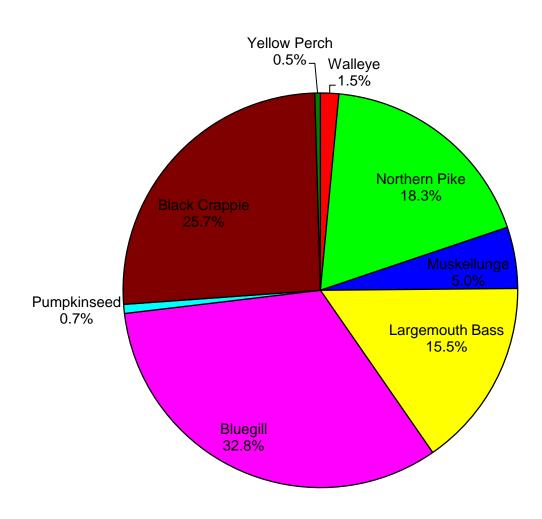






TOTAL ANNUAL ANGLER DIRECTED EFFORT BY SPECIES Lipsett Lake 2019-20

This graph illustrates the percentage of time that anglers spent fishing for each species during the entire creel survey. The percentages are based on the species of fish anglers told the clerk they were fishing for, not what they actually caught. If a particular species is not present in the graph it is because no one reported they were fishing for that species.



SEASONAL ANGLER EFFORT SUMMARY 2019-20

Estimated angler fishing effort on Lipsett Lake for each month surveyed and by season(Summer and Winter).

Month	Number of Angler Party Interviews	Total Angler Hours	Total Angler Hours/Acre	Burnett County Average Hours/Acre	Ceded Territory Average Hours/Acre
May	28	1376	3.5	3.8	5.1
June	47	2083	5.3	4.0	6.4
July	30	1932	4.9	3.9	6.9
August	31	1072	2.7	3.1	5.4
September	27	795	2.0	1.9	3.3
October	12	339	0.9	0.5	1.5
December	12	361	0.9	1.1	1.1
January	38	1153	2.9	1.4	1.6
February	72	2030	5.2	1.7	1.5
March	8	98	0.2	0.1	0.2
*Summer Total	175	7597	19.3	17.2	28.6
*Winter Total	130	3641	9.3	4.3	4.4
Grand Total	305	11238	28.6	21.6	33.0

^{*&}quot;Summer" is May-October; "Winter" is December-March

Number of Angler Party Interviews is the number of groups of anglers interviewed by the creel clerk. A party is considered the members of a group who fish together in the same boat, ice shanty, or from shore. The clerk fills out one interview form for each group of anglers. The number of individual anglers actually contacted by the clerk is usually much greater than the number of groups listed in this table since most groups consist of more than one angler.

Total Angler Hours is the estimated total number of hours that anglers spent fishing on this lake during each month surveyed.

Total Angler Hours/Acre is the total angler hours divided by the area of the lake in acres. This is useful if you wish to compare effort on this lake to others.

County Average Hours/Acre is the average angler effort in hours per acre for county lakes that have been surveyed since 1990. This value can be useful in comparisons as well.

Ceded Territory Average Hours/Acre is the average angler effort in hours per acre for inland lakes in the ceded territory surveyed between 1990 and 2013. This value can be used to compare this lake to other lakes in the ceded territory.

^{*}March includes only data collected to the end of the gamefish season.

CREEL SURVEY HISTORY/SYNOPSIS

LIPSETT LAKE, BURNETT COUNTY

CREEL YEAR: 2019-20

				SPECIFIC		SPECIFIC	MEAN
	DIRECTED			CATCH		HARVEST	LENGTH OF
	EFFORT	PERCENT	TOTAL	RATE	TOTAL	RATE	HARVESTED
SPECIES	(Hours)	OF TOTAL	CATCH	(Hrs/Fish)	HARVEST	(Hrs/Fish)	FISH
Walleye	285	1.5%	11	25.1	11	25.1	15.8
Northern Pike	3476	18.3%	1585	3.1	351	10.7	22.4
Muskellunge	953	5.0%	31	30.8	0	NA	0.0
Largemouth Bass	2941	15.5%	2960	1.3	328	13.0	14.3
Bluegill	6213	32.8%	25320	0.3	9769	0.6	7.8
Pumpkinseed	140	0.7%	364	2.8	81	4.0	7.4
Black Crappie	4872	25.7%	7531	0.7	3027	1.6	10.1
Yellow Perch	86	0.5%	654	3.2	49	NA	8.7
Rock Bass	0	0.0%	234	NA	50	NA	8.3

CREEL YEAR: 2010-2011

				SPECIFIC		SPECIFIC	MEAN
	DIRECTED			CATCH		HARVEST	LENGTH OF
	EFFORT	PERCENT	TOTAL	RATE	TOTAL	RATE	HARVESTED
SPECIES	(Hours)	OF TOTAL	CATCH	(Hrs/Fish)	HARVEST	(Hrs/Fish)	FISH
Walleye	1020	5.9%	72	16.7	56	20.0	20.0
Northern Pike	3477	20.0%	3161	1.9	360	10.0	20.3
Muskellunge	712	4.1%	9	0.0	0	0.0	NA
Smallmouth Bass	4	0.0%	6	0.0	0	0.0	NA
Largemouth Bass	4516	25.9%	4416	1.3	373	14.3	14.7
Bluegill	4688	26.9%	17495	0.3	4699	1.0	7.6
Pumpkinseed	446	2.6%	458	2.8	218	5.0	7.5
Black Crappie	2441	14.0%	3113	0.8	1671	1.6	9.5
Yellow Perch	97	0.6%	226	2.2	18	16.7	9.3
Rock Bass	12	0.1%	360	0.9	32	0.0	8.7