


Phase I Environmental Site Assessment

City of Wisconsin Dells Former Nemitz Laundry and Dry Cleaning Property

614 Michigan Avenue Wisconsin Dells, WI

WDNR SAG-511

August 11, 2008





Excellence through experience™

Document Prepared by:

Thomas Pignet

Thomas Pignet, P.E.

Engineer

Ronald J. Anderson, P.G.



1421 US Highway 16 ♦ La Crosse, WI 54601 ♦ 1-800-552-2932 ♦ Fax (608) 781-8893 Email: rona@metcohq.com ♦ www.metcohq.com

August 11, 2008

Mr. Mike Horkan Director of Public Works City of Wisconsin Dells 300 La Crosse St. Wisconsin Dells, WI 53965

Re: Phase I Environmental Site Assessment

Former Nemitz Laundry and Dry Cleaning Property

WDNR SAG-511

Dear Mr. Horkan,

Enclosed is our completed Phase I Assessment of the City of Wisconsin Dells Former Nemitz Laundry and Dry Cleaning Property located at 614 Michigan Avenue in Wisconsin Dells, Wisconsin. This report represents the findings of the assessment in general accordance with ASTM E 1527-00 guidance.

As you know, this Phase I is part of a larger WDNR SAG project (SAG-511). Other parts of the project under this SAG grant are the following:

- Asbestos Inspection, Testing and Assessment of the buildings on-site
- Lead-Based Paint Testing and Assessment of the buildings on-site
- Removal of all containers of chemicals remaining on-site
- Removal / Closure-in-Place, with site assessment sampling, of the fuel oil UST on-site

We have compiled into this single Phase I report, as appendixes, all the reports and/or other information associated with the four items above. They are discussed also in the main body of the report.

We appreciate the opportunity to be of service to the city on this project. Should you have any questions or require additional information, please contact Ron Anderson, Jason Powell, or me at our La Crosse office (800-552-2932).

Sincerely,

Thomas Pignet, P.E.

Engineer.

c: Constantine Tsoris - WDNR

Thomas Piquet

TABLE OF CONTENTS

\underline{Pago}
OBJECTIVE1
SCOPE OF SERVICES
SITE LOCATION2
WATER SUPPLY & SEWER SYSTEMS2
GEOLOGY & HYDROGEOLOGY2
INTERVIEWS3
PROPERTY HISTORY3
PROPERTY INSPECTION5
OTHER SITE INVESTIGATIONS / ASSESSMENTS6
SUMMARY OF ENVIRONMENTAL DATABASE SEARCHES8
DISCUSSION & CONCLUSIONS – RECOGNIZED ENVIRONMENTAL CONDITIONS
STANDARD OF CARE & REFERENCES12
APPENDIXES
A/ FIGURES – Site Maps
O/ USEPA RCRA GENERATORS LIST

METCO has completed a Phase I Environmental Site Assessment of the former Nemitz Laundry and Dry Cleaning property at 614 Michigan Avenue, Wisconsin Dells, Wisconsin.

OBJECTIVE

The purpose of the assessment is to determine the presence or absence of recognized environmental conditions with respect to the subject property. Recognized environmental conditions are defined in ASTM Standard E 1527 as: the presence or likely presence of any hazardous substance or petroleum products on a property under conditions that indicate an existing release, a past release, or a material threat of a release of a hazardous substance or petroleum product in the structures on the property or into the ground, groundwater, or surface water of the property.

SCOPE OF SERVICES

Records and Documents Review

Records and documents from local, state and federal resources, and information supplied by the current owner and others, were reviewed and evaluated. Thirteen state and federal environmental databases were searched for records relevant to the environmental condition of, and potential threats to, the property.

Interviewees

The following people supplied relevant information for this assessment:

Mike Horkan, Director of Public Works, City of Wisconsin Dells (city is current owner)

Joan Wilcox, daughter of Kenneth Knipe (KK) Johnson, former owner (1930s-1940s)

Steve Stuelke, neighbor to west of property, 921 Church St.

Mary Stanton, neighbor to east of property (Stanton Motel)

Nancy Van Dinter, former neighbor (1930s-1940s), on Motel property (father Wm Stanton)

<u>Note:</u> Wayne & Ruth Nemitz, most recent former owners (to 2007) and operators of the business (to ca. 2000), could not be prevailed upon to provide further background information or fill out the environmental questionnaire form. METCO is confident that the other interviews, the historical records, and the site testing and inspection information documented here, were more than sufficient for developing an adequate Phase I ESA of the property.

Site Inspection

An on-site inspection was conducted on May 1, by METCO. Mr. Mike Horkan filled out the 'owners' (City of Wisconsin Dells) portion of the environmental questionnaire checklist of Appendix Q; Tom Pignet of METCO later completed the 'observers' portion.

Report Preparation

The present report summarizes the observations and other factual information acquired that relate to the environmental condition of the property.

SITE LOCATION

The subject property appears to be partly in four contiguous ¼ - ¼ sections, but mostly in:

SE 1/4 of the SW 1/4 of Sec 3 T13 N R6 E, Columbia County

Some parts of the property boundary appear to be in the corresponding NE $\frac{1}{4}$ of the SW $\frac{1}{4}$, SW $\frac{1}{4}$ of the SE $\frac{1}{4}$, and NW $\frac{1}{4}$ of SE $\frac{1}{4}$ – all of Sec 3.

The subject property is a rectangular-shaped parcel of ca. 80 ft (E-W) x 125 ft (N-S), 0.23 acres, on the south side of Michigan Avenue between Church and Capital Streets, Tax Parcel ID 551 – the East 80 ft of Lots 15, 16 and north half of Lot 14, Block 38, Kilbourn City, City of Wisconsin Dells. See maps, Appendix A, and Legal Description, Appendix B.

Address

614 Michigan Avenue Wisconsin Dells, WI 53965 - 1132

Latitude and Longitude

Latitude: 43° 37' 47" North

Longitude: 89° 46' 8" West

Legal Description

See descriptions in the Judgment of Foreclosure of Tax Lien and deed documents in Appendix B.

WATER SUPPLY AND SEWER SYSTEMS

Water Supply, Sanitary Sewer and Storm Water Systems

City of Wisconsin Dells utilities — water, sanitary sewer and storm sewer — have evidently been in place for decades. The wastewater treatment plant is located on the east side (city side) of the Wisconsin River, approximately 1.5 mile south of the subject property.

GEOLOGY AND HYDROGEOLOGY

The elevation of the subject property is approximately 910 feet above Mean Sea Level (MSL).

Soil and Bedrock

Shallow soil sampling in a 2004 Phase II Property Assessment indicated tan, medium- to course-grained sandy soils to depths of 2.5 ft to a maximum of 6.5 ft, at which points sandstone bedrock was encountered. METCO's June-July, 2008 tank closure project on-site found bedrock at approximately 8 ft below ground surface. Other environmental sites in nearby areas of the City of Wisconsin Dells indicate that this bedrock, weathered in its upper reaches, extends at least to 75 ft below ground surface (bgs), at which depth (approximately) the watertable exists.

Hydrogeology

As indicated above, groundwater may be encountered at depths of 75 ft or more. The natural direction of groundwater flow in this area is expected to be to the west, toward the Wisconsin River, ½ mile distant.

Municipal and Private Water Supply Wells

The closest municipal wells (#3 & #6) are located approximately 0.35 - 0.40 mile southeast of the subject property. Municipal wells #1 & #2 are located approximately 0.45 mile to the northwest, near the Wisconsin River. A municipal reservoir is located approximately $\frac{1}{4}$ mile to the northeast and another reservoir 0.45 mile to the southeast. Other City of Wisconsin Dells water system facilities are on the west side of the Wisconsin River.

Surface Waters

The nearest significant surface water is the Wisconsin River, approximately 1/3 mile to the west, flowing generally to the south.

Surface Water Drainage

Surface water drains off the property in all directions: to Michigan Avenue on the north, to the alley to the east, and to the residential properties on the south and west sides. There appears to be somewhat more slope to the south, however, at this location.

INTERVIEWS

Mike Horkan and others with the City of Wisconsin Dells supplied information regarding the City's acquisition of the subject property, city utilities in the area, and filled out the 'owners' portion of the environmental questionnaire (Appendix Q).

Joan Wilcox, Nancy Van Dinter and Mary Stanton supplied some historical background, to the best of their recollection. Wilcox is the daughter of former subject property owner KK Johnson, Van Dinter and Stanton were formerly or are now (Mary Stanton) residents on the Stanton Motel property to the east of the subject property.

Steve Stuelke, a neighbor to the west, across Church Street, supplied some relevant information regarding more recent years, and directed us to other knowledgeable persons.

PROPERTY HISTORY

Subject Property

The earliest record of ownership of the property uncovered for this Phase I ESA showed the property (Lots 15 & 16 and north half of Lot 14) belonging to a Vinnette Wright. We did not determine the time of her accession to ownership, but it appears that she (or some owner even earlier) had installed commercial laundry equipment and that a laundry was operating on the site by the early 1930s at the latest. Ms. Wright sold the property and the laundry equipment and

business to KK (Kenneth Knipe) Johnson in 1933, by a land contract that was completed in 1935, at which time KK Johnson acquired full title.

KK Johnson and wife Margaret sold part of the property (east 80 ft of Lot 16 and north 45 ft of Lot 15), and the laundry business, to Robert Nemitz, in 1946, by land contract. KK Johnson's daughter Joan Wilcox stated that Robert Nemitz had worked in the business for or with KK for at least a decade prior to that sale, with an interlude of WWII service for both of them. The land contract was dated 1/2/1946. We were unable to locate records for the completion of the contract and the final deed transfers of all the property to Robert Nemitz, but we found a 1962 warranty deed transfer for the southern part of it: the east 80 ft of the north half of Lot 14 and the south 5 ft of Lot 15. We assume that at that 1962 date, then, Robert Nemitz and his wife Martha owned the full extent of the subject property.

Joan Wilcox reported that she believed Robert Nemitz moved to expand the laundry business to include dry cleaning soon after his original acquisition – by the late 1940s or early 1950s at the latest.

Robert Nemitz evidently operated this commercial laundry—dry cleaning business until the mid-1980s, at which time it was transferred (1985 land contract, 1987 quit claim deed) to Wayne and Ruth Nemitz. Wayne Nemitz is evidently the nephew of Robert Nemitz.

Wayne and Ruth Nemitz then continued the operations until, reportedly, ca. yr 2000, around which time business operations apparently ceased. The business name in that ending period was reportedly *Quick Service Laundry*, *Inc.* The buildings and equipment then fell into disrepair, and the property's tax assessments fell into arrears.

In late 2007 the City of Wisconsin Dells, the current owner, acquired the property by Judgment of Foreclosure of Tax Lien. The documentation for this, and the 1985-1987 land contract and quit claim deed transfers to Wayne and Ruth Nemitz, are included in Appendix B.

It therefore appears that a commercial dry cleaning and laundry business was operated on the subject property from the late 1940s or early 1950s, with a laundry-only business functioning for several decades prior to that. By the 1950s, perchloroethylene (PCE) was becoming the dry cleaning chemical of choice in the industry and was probably utilized from that period forward. METCO's 2004 Phase II Property Assessment detected PCE in several shallow soil samples.

The WDNR is reportedly planning on conducting further investigations of the property, evidently to include groundwater sampling with monitoring wells. The dry cleaning—laundry main building, and a small garage or storage building on the south end of the property, may be scheduled for demolition in the foreseeable future.

Neighboring Property

West, a vacant lot contiguous to the subject property. This lot formerly had a home on it for several decades, moved off within the last few years. The lot is reportedly owned by Wayne and Ruth Nemitz. Further west, across Church St., is more residential.

Phase I Environmental Site Assessment – August, 2008 City of Wisconsin Dells Former Nemitz Laundry and Dry Cleaning Property

South, residential.

East, a motel facility that has been operating since about 1950, reportedly built in 1949.

North, across Michigan Avenue, residential.

PROPERTY INSPECTION

Date Conducted

May 1, 2008

Personnel Inspecting

Tom Pignet, Ron Anderson, Jason Powell – METCO.

Purpose

To observe areas of recognized environmental conditions, if any

Observations

Buildings and Structures

See Figure A-3 in Appendix A. There are two building structures on the subject property: (1) the main commercial laundry – dry cleaning operating facility; and (2) a small storage and/or garage building on the south end of the property.

The small storage building is in very bad repair, open to the weather, and with mounds of assorted solid debris within it, none of evident environmental concern.

The main building has been largely gutted, and also has a great deal of 'deconstruction' and other debris strewn about. There remained some of the main operating units – boiler and heating systems, two commercial dryers, dry cleaning processing unit with solvent recovery—filtering units.

Professional asbestos and lead-based paint inspectors were brought in to test and evaluate the buildings on this date. Various test samples for asbestos were taken, along with field instrument measurements for lead-in-paint. The final reports are included in Appendixes S and T. See also the section on OTHER SITE INVESTIGATIONS below.

Storage Areas and/or Containers

Several drums of liquids, partial or full, were located in the dry cleaning process area at the time of the inspection. The equipment had significant solvent in its 'sump' reservoir – presumably perchloroethylene (PCE) – the reservoir of an estimated 30 gallons capacity. Various containers of 'chemicals', evidently mostly PCE under various trade names, were still present. [These have all been removed. See Appendix V for a summary listing of the containers and the disposal invoice.]

A vent or fill pipe was noted at the edge of the alley on the main building's east side, very near the building wall. Some digging by METCO uncovered further evidence for an underground storage tank, likely for heating oil. METCO arranged for that UST to be closed and abandoned

in-place on June 18, 2008, with the required tank basin soil sampling (see the section on OTHER SITE INVESTIGATIONS below).

A drum with some liquid inventory was noted outside the main building, on the west side. This was removed by Safety Kleen.

Roads and Adjoining Properties

The subject property is bounded by Michigan Avenue on the north; a north-south alley on the east that connects Michigan and Wisconsin Avenues and separates the subject property from its neighbor to the east, the Stanton Motel; residential property on the south; and a vacant lot on the west. It is reported that the now-vacant lot had a residence up to a few years ago when the home was moved off the lot.

Vegetation and Ground Surface Conditions

Much of the 125 ft x 80 ft parcel is taken up by the main building and the small dilapidated shed. There are small gravel drive / parking areas on some of the remaining real estate. The main areas for vegetation are on the north, west and south boundaries, with some significant growth of trees and shrubs on the west and south. None of the vegetation indicated any obvious environmental stress.

OTHER SITE INVESTIGATIONS / ASSESSMENTS

Phase 2 Property Assessment (August, 2004). See Appendix R for documentation and project summary data. Seven hand samples were taken at a nominal 2.5 ft depth. Three were on the outside west side of the building, near the dry cleaning processing unit, seven were on the outside south side of the building. All of these showed perchloroethylene (PCE) detects, ranging from 32 to 1930 ppb-in-soil. The three largest levels (341 - 1930 ppb) were found at the west side location. In addition, two geoprobe samples were taken on the east side, near the assumed fuel oil AST area. These were at maximum geoprobe depths of 5 - 6.5 ft, at bedrock refusal. No VOCs were detected. The site map indicating the sample locations can be found in Appendix U, as part of the Tank Closure Site Assessment Report (July, 2008).

Asbestos Testing (May, 2008). See Appendix S for the Asbestos Inspection Report by General Engineering Company. Eighteen samples were taken from the two buildings on-site, of which nine showed evidence of asbestos content in amounts > 1%, some of it 'friable'. The areas highlighted in the report of Appendix S need to be specially cleared prior to any demolition activities, or specially handled (e.g. wetting), depending on the relevant asbestos category indicated. There may be landfill restrictions / requirements as well.

Lead-Based Paint Testing (May, 2008). See Appendix T for the Lead-Based Paint Testing Summary Report by Assurance Inspection Services, LLC. Lead was tested for with a field instrument (X-Ray Fluorescence, XRF). Seventy areas of the two buildings were spot-tested in this way, with 21 showing 'positive' evidence of lead content (> 0.7 mg/cm², the more stringent Wisconsin standard). There should be no landfill restrictions, but personnel protection during any demolition work must be considered. The demolition contractor must be notified of the

presence of lead-based paint and may ask for the Summary Report of Appendix T. And naturally, the demolition should be planned to minimize convection of dust to the neighbors, etc.

Tank Removal Site Assessment (June, 2008) An underground storage tank (UST) was noted (by its fill pipe) on the east side of the building, along the alley. On June 18, METCO had the tank (estimated 1000 gallon size) closed / abandoned-in-place, with soil sampling of the tank basin. The sampling results showed one sample 'no detect' for DRO (diesel range organics) and one sample detecting DRO at 43.9 ppm-in-soil. These samples were taken between 4 and 8 ft below ground surface, at or below the UST level. In 2004, in a Phase II Property Assessment, geoprobe soil sampling conducted by METCO near the tank but somewhat farther away than this more recent tank removal sampling found no VOC detects in that area (two samples up to 6.5 ft depth). See Appendix R for the full Tank Removal Site Assessment report.

Assessment of Vapor Intrusion Potential (2008). This addresses a new ASTM (E 2600) standard for Phase I ESAs that provides guidance for evaluating the potential for contaminant vapor intrusion into buildings on the property. [The standard addresses only indoor air emissions emanating from contaminated soil or groundwater.] Since plans for the property at this point are to demolish and remove the buildings in the near future, this assessment applies mainly to any future building construction. The environmental database searches and more detailed knowledge of recent testing on the property indicate two potential sources of such vapors: [1] known perchloroethylene (PCE) contamination in shallow soils on-site, and [2] petroleum contamination from the Coco Cola Bottling of WI Dells LUST site (Closed), ca. 500-550 ft to the east-southeast of the property.

The risk from the closed nearby LUST site would appear to be minimal. It is likely that contamination from that site could migrate to the subsurface of the subject property only via groundwater, but groundwater is estimated to be 75 ft or more below ground surface, a substantial barrier to petroleum contamination vapors reaching any likely future buildings. [The current buildings appear to be slab-on-grade.]

The on-site shallow PCE contamination is more problematic and may have to be evaluated further if new building construction is contemplated. We can say that the maximum top-4 ft contamination measured to-date (July, 2004), 1.93 ppm-in-soil, is well below the maximum allowed by the EPA's soil screening level for inhalation (EPA calculations website, Method 1) – 15 ppm-in-soil for PCE. This screening level, however, is for simple exposure to the soil in the open air, not for possible collection of vapors within a building, which may allow concentrations to build up. More detailed engineering evaluation may be necessary for any future building construction on the property, with various possible ways to ameliorate the problem, if any.

It should be noted that the WDNR plans more extensive testing of the site for chlorinated hydrocarbons and other VOC contaminants, including the installation of monitoring wells for groundwater sampling. These results, and any additional shallow soil sampling results, would all be relevant to this question. The very minimal detection of DRO (43.9 ppm-in-soil) in the recent heating oil UST closure-abandonment, if of any possible concern, may be addressed in this future sampling project. The WDNR is aware of the tank basin results.

SUMMARY OF ENVIRONMENTAL DATABASE SEARCHES

The following thirteen databases (eight state and five federal) were searched according to the nominal 'distance from site' criteria of the ASTM 1527 guideline. We believe these thirteen databases are more than sufficient review for the subject property under assessment here. The current ASTM standard suggests several additional databases (as named in the ASTM standard) that are not readily accessed. These include Federal Delisted NPL sites, Federal CERCLIS NFRAP sites, Federal RCRA CORRACTS facilities and non-CORRACTS TSD facilities, and Federal institutional control/engineering control registries. Their contents seem to be effectively covered by one or more of the thirteen that we do summarize here. The Federal ERNS list, as a website, appears to have been taken down within the past few years and so we have substituted for it the FRS (Facility Registration System) database, which may again connect with some of the others not otherwise accessible. Tribal site lists, also sparse and evidently incomplete, are basically irrelevant for the subject property, as there appear to be no tribal lands near the subject property. The known history of the property, relatively simple, strengthens the judgment that the environmental databases searched in this Phase I ESA are more than adequate.

Wisconsin Underground & Aboveground Storage Tanks (USTs &ASTs) Minimum search distance: subject property and adjoining properties

The Wisconsin Department of Commerce tank database was searched with several search keys for street names adjoining the subject property within the City of Wisconsin Dells – with spelling variations. This search produced just one relevant record – a 1,000 gallon, in-use fuel oil tank on neighboring (motel) property adjoining on the east. The list of six tanks total (Church St., Capital St., Michigan Ave.) is given in Appendix D, with the single tank within the minimum search distance indicated by 'Yes', and re-summarized here. In Appendix D we include also the individual 'tank detail' form for this record.

Owner	Tank Type	Commerce	ID Address	Contents	Size	Status
Alta Stanton	UST	270200	931 Capital St.	Fuel Oil	1,000 Gal	In-Use

It may be noted that an unlisted ca. 1000 gallon fuel oil UST was found on the subject property and later abandoned in-place (see Appendix U).

Wisconsin Leaking Underground Storage Tanks (LUST) Sites Minimum search distance: 0.5 miles

The WDNR BRRTS database was searched for LUST sites in the City of Wisconsin Dells. 17 records were found, 11 within the minimum search distance, or near it. We summarize the single one of these sites that may possibly be of concern – the subject property lies between it and the Wisconsin River, and it is relatively close (500-550 ft). The full BRRTS list, with those within the minimum search distance indicated by 'yes', and the Remediation Activity Details listings for the 'Coco Cola' site, are given in Appendix E.

Activity Number	Name	Address	Type	Status
[03-11-000306]	Coco Cola Bottling of	919 Bowman Rd	LUST	Closed
	Wis Dells			

Wisconsin Emergency Response Program (ERP)

Minimum search distance 0.5 miles

The WDNR BRRTS database was searched for ERP sites in the City of Wisconsin Dells. Five activities were found, 4 sites within the minimum search distance, as indicated in Appendix F. One of these sites is on the subject property itself, with the basic record re-summarized below. The full BRRTS list, with those within the minimum search distance indicated by 'yes', and the Remediation Activity Details listing for the 'Nemitz Laundry' site, are given in Appendix F.

Activity Number	Name	Address	Type	Status
[02-11-537751]	Nemitz Laundry	614 Michigan Ave	ERP	Open

Wisconsin Spills List

Minimum search distance: 0.5 miles

The WDNR BRRTS Spills database was consulted for recorded spill sites in the City of Wisconsin Dells. Thirteen records were found, with 4 sites within the minimum search distance, and a few more of uncertain location. The full BRRTS list, with those within the minimum search distance indicated by 'yes'.

Wisconsin Waste Disposal Sites

Minimum Search Distance: 0.5 miles

The WDNR Registry of Waste Disposal Sites database (Solid Waste Landfills Licensed in Wisconsin for year 2007) was consulted for waste disposal sites. There were two listed for Columbia County and three for Sauk County. None of these were within the minimum search distance. Additional 'Advanced' searches of the WDNR BRRTS database (remediation) for Action Code 805 = 'Licensed Landfill or Historic Fill Site' also indicated zero sites for both Columbia and Sauk Counties. This is documented In Appendix H.

Wisconsin Brownfield Sites

Minimum Search Distance: 0.5 miles

The Wisconsin Department of Commerce database in its ERS Tracker, which may indicate Brownfield sites, was consulted for sites in the City of Wisconsin Dells. 36 sites were listed, many of them duplicates of LUST-ERP sites indicated above, and many others outside the minimum search distance. Only the Coca Cola Bottling of La Crosse site (919 Bowman Ave), indicated in the LUST database above as Coco Cola Bottling of WI Dells, appears to be of any concern. See above. The subject property itself is now also a Brownfield Site, under SAG – 511, but it is not yet recorded in this ERS Tracker database. The complete ERS Tracker listing is given in Appendix I.

Wisconsin VPLE Sites

Minimum Search Distance: 0.5 miles

The WDNR Registry of 'Voluntary Party Liability Exemption' sites (BRRTS database) was consulted for VPLE sites within the City of Wisconsin Dells, both Columbia County and Sauk County, Wisconsin. Zero VPLE sites were found, as documented in Appendix J.

Wisconsin Institutional Controls Sites

Minimum Search Distance: Subject Property Only

The WDNR BRRTS Registry was searched (Advanced Searches, ERP-LUST-SPILL-ABANDONED CONTAINER-GENERAL PROPERTY, Action Code 56) for sites closed with 'Land Use Controls at Closure', in the City of Wisconsin Dells, Columbia County, Wisconsin. None were found, as documented in <u>Appendix K</u>. Therefore, <u>No Institutional Controls Sites</u> were found within the minimum search distance.

National Priority List (NPL)

Minimum Search Distance 1.0 miles

The USEPA National Priority List was searched for NPL sites. Columbia County and City of Wisconsin Dells, Wisconsin, were the search keys. No NPL citations were found, as documented in Appendix L. Therefore, No NPL Sites were found within the minimum search distance.

Facility Registration System (FRS)

Minimum search distance: subject property only

The older EPA ERNS database appears no longer accessible and we now substitute the FRS (Facility Registry System). The USEPA FRS registry database was consulted using City of Wisconsin Dells, Columbia County, WI, and a large number of 'Program Categories' and also 'Interest Type' search keys. <u>Eighty citations were found, some of them duplicates across the search keys, and many beyond the minimum search distance</u>. but none within the minimum search distance. A few are duplicates of the LUST-ERP-SPILL listings above, but none within the minimum search distance for this category. See the listing in Appendix M.

Comprehensive Environmental Response, Compensation and Liability Information System (CERCLIS)

Minimum search distance: 0.5 miles

The USEPA CERCLIS database was consulted for CERCLIS sites, both Active & Archived (NFRAP). Both Columbia and Sauk Counties, and the City of Wisconsin Dells, Wisconsin, were used as search keys, as documented in <u>Appendix N</u>. <u>Zero sites were listed</u>.

Therefore, zero CERCLIS Sites, either Active or Archived, were found within the minimum search distance.

Resource Conservation and Recovery Act (RCRA) generators list

Minimum search distance: subject property and adjoining properties

The USEPA RCRAInfo database was searched for RCRA generators, for small quantity generators (SQGs), large quantity generators (LQGs) and conditionally exempt generators (CEGs). Columbia County and City of Wisconsin Dells, Wisconsin, were the search keys. Zero LQGs, 6 SQGs, and 11 CEGs were cited, as documented in <u>Appendix O</u>. None were found within the minimum search distance. Therefore, <u>Zero RCRA Generators ('Handlers') were</u> found within the minimum search distance.

USEPA RCRA Treatment, Storage or Disposal (TSD) Facilities Minimum search distance: 1 Mile

The USEPA RCRAInfo database was consulted for a listing of TSD Facilities. Both Columbia and Sauk Counties, and the City of Wisconsin Dells, Wisconsin, were used as search keys. Zero citations were found, as documented in <u>Appendix P</u>. Therefore, <u>Zero TSD Facilities (evidently both CORRACTS)</u> were found within the minimum search distance.

DISCUSSION & CONCLUSIONS - RECOGNIZED ENVIRONMENTAL CONDITIONS

There is a recognized environmental condition on the property due to measurable levels of perchloroethylene (PCE) found in 2004 soil sampling. After that finding, the Wisconsin DNR placed the site in its Environmental Repair Program (ERP) and evidently plans further investigation, including groundwater monitoring wells.

One soil sample taken during the heating oil UST closure and abandonment-in-place (July, 2008) yielded a low concentration of DRO (diesel range organics), but so low that the WDNR may not consider further investigation of the tank basin area necessary.

Asbestos-containing building materials and lead-based paint evidence was also found in recent testing (May, 2008). These particular concerns, with proper management in the planned building demolition and removal, should disappear in that project.

The known history of the property, and especially its use as a commercial laundry since the 1930s or earlier, and as a dry cleaning operation from the late 1940s or early 1950s (when PCE was rapidly becoming the dry cleaning solvent of choice in the industry), is consistent with all the above findings.

The environmental database searches indicated only one nearby property, two blocks to the east-southeast, that may conceivably be of some concern: a closed LUST site (Leaking Underground Storage Tank site) at a former Coca Cola bottling plant. Depth to water is estimated at ca. 75 ft in this area of town, however, so the concern of significant contamination of the subject property from this source must be considered low.

Contaminant vapor intrusion (into any future buildings constructed on the property) is more problematic, given the fact of measured PCE in shallow soils. If future construction is ever contemplated, a more detailed assessment of the possibility may be called for, and if necessary steps taken to minimize or block it (e.g., shallow soil excavation, building construction design, etc.).

STANDARD OF CARE

This report summarizes all relevant observations recorded for the Phase I Assessment: site inspection, review and evaluation of all known site sampling and testing, interviews and records searches for the subject property and nearby properties. The user of this document should understand that the assessment represents a relatively cursory review that is intended to uncover and highlight obvious potential environmental liabilities. This report should not be construed as a thorough or exhaustive investigation of the subsurface, water, or air quality. METCO cannot and will not offer this report as a guarantee or recommendation regarding legal responsibilities or financial soundness of the property.

After review of the report, should the client desire further investigation and/or sampling of areas of concern, METCO would be willing and able to continue investigation of the property.

REFERENCES

Standard E 1527 – 05. Standard Practice for Environmental Site Assessments: Phase I Environmental Site Assessment Process. Copyright by ASTM, 2006.

Phase 2 Property Assessment, METCO, 8/24/04. [Copy supplied in Appendix R of this report]

Asbestos Inspection Report, GENERAL ENGINEERING COMPANY, May 2008. [Copy supplied in Appendix S of this report]

Lead-Based Paint Testing Summary Report, No. 58001, ASSURANCE INSPECTION SERVICES, May 1, 2008. [Copy supplied in Appendix T of this report]

Tank Closure Site Assessment Report, METCO, 7/24/08. [Copy supplied in Appendix U of this report]

"An Area of Concern", regarding ASTM E 2600, the new vapor intrusion screening standard; *Pollution Engineering*, April, 2008.

Seamless USGS Topographic Maps on CD-ROM [National Geographic]

Thirteen Environmental Databases:

- Wisconsin Department of Commerce [2]
- Wisconsin Department of Natural Resources [6]
- US Environmental Protection Agency [5]

APPENDIX A / FIGURES - Site Maps

TOPO! map printed on 08/18/04 from "Wisconsin.tpo" and "Untitled.tpg"

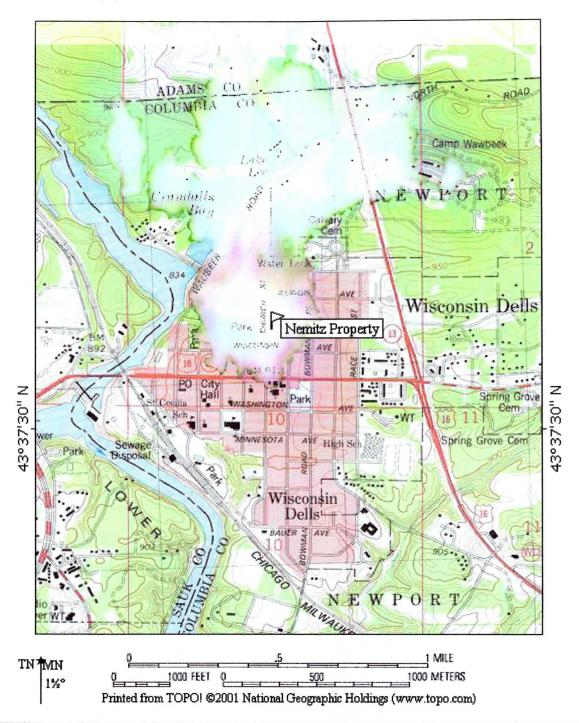

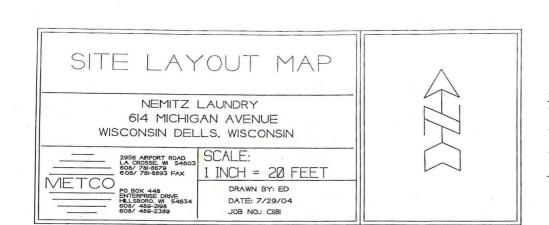


FIGURE 1 SITE LOCATION MAP

NEMITZ PROPERTY – CITY OF WISCONSIN DELLS, WI
WISCONSIN SEAMLESS USGS TOPOGRAPHIC MAPS – ON CD-ROM





. GEOPROBE BORING LOCATION

- HAND SAMPLE LOCATION

- OVERHEAD LINES
 - WATER LINE
 - SANITARY SEWER LINE
 - NATURAL GAS LINE

PHASE 2 PROPERTY ASSESSMENT RESULTS (7/28/04)

HS-I (2.5 FEET) - 1.93 PPM TETRACHLOROEHENE HS-2 (2.5 FEET) - 0.507 PPM TETRACHLOROEHENE HS-3 (2.5 FEET) - 0.341 PPM TETRACHLOROEHENE 0.479 PPM ISOPROPYLBENZENE HS-4 (2.5 FEET) - 0.141 PPM TETRACHLOROEHENE HS-5 (2.5 FEET) - 0.527 PPM TETRACHLOROEHENE HS-6 (2.5 FEET) - 0.121 PPM TETRACHLOROEHENE HS-7 (2.5 FEET) - 0.032 PPM TETRACHLOROEHENE G-I (3.5-5 FEET) - NO VOC DETECTS

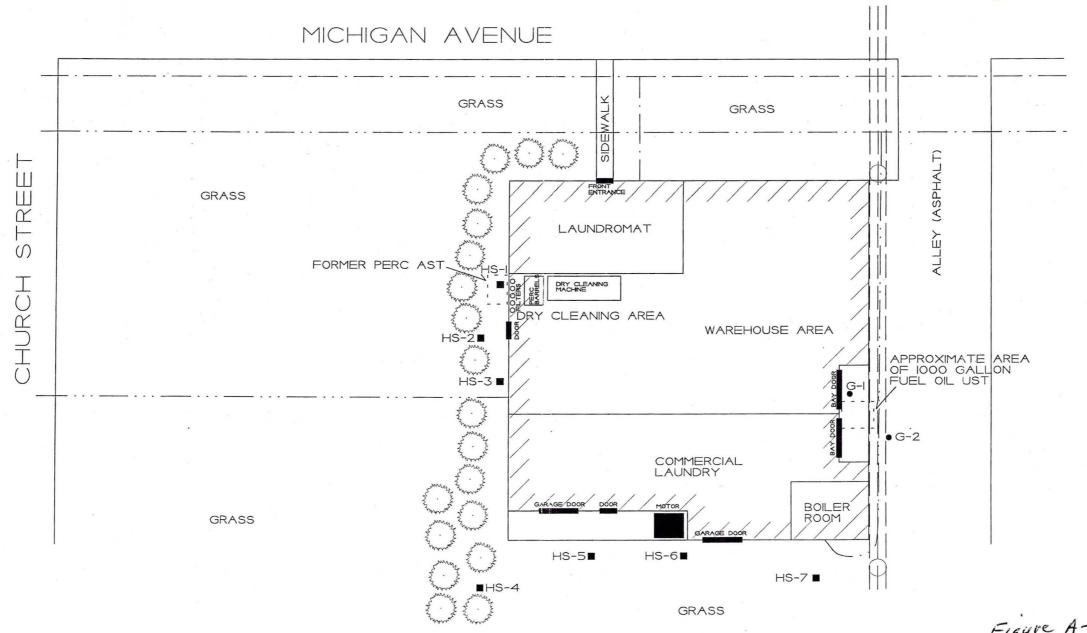


Figure A-3

APPENDIX B / DEED DOCUMENTATION

In the Matter of the Foreclosure of a Tax Lien by Columbia County for Parcel Number 551, City of Wisconsin Dells

Case No. 07 CV 460

JUDGMENT OF FORECLOSURE OF TAX LIEN

The above-entitled action having come on before the court for foreclosure of tax lien by proceeding In Rem pursuant to the provisions of Sec. 75.521, Wis. Stats.; the Petitioner, Deborah Raimer, County Treasurer, appearing by her attorney, Joseph Ruf, III; and also appearing, Attorney Mark Lawton duly appointed Guardian ad Litem for all persons known or unknown, who have, or may have, an interest in the lands described in the said Tax Lien and those persons who are, or may be minors or incompetents at the time of the filing of such tax lien, pursuant to Sec. 75.521(12), Wis. Stats., and

It appearing that proceedings to foreclose tax lien by Columbia County were commenced by filing a Tax Lien for Parcel No. 551, City of Wisconsin Dells, with the Clerk of Court for Columbia County, pursuant to Sec. 75.521, Wis Stats., and

It further appearing that the necessary Petition and Affidavit was made by Deborah Raimer, County Treasurer for Columbia County, and that the necessary Affidavit of Publication was made by the authorized representative of the Portage Daily Register; and

It further appearing that the last day for the redemption of said tax lien was fixed as November 30, 2007, and that as of December 21, 2007, at 9:00 a.m., Parcel No. 551, City of Wisconsin Dells, remained unredeemed and is affected by this Judgment; and

It further appearing that pursuant to Sec. 75.17, Wis. Stats., the City of Wisconsin Dells requested that Columbia County take a tax deed for Parcel No. 551, City of Wisconsin Dells, and transfer ownership of said parcel to the City of Wisconsin Dells for no consideration; and

It further appearing that Columbia County assigns its right to a final judgment in this case to the City of Wisconsin Dells.

NOW, THEREFORE, IT IS ORDERED AND ADJUDGED that the City of Wisconsin Dells is vested with an estate in fee simple absolute in Parcel No. 551, City of Wisconsin Dells, and that all unpaid taxes and charges assessed against said parcel are hereby cancelled.

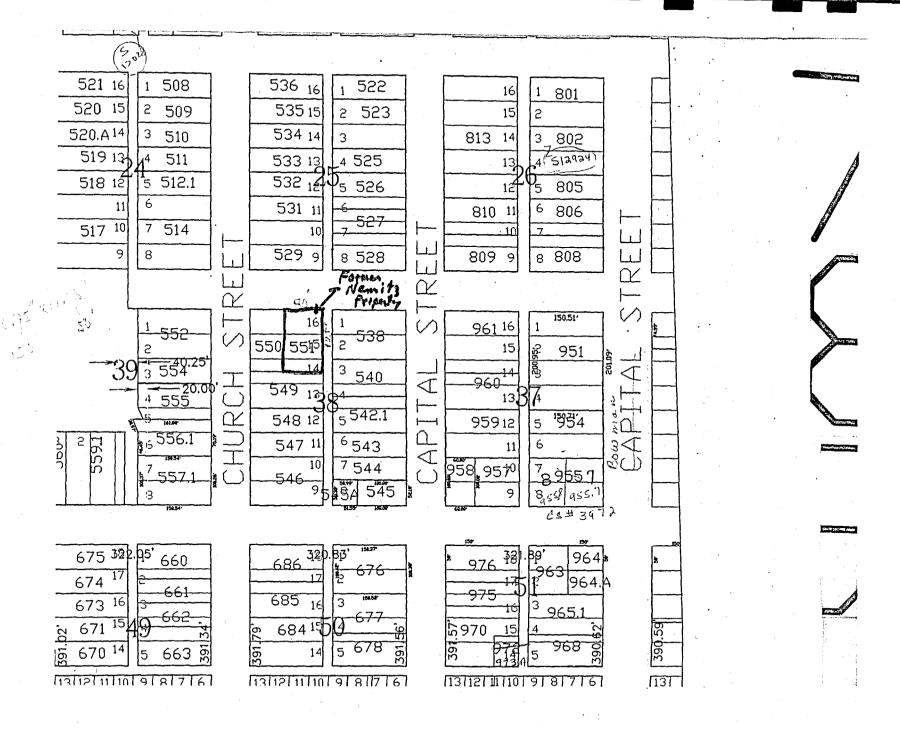
COUNTY OF COLUMBIA
CERTIFIED COPY
Certify this is a true and exact copy of the original of which am legal custodian for the Circuit Court of Columbia County Signed Bx
Clerk of Court/Deputy Clerk

DEC 2 / 2007

IT IS FURTHER ORDERED AND ADJUDGED that all persons, both artificial and natural, including the State of Wisconsin, infants, incompetents, absentees and nonresidents, who may have had a right, title, interest, claim, lien or equity in such lands and all persons claiming under and through them, or any of them from and after the last day fixed for redemption of said tax lien, are forever barred and foreclosed of such right, title, interest, claim, lien or equity of redemption.

Dated: December _____, 2007

Judge James O. Miller, Branch III



NO. 318 AV 538	458610)		H.C. Miller Company
DOCUMENT NO.			STATE BAR OF WI QUIT CLA THIS SPACE RESERVED	IM DEED
Robert Nemitz and Martha individually and as husba		STATE	OF WISCONSIN BIA COUNTY	ss
uit-claims to Wayne E. Nemitz husband and wife as joint t	and Ruth R. Nem		ved for record this	87. at 8:00 A
nessand and wife as joint t	·	Ma	rian Robins	Reg. of Duc
he following described real estate in tate of Wisconsin:		County,	RETURN TO	
E 80' of N1 Lot 14 & S5' of Block 38; KILBOURN CI Wis Dells V287-119 R227-5	.TY			
WIR DELIG V207-119 K227-3	5 8		Tax Key No	
		•		
		•	•	
	FEE NO3_ EXEMPT			
		•		•
This homestead propert				
(is) (is not)	day of	May		7
			402 m	<i>-</i>
	(SEAL)	_ (Paker)	1 Dmes	(SEAL)
	(SEAL)	Martha	Meni	(SEAL)
AUTHENTICATION Signatures authenticated this	day of	STATE OF WISCON		s.
		Personally came	before me, this	d
LE: MEMBER STATE BAR OF WISC	CONSIN		Menny	
authorized by § 706.06, Wis. Stats.) This instrument was drafted by				
Martha Merrito	<u>.</u>)		the person 5 who ex acknowledged the sa	
		* Alexan	mmen	جسم

S mer.

441589 DOCUMENT NO: STATE BAR OF WISCONSIN FORM 11-1982 LAND CONTRACT
Indivised and Corporate
ITO BR USED FOR ALL TRANSACTIONS WHERE OVER
ACT TRANSACTIONS
ACT TRANSACTIONS
ACT TRANSACTIONS
ACT TRANSACTIONS Contract, by and between <u>Rebert Nemitz and M.</u> Nemitza individually and as husband and wife Robert Nemitz and Martha whether one or shore) and MAYNG.E. Nemitz and Ruth R. Nemitz, husband and wife as joint tenants .A.D. 19 85. . n. 8:00 A.M. ... ("Purchaser", whether one or more). Yondor sells and agrees to convey to Purchaser, upon the prompt and full per-Navau Gobinson region formance of this contract by Purchaser, the following property, together with the rents, profits, fixtures and other appurtenant interests (all called the "Property"), . County, State of Wisconsin K.S. Stewns A part of Lots 15 and 16, Block 38, City of Wisconsin Dells, described as commencing at the Northeast corner of Lot 16, thence West along the North line of said Lot Box 437, Leadsburg, 53957 80 feet, thence South 95 feet, thence East 80 feet to Tax Parcel No the East line of Lot 15, thence North 95 feet to the place of beginning. *Kilbourn City The Purchaser herein shall not be permitted to sell, assign, or enter into a contract for the sale of any portion of the above described real estate during the life of this Purchaser agrees to purchase the Property and to pay to Vender at 901 Capital St., the sum of \$.50,000.00 in the following manners (a) \$.00khing. the sum of \$.50,000,00 in the following manners (a) \$.00khlng in the secution of this Contract; and (b) the balance of \$.60,000,00 in the per sum of \$.60,000,00 in the balance outstanding from time to time at the rate of 1122 por cent per annual per cent per cen hereof on the balance outstanding from time to time at the rate of until paid in full, as follows: Monthly payments of \$843.58, payment to apply first on interest, the balance on principal The first payment to be made on May 1, 1985 and on the first day of each month thereafte until April 1, 1995. The entire balance is to be paid in full on April 1, 1995. * Any payment over and above the monthly required payment shall be credited upon principal and subsequent payments of principal and interest shall be on the reduced principal amount of such payment. Following any default in payment, interest shall accrue at the rets of 1.32... % per annum on the entire amount in default (which shall include, without limitation, delinquent interest and, upon acceleration or maturity, the entire principal balance). Payments shall be applied first to interest on the unpaid belance at the rate specified and then to principal. Any XXXXXXXXXXXXXX In the event of any prepayment, this context shall not be trouted as in default with respect to payment so long as the unpuld balance of principal, and interest (and in such case accruing interest from month to month shall be treated as unpuld principal) is less than the amount that said indubtedness would have been had the monthly payments been made as first specified above; provided that monthly payments shall be continued in the swart of credit of any proceeds of insurance or condomnation, the condomned premises being thereafter excluded horsfrom. Purchaser states that Purchaser is satisfied with the title as shown by the title evidence submitted to Purchaser for examination excepts Purchaser agrees to pay the cost of future title evidence. If title svidence is in the form of an abstract, it shall be retained by Vendor until the full purchase price is paid.


DOCUMENT INU. STATE BAR OF WISCONSIN FORM 11 - 1982 LAND CONTRACT
Individual and Corporate
FOR ALL TRANSACTIONS WHERE OVER
HOED AND IN OTHER NON-CONSUMER
AGT TRANSACTIONS) Contract, by and between ... Robert Newltz and Martha Remitz. individually and as husband and wife TE OF WISCONSIN , ss whether one or more) and MaxRe.E. Namitz and Ruth R. Memitz, husband and wife as joint tenants Received for record this ("Purchaser", whether one or more). Vender sells and agrees to convey to Purchaser, upon the prempt and full per-Marian Robinson Agis of County, State of Wisconsing K.S.Stevens A part of Lots 15 and 16, Block 38, City of Wisconsin Dells, described as commencing at the Northeast corner of Lot 16, thence West along the North line of said Lot 80 feet, thence South 95 feet, thence East 80 feet to Tax P. the East line of Lot 15, thence North 95 feet to the place. Box 437, Readsburg, 5595 of beginning. *Kilbourn City The Purchaser herein shall not be permitted to sell, assign, or enter into a contract for the sale of any portion of the above described real estate during the life of this contract. Purchaser agrees to purchase the Property and to pay to Vender at 901 Capital St., Wis. the sum of \$.50,000.00 in the following manner: (a) \$.00khilug at the execution of this Contract; and (b) the balance of \$.60.000.00 in the palane such as the part of the balance of \$.60.000.00 in the balance of \$.60.0, together with interest from date hereof on the balance outstanding from time to time at the rate of until paid in full, as follows: Monthly payments of \$843.58, payment to apply first on interest, the balance on principal The first payment to be made on May 1, 1985 and on the first day of each month thereafte until April 1, 1995. The entire balance is to be paid in full on April 1, 1995. Any payment over and above the monthly required payment shall be credited upon principal and subsequent payments of principal and interest shall be on the reduced principal amount of such payment. Following any default in payment, interest shall accrue at the rate of 1.32.... % per annum on the entire amount in default (which shall include, without limitation, delinquent interest and, upon acceleration or maturity, the entire principal balance). Payments shall be applied first to interest on the unpaid balance at the rate specified and then to prin XXXXXXXXXXXXX In the swent of any prepayment, this contract shall not be treated as in default with respect to payment so long as the unpul delance of principal, and interest (and in such case accruing interest from month to month shall be treated as unpul principal) is less than the smouth that said indubtedness would have been had the monthly payments been made as first specified above; provided that monthly payments shall be continued in the swent of credit of any proceeds of insurance or condemnation, the condemned premises being thereafter excluded herefrom. Purchaser states that Purchaser is satisfied with the title as shown by the title avidence submitted to Purchaser for examination excepts


Purchaser agrees to pay the cost of future title evidence. If title avidence is in the form of an abstract, it shall be retained by Yendor until the full purchase price is paid.

441589


Phase I Environmental Site Assessment – August, 2008 City of Wisconsin Dells Former Nemitz Laundry and Dry Cleaning Property

APPENDIX C/SITE PHOTOS










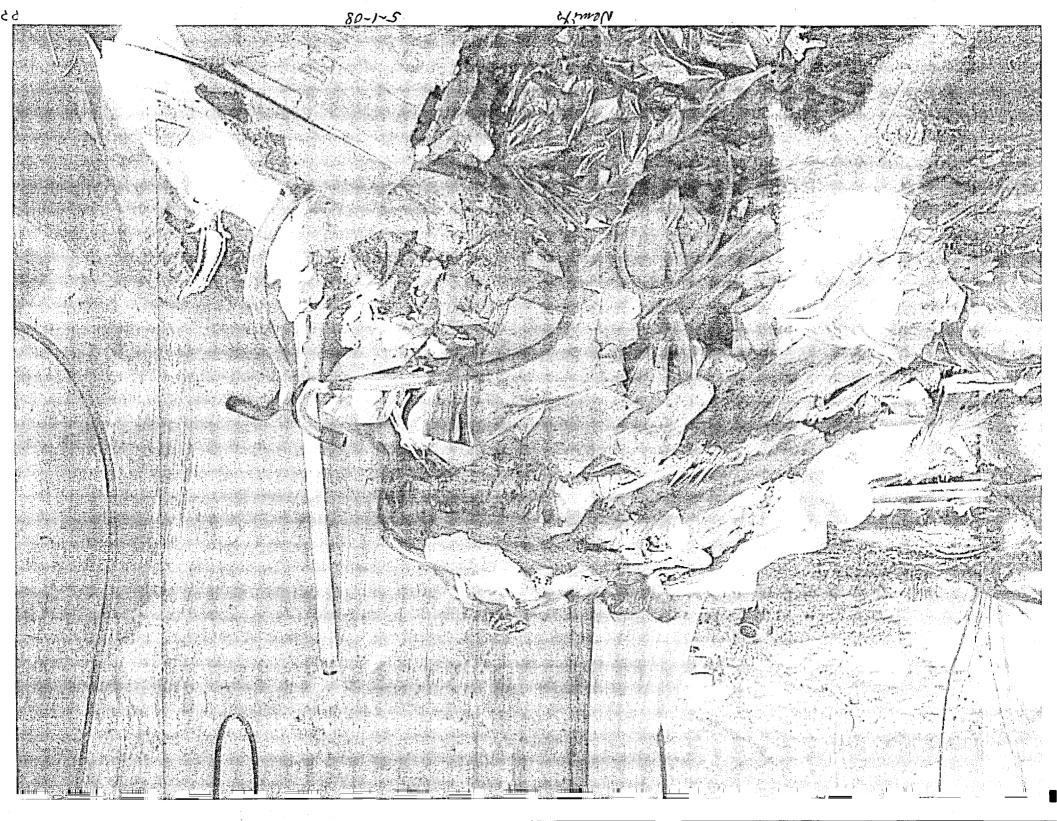
Newi 12

5-1-08







































APPENDIX D / DCOMM REGISTERED TANKS LIST



Petroleum Programs Home

Search Instructions

Search by Tank ID

Search by Site, Owner, or Tank Characteristics

Tank List

Searching for:

Street address = Capital St County Code = 11 Municipality = WISCONSIN DELLS

Number of matching records: 2

Facility Size **Type** ID **Address Status Contents Cust ID** Owner (gals) County: COLUMBIA, FDID: 1112 - Kilbourn, Municipality: CITY OF WISCONSIN DELLS 931 CAPITAL 277438 ALTA STANTON In Use Fuel Oil 1000 270200 52223 UST 901 CAPITA NO In Use Fuel Oil 275 270284 119784 353872 R C NEMITZ **UST** ST Download

Close this response window



This document was last revised: 10 November 2004



Petroleum Programs Home

Search Instructions

Search by Tank ID

Search by Site, Owner, or Tank Characteristics

http://apps.commerce.state.wi.us/ER_Tanks/TankList

Tank List

Searching for:

Street address = Church St County Code = 11 Municipality = WISCONSIN DELLS

Number of matching records: 4

Type	ID	Facility ID	Address	Status	Contents	Size (gals)	Cust ID	Owner	
Coun	ty: COL	UMBIA, F	DID: 1112 - K	Kilbourn	, Municipalit	ty: CITY	OF WISC	ONSIN DELLS	
1. UST	270313	<u>87715</u>	809 CHURCH ST	In Use	Leaded Gasoline	300	317798	HENRYS TV	No
2. UST	270347	82689	809 CHURCH ST	In Use	Fuel Oil	258	312339	GERALD L HENRY	ND
3. UST	270242		1130 CHURCH ST			200	332164	KENNETH G DICKINSON	No
4. UST	270226	<u>108748</u>	619 CHURCH ST	In Use	Fuel Oil	250	342269	MARY C GAVRINSKI	No
Down	load								

Close this response window



This document was last revised: 10 November 2004



Petroleum Programs Home

Search Instructions

Search by Tank ID

Search by Site, Owner, or Tank Characteristics

Tank List


Searching for:

Street address = Church Street County Code = 11 Municipality = WISCONSIN DELLS

Information not available

Type ID Facility ID Address Status Contents Size (gals) Cust ID Owner

Close this response window



This document was last revised: 10 November 2004



Petroleum Programs Home

Search Instructions

Search by Tank ID

Search by Site, Owner, or Tank Characteristics

Tank List

Searching for:

Street address = Michigan Ave County Code = 11 Municipality = WISCONSIN DELLS

Information not available

Type ID Facility ID Address Status Contents Size (gals) Cust ID Owner

Close this response window



This document was last revised: 10 November 2004



Petroleum Programs Home

Search Instructions

Search by Tank ID

Search by Site, Owner, or Tank Characteristics

Tank List

Searching for:

Street address = Michigan Avenue County Code = 11 Municipality = WISCONSIN DELLS

Information not available

Type ID Facility ID Address Status Contents Size (gals) Cust ID Owner

Close this response window



This document was last revised: 10 November 2004



Tank Detail

Search Instructions

Search by Site, Owner, or Tank Characteristics

Search by Tank ID

Tank Detail

Site and Owner

Site Info

County & Municipality

Owner

Facility ID: 52223 ALTA STANTON 11 - COLUMBIA

ID: 277438

931 CAPITAL ST WISCONSIN DELLS City of WISCONSIN DELLS ALTA STANTON

Fire Dept ID: 1112 - Kilbourn 931 CAPITAL ST

Landowner Type: Private

Neighbor to east WISCONSIN DELLS WI 53965 0

Underground Storage Tank - ID: 270200, Wang ID: 111200011, In Use

Install Date:

/ 01/01/1966 Capacity in Gallons: 1000

Contents:

√ Fuel Oil
√

Tank Occupancy:

Residential Marketer:

Required -

CAS Number:

Required -

Federally Regulated:

Ν

Spill Protection:

Not Installed **Overfill Protection:**

Not Installed

Corrosion Protect Type:

Date of Lining:

Lining Inspected Date:

Leak Detection:

Cath Test Date:

Cath Expire Date:

Leak Test Meth:

Leak Expire Date:

Leak Test Date:

Construction Material:

Coated Steel

Wall Size:

Single

Underground Piping: Y

Close Order Date:

Close Order By:

Piping - In Use

Flex Connectors:

UST mainfolded:

Related Tank ID:

Type:

Aboveground Piping:

Aboveground Pipe Construction:

Construction Material:

Corrosion Protect Type:

Leak Detection:

Cath Test Date:

Cath Expire Date:

Leak Test Meth:

Leak Test Date:

Leak Expire Date:

Pipe Wall Size:

Catastrophic Leak Detection:

Cat Leak Test Date:

Piping System Type:

Inspections

Click here for login page

Trans ID

Type Status

Date Fiscal Yr

** No inspections for this tank **

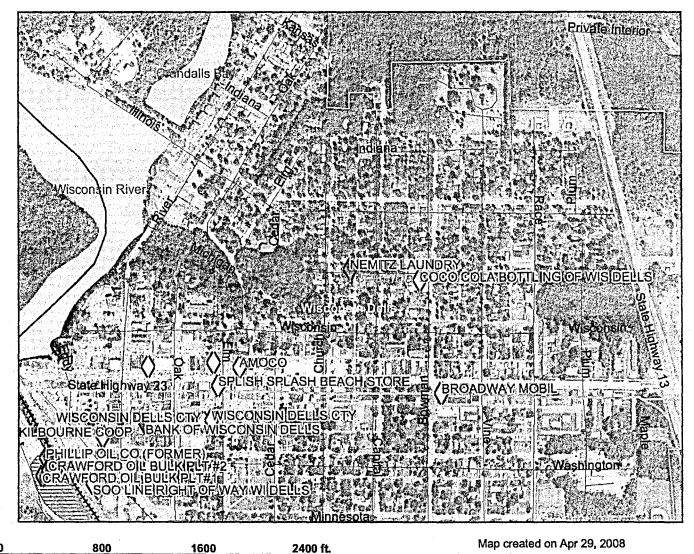
Close this response window

This document was last revised: 10 November 2004

Single

APPENDIX E / WDNR LUST SITE LIST

Map Created on Apr 29, 2008



Legend

Open Sites (ongoing cleanups) Open Sites (ongoing cleanups) - site boundaries shown

Closed Sites (completed cleanups)

Closed Sites (completed cleanups) - site boundaries shown

County Boundary

Railroads المر Major Highways

₩ interstate · US Highway

State Highway

 ✓ Local Roads **Civil Towns**

Civil Town

24K Open Water

24K Rivers and Shorelines Municipalities

Map created on Apr 29, 2008

Note: Not all RR Sites have been geo-located yet.

Scale: 1:8,589

This map is a user generated static output from an Internet mapping site and is for general reference only. Data layers that appear on this map may or may not be accurate, current, or otherwise reliable. THIS MAP IS NOT TO BE USED FOR NAVIGATION.

Home About A-Z Index Contact

WDNR BRRTS on the Web

BOTW Home >> Basic Search >> Search Results

Remediation Activity Search Results

You searched for:

Municipality begins with WISCONSIN DELLS
Columbia County
Activity Type of LUST
17 Activities Found

Sorted by Activity Number

	HELP FEEDBACK DOWN	<u>LOAD</u>			
<u>Status</u>	Activity Number & Name Address Municipality	Type	<u>Juris</u>	County	Region
(CT:O2ED)	03-11-000229 AMOCO BROADWAY & ELM STS WISCONSIN DELLS	LUST	DNR	COLUMBIA	SOUTH CENTRAL
(CILOS ED)	919 BOWMAN RD WISCONSIN DELLS	LUST	DNR	COLUMBIA	SOUTH CENTRAL
CHOSEO	03-11-000352 DICK REITER CHEVY HWY 16 & VINE ST WISCONSIN DELLS	LUST	DNR	COLUMBIA	SOUTH CENTRAL
(CLOSED)	03-11-000354 SOO LINE RIGHT OF WAY WI DELLS MP 195 WISCONSIN DELLS	LUST	DNR	COLUMBIA	SOUTH CENTRAL
CILOS ED)	03-11-000415 WISCONSIN DELLS CTY 713 CEDAR WISCONSIN DELLS	LUST	DNR	COLUMBIA	SOUTH CENTRAL
(CILIOS ED)	03-11-000499 MARVS TOWING STH 16 WISCONSIN DELLS	LUST	DNR	COLUMBIA	SOUTH CENTRAL
CLOSED:	03-11-000621 BIG CHIEF ENTERPRISES CTH A WISCONSIN DELLS	LUST	DNR	COLUMBIA	SOUTH CENTRAL
CUDSED	03-11-002314 WISCONSIN DELLS CTY 712-716 OAK ST ALLEY BEHIND WISCONSIN DELLS	LUST	DNR	COLUMBIA	SOUTH CENTRAL
CTOSED.	03-11-002453 FLYIN LIZZARD & DUNGEON OF HORRORS 325 BROADWAY WISCONSIN DELLS	LUST	DCOM	COLUMBIA	SOUTH CENTRAL
₩OP.EN®	03-11-002707 CRAWFORD OIL BULK PLT#1 FINNEGAN AVE WISCONSIN DELLS	LUST	DNR	COLUMBIA	SOUTH CENTRAL
CLOSED	03-11-127887 BROADWAY MOBIL 802 BROADWAY WISCONSIN DELLS	LUST	DCOM	COLUMBIA	SOUTH CENTRAL
T.LOSED)	03-11-170377 WISCONSIN DELLS HIGH SCHOOL 520 RACE ST WISCONSIN DELLS	LUST	DCOM	COLUMBIA	. SOUTH CENTRAL
CLOSED:	03-11-190159 PARKSIDE RENTALS W14856 HWY 16 WISCONSIN DELLS	LUST	DCOM	COLUMBIA	SOUTH CENTRAL
CLOSED	03-11-217913 H H BENNETT FOUNDATION PROPERTY 215 BROADWAY WISCONSIN DELLS	LUST	DCOM	COLUMBIA	SOUTH CENTRAL
CLOSED	03-11-260568 SPLISH SPLASH BEACH STORE 326 BROADWAY RD WISCONSIN DELLS	LUST	DCOM	COLUMBIA	SOUTH CENTRAL
CLOSED:	03-11-547833 EASTER SEALS CAMP WAWBEEK N9888 HIGHWAY 13 WISCONSIN DELLS	LUST	DCOM	COLUMBIA	SOUTH CENTRAL
₩DPEN	03-11-550204 BANK OF WISCONSIN DELLS 716 SUPERIOR ST WISCONSIN DELLS	LUST	DNR	COLUMBIA	SOUTH CENTRAL

No Yes (N 1/2 Mi) No (2 2mi) No Yes No (N34mi) Yes

BRRTS data comes from various sources, both internal and external to DNR. There may be omissions and errors in the data

WDNR BRRTS on the Web

BOTW Home >> Basic Search >> Search Results >> Activity Details

COCO COLA BOTTLING OF WIS DELLS Remediation Activity Details

	PR	INT HELP	FEEDBACK			
Activity Number and Name			Activity Type		Status	
03-11-000306 COCO COL	03-11-000306 COCO COLA BOTTLING OF WIS DELLS LUST					
Facility ID	Start Date	Location Name	View other ac	tivities at this Loca	ation	
NONE	11/29/1989	COCO COLA	BOTTLING OF	WIDELLS		
Commerce Number	End Date	Address <u>Vie</u>	w on Google Ma	ips TM [Exit DNR]	Municipality	
53965140319 [Exit DNR]	10/09/2002	919 BOWMAN	N RD		WISCONSIN DELLS	
EPA CERCLIS ID	EPA CERCLIS ID Date of Last Action County DNR Region					
NONE	12/31/2002 COLUMBIA SOUTH CNTRL					
Agency Jurisdiction	Agency Jurisdiction Petroleum Risk Other Location Info Ple				Plot Size (Acres)	
DNR-RR	HIGH	NONE			UNKNOWN	
Public Land Survey System I	Description			DNR RR Sites M	lap	
NW 1/4 of the SE 1/4 of Se	ec 03, T13N, R06E			View Activity on	Мар	
Comments				7 - 5		
THERE IS ONE REMEDIATION ACTIVITY AND NO. WASTE ACTIVITIES AT THIS LOCATION. CLICK ON THE LOCATION NAME LINK TO VIEW LOCATION DETAILS AND VIEW OTHER ACTIVITIES AT THIS LOCATION.						
		Character	istics			
EPA NPL Site?	Commerce Tracked?	Eligible for PECFA Funds?	Above Ground Storage Tank?	Drycleaner?	Co-Contamination?	
No	Yes	Yes	No	No	No	

		Actions Place Cursor Over Code to View D	escription
Date	Code	Name	Comment
11/29/1989	1,	Notification	-
12/04/1989	2	RP Letter Sent	-
05/03/1993	43	Status Report Received	QRTLY/MTHLY STATUS RPT
10/29/1993	3	Notice of Noncompliance (NON)	NTC OF NON COMPLIANCE
12/20/1993	43	Status Report Received/2	QRTLY/MTHLY STATUS RPT
02/02/1994	43	Status Report Received/3	QRTLY/MTHLY STATUS RPT
05/04/1994	43	Status Report Received/4	QRTLY/MTHLY STATUS RPT .
06/08/1994	43	Status Report Received/5	QRTLY/MTHLY STATUS RPT
07/11/1994	39	Remedial Action Options Report received (w/out Fee)	RA WORK PLAN RECV'D
08/16/1994	40	Remedial Action Options Report Approved	RA WORK PLAN APPV'D
10/19/1994	43	Status Report Received/6	QRTLY/MTHLY STATUS RPT
03/15/1995	43	Status Report Received/7	QRTLY/MTHLY STATUS RPT
04/19/1995	43	Status Report Received/8	QRTLY/MTHLY STATUS RPT
05/09/1995	43	Status Report Received/9	QRTLY/MTHLY STATUS RPT
07/03/1995	43	Status Report Received/10	QRTLY/MTHLY STATUS RPT
08/25/1995	43	Status Report Received/11	QRTLY/MTHLY STATUS RPT
10/30/1995	43	Status Report Received/12	QRTLY/MTHLY STATUS RPT
12/21/1995	43	Status Report Received/13	-

Continued ->

04/22/1996	43	Status Report Received/14	-
09/18/1996	43	Status Report Received/15	-
03/30/1998	92	O&M Report Received (w/out Fee)	-
05/11/1998	43	Status Report Received/16	-
12/07/1998	92	O&M Report Received (w/out Fee)/2	-
07/29/2002	79	Closure Review Request Received with Fee	-
07/29/2002	700	Date Groundwater Registry Fee Received	-
10/09/2002	11	Activity Closed	-
10/09/2002	50	GIS Registry Site	AUTOPOPULATED ON 27-OCT-04
10/09/2002	236	Groundwater at or above ch. NR 140 enforcement standard	*** AUTO POPULATED AT FINAL CLOSURE DUE TO 700 ACTION ***
12/31/2002	100	GIS Registry QAQC Completed	

Impacts					
Туре	Comment				
Contamination in Fractured Bedrock	1999 Survey of Petroleum Discharge Case Files				
Groundwater Contamination	GROUNDWATER CONTAMINATION				
Soil Contamination	-				

Substances				
Substance	Substance Type	Amount Released		
Gasoline - Unleaded and Leaded	Petroleum			
Gasoline - Unleaded and Leaded	Petroleum			

	Who
Responsible Party:	PERSONALLY IDENTIFIABLE INFORMATION IS IN FILE
Project Manager:	JIM KRALICK ☑ 3911 FISH HATCHERY RD FITCHBURG, WI

BRRTS data comes from various sources, both internal and external to DNR. There may be omissions and errors in the data and delays in updating new information. Please see the <u>BOTW disclaimers page</u> for more information.



The Official Internet site for the Wisconsin Department of Natural Resources

101 S. Webster Street . PO Box 7921 . Madison, Wisconsin 53707-7921 . 608.266.2621

Legal Notices and Disclaimers | Accessibility Notice | PDF Download Information Employment | Feedback | Sitemap

Release 2.6.1 | 11/28/2007

APPENDIX F / WDNR ERP SITE LIST

Home About A-Z Index Contact

WDNR BRRTS on the Web

BOTW Home >> Basic Search >> Search Results

Remediation Activity Search Results

You searched for:
Municipality begins with WISCONSIN DELLS
Columbia County
Activity Type of ERP
5 Activities Found

Sorted by Activity Number

<u>Status</u>	Activity Number & Name Address Municipality	<u>Type</u>	<u>Juris</u>	County	Region
ROHERO SEEDS	02-11-000832 KILBOURNE COOP 130 WASHINGTON AVE WISCONSIN DELLS	ERP	DNR	COLUMBIA	SOUTH CENTRAI
製D P.E.N.情	02-11-101305 CRAWFORD OIL BULK PLT #2 FINNEGAN AVE WISCONSIN DELLS	ERP	DNR	COLUMBIA	SOUTH CENTRAL
#0PÆV	02-11-448879 PHILLIP OIL CO (FORMER) UFINNEGAN AVE WISCONSIN DELLS	ERP	DNR	COLUMBIA	SOUTH CENTRAI
是OPENI®	02-11-537751 NEMITZ LAUNDRY 614 MICHIGAN AVE WISCONSIN DELLS	ERP	DNR	COLUMBIA	SOUTH CENTRAL
C(LOSED)	02-11-547082 MAUSTON FARMERS COOP-WIS DELLS W14211 STATE ROAD 16 E WISCONSIN DELLS	ERP	DATCP	COLUMBIA	SOUTH CENTRAL

Yes(~½mi) Yes(~½mi) Yes(~½mi) (Yes) No

BRRTS data comes from various sources, both internal and external to DNR. There may be omissions and errors in the data and delays in updating new information. Please see the <u>BOTW disclaimers page</u> for more information.



The Official Internet site for the Wisconsin Department of Natural Resources

101 S. Webster Street . PO Box 7921 . Madison, Wisconsin 53707-7921 . 608.266.2621

Legal Notices and Disclaimers | Accessibility Notice | PDF Download Information Employment | Feedback | Sitemap

Release 2.6.1 | 11/28/2007

WDNR BRRTS on the Web

BOTW Home >> Basic Search >> Search Results >> Activity Details

NEMITZ LAUNDRY Remediation Activity Details

		PRINT HEL	P FEEDBACK		
Activity Number and I	Name		Activity Type		Status
02-11-537751 NEM	ITZ LAUNDRY		ERP		MORENE
Facility ID	Start Date	Location Name	View other activi	ties at this Location	n
NONE	12/06/2004	QUICK SERVICE	CE LAUNDRY IN	<u>IC</u>	
Commerce Number	End Date	Address <u>View</u>	on Google Maps	TM [Exit DNR]	Municipality
NONE	00/00/0000	614 MICHIGAN	AVE		WISCONSIN DELLS
EPA CERCLIS ID	Date of Last Action	County		DNR Region	
NONE	06/26/2008	COLUMBIA SOUTH CNTRL			
Agency Jurisdiction	Petroleum Risk	Other Location Info			Plot Size (Acres)
DNR-RR	UNKNOWN	NONE			UNKNOWN
Public Land Survey S	ystem Description			DNR RR Sites M	ap
NW 1/4 of the SE 1/	4 of Sec 03, T13N, R0	06E		View Activity on N	Лар
Comments					
	MEDIATION AND NO W LOCATION DETAIL				K ON THE LOCATION ATION.
		Chara	cteristics		
EPA NPL Site?	Commerce Tracked?	Eligible for PECFA Funds?	Above Ground Storage Tank?	Drycleaner?	Co-Contamination?
No .	No	No	No	Yes	No

	Actions Place Cursor Over Code to View Description					
Date	Code	Name	Comment			
12/06/2004	1	Notification	-			
12/20/2004	2	RP Letter Sent	-			
01/20/2005	43	Status Report Received	-			
06/26/2006	43	Status Report Received/2	• 1.			
08/28/2006	43	Status Report Received/3	-			
03/24/2008	43	Status Report Received/4	-			
05/05/2008	43	Status Report Received/5	-			
06/26/2008	205	Site Investigation Start - State Lead	-			

	Impacts
Туре	Comment
Soil Contamination	-

Substances			
Substance	Substance Type	Amount Released	
Perchloroethylene	Voc		

	Who	
Project Manager:	CONSTANTINE TSORIS 3911 FISH HATCHERY RD FITCHBURG, WI 53711	1

APPENDIX G / WDNR SPILL SITE LIST

Home About A-Z Index Contact

WDNR BRRTS on the Web

BOTW Home >> Basic Search >> Search Results

Remediation Activity Search Results

You searched for:
Municipality begins with WISCONSIN DELLS
Columbia County
Activity Type of SPILL
13 Activities Found

Sorted by Activity Number

<u>Status</u>	Activity Number & Name Address Municipality	Type	<u>Juris</u>	County	Region
HISTORIC	04-11-038690 I94 W BND LN [HISTORIC SPILL] I94 W BND LN WISCONSIN DELLS	SPILL	DNR	COLUMBIA	SOUTH CENTRAL
H3JORIC	04-11-041478 WASHINGTON AVE [HISTORIC SPILL] WASHINGTON AVE WISCONSIN DELLS.	SPILL	DNR	COLUMBIA	SOUTH CENTRAL
HISTORIC	04-11-045388 LACROSSE ST - BEHIND BLDG [HISTORIC] LACROSSE ST WISCONSIN DELLS	SPILL	DNR	COLUMBIA	SOUTH CENTRAL
T STORE	04-11-045442 16 MI FROM DELLS TO PORTAGE ON 190 16 MI FROM DELLS TO PORTAGE ON WISCONSIN DELLS	SPILL	DNR	COLUMBIA	SOUTH CENTRAL
HISTORIC	04-11-050627 HWY 16 FARMERS COOP [HISTORIC SPILL] HWY 16 FARMERS COOP WISCONSIN DELLS	SPILL	DNR	COLUMBIA	SOUTH CENTRAL
CLOSED.	04-11-193470 730 SUPERIOR ST 730 SUPERIOR ST WISCONSIN DELLS	SPILL	DNR.	COLUMBIA	SOUTH CENTRAL
CLOSEO	04-11-225507 OAK & WASHINGTON ST OAK & WASHINGTON ST WISCONSIN DELLS	SPILL	DNR	COLUMBIA	SOUTH CENTRAL
C;L;OS;EO;	04-11-250533 CENEX PUMP 24 1990 HWY 23 WISCONSIN DELLS	SPILL	DNR	COLUMBIA	SOUTH CENTRAL
CLEOSED;	04-11-251600 KILBOURNE STATION SITE HWY 16 WISCONSIN DELLS	SPILL	DNR	COLUMBIA	SOUTH CENTRAL
CL(08/ED)	04-11-391037 FISHERMANS LUCK RESORT W14503 FISH DR WISCONSIN DELLS	SPILL	DNR	COLUMBIA	SOUTH CENTRAL
CLIDSED)	04-11-544340 WISCONSIN RIVER WISCONSIN RIVER WISCONSIN DELLS	SPILL	DNR	COLUMBIA	SOUTH CENTRAL
CILIOS ED	04-11-546294 ELLIOTT FARMS INC 603 FREEDOM LN WISCONSIN DELLS	SPILL	DATCP	COLUMBIA	SOUTH CENTRAL
P(\$10883D)	04-11-546298 MAUSTON FARMERS COOP @WIS DELLS W14211 STATE ROAD 16 E WISCONSIN DELLS	SPILL	DATCP	COLUMBIA	SOUTH CENTRAL

No
Yes
Yes
No
Likely No
No
Not Likely
No
No

BRRTS data comes from various sources, both internal and external to DNR. There may be omissions and errors in the data and delays in updating new information. Please see the <u>BOTW disclaimers page</u> for more information.

APPENDIX H / WDNR REGISTRY OF WASTE DISPOSAL SITES

Fac. Name: ADAMS CNTY LF & RECYCLING CENTER	License Number: 3150 Expiration Date: 09/30/2008
Loc. Addr.: 1420 STH 21	Activity Description: Landfill > 500,000 Cu Yd
STRONGS PRAIRIE TN, WI 53934	Contact: MYRNA DIEMERT, SW DIRECTOR (608) 339-9178
DNR Region: West Central Region County: Adams	1420 HWY 21 FRIENDSHIP, WI 53934
DNR Fac. ID: 701040560 EPA ID:	E-mail: diemertm@maqs.net
Fac. Name: ALLIANT ENERGY - COLUMBIA ENERGY CTR	License Number: 2325 Expiration Date: 09/30/2008
Loc. Addr.: W8375 MURRAY RD	Activity Description: Landfill > 500,000 Cu Yd - Monofill
PARDEEVILLE, WI 53954	Contact: CHRISTOPHER HELSER, LF MGR (608) 742-0761
DNR Region: South Central Region (County: Columbia)	W8375 MURRAY RD PARDEEVILLE, WI 53954-8731
DNR Fac. ID: 111042140 EPA ID:	E-mail: christopherhelser@alliantenergy.com
Fac. Name: ALLIANT ENERGY - COLUMBIA ENERGY CTR	License Number: 3025 Expiration Date: 09/30/2008
Loc. Addr.: W8375 MURRAY RD	Activity Description: Landfill > 500,000 Cu Yd - Monofill
PARDEEVILLE, WI 53954	Contact: CHRIS HELSER, E & S COORD (608) 742-0761
DNR Region: South Central Region DNR Fac. ID: 111049180 EPA ID:	W8375 MURRAY RD PARDEEVILLE, WI 53954-8731
DNR Fac. ID: 111049180 ÈPA ID:	E-mail: christopherhelser@alliantenergy.com
Fac. Name: APPLETON COATED LLC	License Number: 3458 Expiration Date: 09/30/2008
Loc. Addr.: W4385 HWY 10	Activity Description: Landfill > 500,000 Cu Yd - Monofill
HARRISON TN, WI 54952	Contact: SCOTT HEINRITZ, ENV ENGR (920) 687-3266
DNR Region: Northeast Region County: Calumet	540 PROSPECT ST COMBINED LOCKS, WI 54113
DNR Fac. ID: 408046650 EPA ID:	E-mail: sheinritz@appletoncoated.com
Fac. Name: APPLETON COATED LLC - LOCKS MILL	License Number: 3036 Expiration Date: 09/30/2008
Loc. Addr.:	Activity Description: Landfill 50,000-500,000 Cu Yd
COMBINED LOCKS, WI 54113	Contact: SCOTT HEINRITZ, STAFF ENV ENGR (920) 687-3266
DNR Region: Northeast Region County: Outagamie	540 PROSPECT ST COMBINED LOCKS, WI 54113
DNR Fac. ID: 445024580 EPA ID:	E-mail: sheinritz@appletoncoated.com
Fac. Name: BFI WASTE SYSTEMS OF NORTH AMERICA INC	License Number: 3474 Expiration Date: 09/30/2008
Loc. Addr.: W5987 CTH D	License Number: 3474 Expiration Date: 09/30/2008 Activity Description: Landfill > 500,000 Cu Yd
Loc. Addr.: W5987 CTH D SARONA TN, WI 54870	License Number: 3474 Expiration Date: 09/30/2008 Activity Description: Landfill > 500,000 Cu Yd Contact: JASON A ERAQUAM, FACILITY MGR (715) 469-3356
Loc. Addr.: W5987 CTH D SARONA TN, WI 54870 DNR Region: Northern Region County: Washburn	License Number: 3474 Expiration Date: 09/30/2008 Activity Description: Landfill > 500,000 Cu Yd Contact: JASON A ERAQUAM, FACILITY MGR (715) 469-3356 W5987 CTH D SARONA, WI 54870
Loc. Addr.: W5987 CTH D SARONA TN, WI 54870	License Number: 3474 Expiration Date: 09/30/2008 Activity Description: Landfill > 500,000 Cu Yd Contact: JASON A ERAQUAM, FACILITY MGR (715) 469-3356
Loc. Addr.: W5987 CTH D SARONA TN, WI 54870 DNR Region: Northern Region County: Washburn	License Number: 3474 Expiration Date: 09/30/2008 Activity Description: Landfill > 500,000 Cu Yd Contact: JASON A ERAQUAM, FACILITY MGR (715) 469-3356 W5987 CTH D SARONA, WI 54870
Loc. Addr.: W5987 CTH D SARONA TN, WI 54870 DNR Region: Northern Region County: Washburn DNR Fac. ID: 866065310 EPA ID:	License Number: 3474 Expiration Date: 09/30/2008 Activity Description: Landfill > 500,000 Cu Yd Contact: JASON A ERAQUAM, FACILITY MGR (715) 469-3356 W5987 CTH D SARONA, WI 54870 E-mail: jeraquam@awin.com
Loc. Addr.: W5987 CTH D SARONA TN, WI 54870 DNR Region: Northern Region County: Washburn DNR Fac. ID: 866065310 EPA ID: Fac. Name: DAIRYLAND POWER COOP	License Number: 3474 Expiration Date: 09/30/2008 Activity Description: Landfill > 500,000 Cu Yd Contact: JASON A ERAQUAM, FACILITY MGR (715) 469-3356 W5987 CTH D SARONA, WI 54870 E-mail: jeraquam@awin.com License Number: 3122 Expiration Date: 09/30/2008
Loc. Addr.: W5987 CTH D SARONA TN, WI 54870 DNR Region: Northern Region County: Washburn DNR Fac. ID: 866065310 EPA ID: Fac. Name: DAIRYLAND POWER COOP Loc. Addr.: STH 133 CASSVILLE TN, WI DNR Region: South Central Region County: Grant	License Number: 3474 Expiration Date: 09/30/2008 Activity Description: Landfill > 500,000 Cu Yd Contact: JASON A ERAQUAM, FACILITY MGR (715) 469-3356 W5987 CTH D SARONA, WI 54870 E-mail: jeraquam@awin.com License Number: 3122 Expiration Date: 09/30/2008 Activity Description: Landfill 50,000-500,000 Cu Yd
Loc. Addr.: W5987 CTH D SARONA TN, WI 54870 DNR Region: Northern Region County: Washburn DNR Fac. ID: 866065310 EPA ID: Fac. Name: DAIRYLAND POWER COOP Loc. Addr.: STH 133 CASSVILLE TN, WI	License Number: 3474 Expiration Date: 09/30/2008 Activity Description: Landfill > 500,000 Cu Yd Contact: JASON A ERAQUAM, FACILITY MGR (715) 469-3356 W5987 CTH D SARONA, WI 54870 E-mail: jeraquam@awin.com License Number: 3122 Expiration Date: 09/30/2008 Activity Description: Landfill 50,000-500,000 Cu Yd Contact: DAVID LESKY, LEAD CHEMIST (608) 787-1492
Loc. Addr.: W5987 CTH D SARONA TN, WI 54870 DNR Region: Northern Region County: Washburn DNR Fac. ID: 866065310 EPA ID: Fac. Name: DAIRYLAND POWER COOP Loc. Addr.: STH 133 CASSVILLE TN, WI DNR Region: South Central Region County: Grant	License Number: 3474 Expiration Date: 09/30/2008 Activity Description: Landfill > 500,000 Cu Yd Contact: JASON A ERAQUAM, FACILITY MGR (715) 469-3356 W5987 CTH D SARONA, WI 54870 E-mail: jeraquam@awin.com License Number: 3122 Expiration Date: 09/30/2008 Activity Description: Landfill 50,000-500,000 Cu Yd Contact: DAVID LESKY, LEAD CHEMIST (608) 787-1492 PO BOX 817 3200 EAST AVE S LA CROSSE, WI 54602 E-mail:
Loc. Addr.: W5987 CTH D SARONA TN, WI 54870 DNR Region: Northern Region County: Washburn DNR Fac. ID: 866065310 EPA ID: Fac. Name: DAIRYLAND POWER COOP Loc. Addr.: STH 133 CASSVILLE TN, WI DNR Region: South Central Region County: Grant DNR Fac. ID: 122035980 EPA ID:	License Number: 3474 Expiration Date: 09/30/2008 Activity Description: Landfill > 500,000 Cu Yd Contact: JASON A ERAQUAM, FACILITY MGR (715) 469-3356 W5987 CTH D SARONA, WI 54870 E-mail: jeraquam@awin.com License Number: 3122 Expiration Date: 09/30/2008 Activity Description: Landfill 50,000-500,000 Cu Yd Contact: DAVID LESKY, LEAD CHEMIST (608) 787-1492 PO BOX 817 3200 EAST AVE S LA CROSSE, WI 54602 E-mail: License Number: 2927 Expiration Date: 09/30/2008
Loc. Addr.: W5987 CTH D SARONA TN, WI 54870 DNR Region: Northern Region County: Washburn DNR Fac. ID: 866065310 EPA ID: Fac. Name: DAIRYLAND POWER COOP Loc. Addr.: STH 133 CASSVILLE TN, WI DNR Region: South Central Region County: Grant DNR Fac. ID: 122035980 EPA ID: Fac. Name: DAIRYLAND POWER COOP OFF-SITE ASH DISPOSAL	License Number: 3474 Expiration Date: 09/30/2008 Activity Description: Landfill > 500,000 Cu Yd Contact: JASON A ERAQUAM, FACILITY MGR (715) 469-3356 W5987 CTH D SARONA, WI 54870 E-mail: jeraquam@awin.com License Number: 3122 Expiration Date: 09/30/2008 Activity Description: Landfill 50,000-500,000 Cu Yd Contact: DAVID LESKY, LEAD CHEMIST (608) 787-1492 PO BOX 817 3200 EAST AVE S LA CROSSE, WI 54602 E-mail:
Loc. Addr.: W5987 CTH D SARONA TN, WI 54870 DNR Region: Northern Region County: Washburn DNR Fac. ID: 866065310 EPA ID: Fac. Name: DAIRYLAND POWER COOP Loc. Addr.: STH 133 CASSVILLE TN, WI DNR Region: South Central Region County: Grant DNR Fac. ID: 122035980 EPA ID: Fac. Name: DAIRYLAND POWER COOP OFF-SITE ASH DISPOSAL Loc. Addr.: STH 35	License Number: 3474 Expiration Date: 09/30/2008 Activity Description: Landfill > 500,000 Cu Yd Contact: JASON A ERAQUAM, FACILITY MGR (715) 469-3356 W5987 CTH D SARONA, WI 54870 E-mail: jeraquam@awin.com License Number: 3122 Expiration Date: 09/30/2008 Activity Description: Landfill 50,000-500,000 Cu Yd Contact: DAVID LESKY, LEAD CHEMIST (608) 787-1492 PO BOX 817 3200 EAST AVE S LA CROSSE, WI 54602 E-mail: License Number: 2927 Expiration Date: 09/30/2008 Activity Description: Landfill > 500,000 Cu Yd - Monofill Contact: DAVID E LESKY, LEAD CHEM (608) 787-1371
Loc. Addr.: W5987 CTH D SARONA TN, WI 54870 DNR Region: Northern Region County: Washburn DNR Fac. ID: 866065310 EPA ID: Fac. Name: DAIRYLAND POWER COOP Loc. Addr.: STH 133 CASSVILLE TN, WI DNR Region: South Central Region County: Grant DNR Fac. ID: 122035980 EPA ID: Fac. Name: DAIRYLAND POWER COOP OFF-SITE ASH DISPOSAL Loc. Addr.: STH 35 ALMA, WI	License Number: 3474 Expiration Date: 09/30/2008 Activity Description: Landfill > 500,000 Cu Yd Contact: JASON A ERAQUAM, FACILITY MGR (715) 469-3356 W5987 CTH D SARONA, WI 54870 E-mail: jeraquam@awin.com License Number: 3122 Expiration Date: 09/30/2008 Activity Description: Landfill 50,000-500,000 Cu Yd Contact: DAVID LESKY, LEAD CHEMIST (608) 787-1492 PO BOX 817 3200 EAST AVE S LA CROSSE, WI 54602 E-mail: License Number: 2927 Expiration Date: 09/30/2008 Activity Description: Landfill > 500,000 Cu Yd - Monofill Contact: DAVID E LESKY, LEAD CHEM (608) 787-1371 PO BOX 817 LA CROSSE, WI 54602-0817
Loc. Addr.: W5987 CTH D SARONA TN, WI 54870 DNR Region: Northern Region County: Washburn DNR Fac. ID: 866065310 EPA ID: Fac. Name: DAIRYLAND POWER COOP Loc. Addr.: STH 133 CASSVILLE TN, WI DNR Region: South Central Region County: Grant DNR Fac. ID: 122035980 EPA ID: Fac. Name: DAIRYLAND POWER COOP OFF-SITE ASH DISPOSAL Loc. Addr.: STH 35 ALMA, WI DNR Region: West Central Region County: Buffalo DNR Fac. ID: 606009360 EPA ID: WID982420036	License Number: 3474 Expiration Date: 09/30/2008 Activity Description: Landfill > 500,000 Cu Yd Contact: JASON A ERAQUAM, FACILITY MGR (715) 469-3356 W5987 CTH D SARONA, WI 54870 E-mail: jeraquam@awin.com License Number: 3122 Expiration Date: 09/30/2008 Activity Description: Landfill 50,000-500,000 Cu Yd Contact: DAVID LESKY, LEAD CHEMIST (608) 787-1492 PO BOX 817 3200 EAST AVE S LA CROSSE, WI 54602 E-mail: License Number: 2927 Expiration Date: 09/30/2008 Activity Description: Landfill > 500,000 Cu Yd - Monofill Contact: DAVID E LESKY, LEAD CHEM (608) 787-1371 PO BOX 817 LA CROSSE, WI 54602-0817 E-mail: dle@dairynet.com
Loc. Addr.: W5987 CTH D SARONA TN, WI 54870 DNR Region: Northern Region County: Washburn DNR Fac. ID: 866065310 EPA ID: Fac. Name: DAIRYLAND POWER COOP Loc. Addr.: STH 133 CASSVILLE TN, WI DNR Region: South Central Region County: Grant DNR Fac. ID: 122035980 EPA ID: Fac. Name: DAIRYLAND POWER COOP OFF-SITE ASH DISPOSAL Loc. Addr.: STH 35 ALMA, WI DNR Region: West Central Region County: Buffalo DNR Fac. ID: 606009360 EPA ID: WID982420036 Fac. Name: DAIRYLAND POWER COOP PHASE IV - BELVIDERE	License Number: 3474 Expiration Date: 09/30/2008 Activity Description: Landfill > 500,000 Cu Yd Contact: JASON A ERAQUAM, FACILITY MGR (715) 469-3356 W5987 CTH D SARONA, WI 54870 E-mail: jeraquam@awin.com License Number: 3122 Expiration Date: 09/30/2008 Activity Description: Landfill 50,000-500,000 Cu Yd Contact: DAVID LESKY, LEAD CHEMIST (608) 787-1492 PO BOX 817 3200 EAST AVE S LA CROSSE, WI 54602 E-mail: License Number: 2927 Expiration Date: 09/30/2008 Activity Description: Landfill > 500,000 Cu Yd - Monofill Contact: DAVID E LESKY, LEAD CHEM (608) 787-1371 PO BOX 817 LA CROSSE, WI 54602-0817 E-mail: dle@dairynet.com License Number: 4126 Expiration Date: 09/30/2008
Loc. Addr.: W5987 CTH D SARONA TN, WI 54870 DNR Region: Northern Region County: Washburn DNR Fac. ID: 866065310 EPA ID: Fac. Name: DAIRYLAND POWER COOP Loc. Addr.: STH 133 CASSVILLE TN, WI DNR Region: South Central Region County: Grant DNR Fac. ID: 122035980 EPA ID: Fac. Name: DAIRYLAND POWER COOP OFF-SITE ASH DISPOSAL Loc. Addr.: STH 35 ALMA, WI DNR Region: West Central Region County: Buffalo DNR Fac. ID: 606009360 EPA ID: WID982420036 Fac. Name: DAIRYLAND POWER COOP PHASE IV - BELVIDERE Loc. Addr.: STH 35	License Number: 3474 Expiration Date: 09/30/2008 Activity Description: Landfill > 500,000 Cu Yd Contact: JASON A ERAQUAM, FACILITY MGR (715) 469-3356 W5987 CTH D SARONA, WI 54870 E-mail: jeraquam@awin.com License Number: 3122 Expiration Date: 09/30/2008 Activity Description: Landfill 50,000-500,000 Cu Yd Contact: DAVID LESKY, LEAD CHEMIST (608) 787-1492 PO BOX 817 3200 EAST AVE S LA CROSSE, WI 54602 E-mail: License Number: 2927 Expiration Date: 09/30/2008 Activity Description: Landfill > 500,000 Cu Yd - Monofill Contact: DAVID E LESKY, LEAD CHEM (608) 787-1371 PO BOX 817 LA CROSSE, WI 54602-0817 E-mail: dle@dairynet.com License Number: 4126 Expiration Date: 09/30/2008 Activity Description: Landfill > 500,000 Cu Yd - Monofill
Loc. Addr.: W5987 CTH D SARONA TN, WI 54870 DNR Region: Northern Region County: Washburn DNR Fac. ID: 866065310 EPA ID: Fac. Name: DAIRYLAND POWER COOP Loc. Addr.: STH 133 CASSVILLE TN, WI DNR Region: South Central Region County: Grant DNR Fac. ID: 122035980 EPA ID: Fac. Name: DAIRYLAND POWER COOP OFF-SITE ASH DISPOSAL Loc. Addr.: STH 35 ALMA, WI DNR Region: West Central Region County: Buffalo DNR Fac. ID: 606009360 EPA ID: WID982420036 Fac. Name: DAIRYLAND POWER COOP PHASE IV - BELVIDERE Loc. Addr.: STH 35 ALMA, WI 54610	License Number: 3474 Expiration Date: 09/30/2008 Activity Description: Landfill > 500,000 Cu Yd Contact: JASON A ERAQUAM, FACILITY MGR (715) 469-3356 W5987 CTH D SARONA, WI 54870 E-mail: jeraquam@awin.com License Number: 3122 Expiration Date: 09/30/2008 Activity Description: Landfill 50,000-500,000 Cu Yd Contact: DAVID LESKY, LEAD CHEMIST (608) 787-1492 PO BOX 817 3200 EAST AVE S LA CROSSE, WI 54602 E-mail: License Number: 2927 Expiration Date: 09/30/2008 Activity Description: Landfill > 500,000 Cu Yd - Monofill Contact: DAVID E LESKY, LEAD CHEM (608) 787-1371 PO BOX 817 LA CROSSE, WI 54602-0817 E-mail: dle@dairynet.com License Number: 4126 Expiration Date: 09/30/2008 Activity Description: Landfill > 500,000 Cu Yd - Monofill Contact: DAVID E LESKY, LEAD CHEM (608) 787-1371
Loc. Addr.: W5987 CTH D SARONA TN, WI 54870 DNR Region: Northern Region County: Washburn DNR Fac. ID: 866065310 EPA ID: Fac. Name: DAIRYLAND POWER COOP Loc. Addr.: STH 133 CASSVILLE TN, WI DNR Region: South Central Region County: Grant DNR Fac. ID: 122035980 EPA ID: Fac. Name: DAIRYLAND POWER COOP OFF-SITE ASH DISPOSAL Loc. Addr.: STH 35 ALMA, WI DNR Region: West Central Region County: Buffalo DNR Fac. ID: 606009360 EPA ID: WID982420036 Fac. Name: DAIRYLAND POWER COOP PHASE IV - BELVIDERE Loc. Addr.: STH 35 ALMA, WI 54610 DNR Region: West Central Region County: Buffalo	License Number: 3474 Expiration Date: 09/30/2008 Activity Description: Landfill > 500,000 Cu Yd Contact: JASON A ERAQUAM, FACILITY MGR (715) 469-3356 W5987 CTH D SARONA, WI 54870 E-mail: jeraquam@awin.com License Number: 3122 Expiration Date: 09/30/2008 Activity Description: Landfill 50,000-500,000 Cu Yd Contact: DAVID LESKY, LEAD CHEMIST (608) 787-1492 PO BOX 817 3200 EAST AVE S LA CROSSE, WI 54602 E-mail: License Number: 2927 Expiration Date: 09/30/2008 Activity Description: Landfill > 500,000 Cu Yd - Monofill Contact: DAVID E LESKY, LEAD CHEM (608) 787-1371 PO BOX 817 LA CROSSE, WI 54602-0817 E-mail: dle@dairynet.com License Number: 4126 Expiration Date: 09/30/2008 Activity Description: Landfill > 500,000 Cu Yd - Monofill Contact: DAVID E LESKY, LEAD CHEM (608) 787-1371 PO BOX 817 LA CROSSE, WI 54602-0817
Loc. Addr.: W5987 CTH D SARONA TN, WI 54870 DNR Region: Northern Region County: Washburn DNR Fac. ID: 866065310 EPA ID: Fac. Name: DAIRYLAND POWER COOP Loc. Addr.: STH 133 CASSVILLE TN, WI DNR Region: South Central Region County: Grant DNR Fac. ID: 122035980 EPA ID: Fac. Name: DAIRYLAND POWER COOP OFF-SITE ASH DISPOSAL Loc. Addr.: STH 35 ALMA, WI DNR Region: West Central Region County: Buffalo DNR Fac. ID: 606009360 EPA ID: WID982420036 Fac. Name: DAIRYLAND POWER COOP PHASE IV - BELVIDERE Loc. Addr.: STH 35 ALMA, WI 54610	License Number: 3474 Expiration Date: 09/30/2008 Activity Description: Landfill > 500,000 Cu Yd Contact: JASON A ERAQUAM, FACILITY MGR (715) 469-3356 W5987 CTH D SARONA, WI 54870 E-mail: jeraquam@awin.com License Number: 3122 Expiration Date: 09/30/2008 Activity Description: Landfill 50,000-500,000 Cu Yd Contact: DAVID LESKY, LEAD CHEMIST (608) 787-1492 PO BOX 817 3200 EAST AVE S LA CROSSE, WI 54602 E-mail: License Number: 2927 Expiration Date: 09/30/2008 Activity Description: Landfill > 500,000 Cu Yd - Monofill Contact: DAVID E LESKY, LEAD CHEM (608) 787-1371 PO BOX 817 LA CROSSE, WI 54602-0817 E-mail: dle@dairynet.com License Number: 4126 Expiration Date: 09/30/2008 Activity Description: Landfill > 500,000 Cu Yd - Monofill Contact: DAVID E LESKY, LEAD CHEM (608) 787-1371
Loc. Addr.: W5987 CTH D SARONA TN, WI 54870 DNR Region: Northern Region County: Washburn DNR Fac. ID: 866065310 EPA ID: Fac. Name: DAIRYLAND POWER COOP Loc. Addr.: STH 133 CASSVILLE TN, WI DNR Region: South Central Region County: Grant DNR Fac. ID: 122035980 EPA ID: Fac. Name: DAIRYLAND POWER COOP OFF-SITE ASH DISPOSAL Loc. Addr.: STH 35 ALMA, WI DNR Region: West Central Region County: Buffalo DNR Fac. ID: 606009360 EPA ID: WID982420036 Fac. Name: DAIRYLAND POWER COOP PHASE IV - BELVIDERE Loc. Addr.: STH 35 ALMA, WI 54610 DNR Region: West Central Region County: Buffalo EPA ID: BELVIDERE Loc. Addr.: STH 35 ALMA, WI 54610 DNR Region: West Central Region County: Buffalo EPA ID: Fac. Name: DANE CNTY LF #2 RODEFELD	License Number: 3474 Expiration Date: 09/30/2008 Activity Description: Landfill > 500,000 Cu Yd Contact: JASON A ERAQUAM, FACILITY MGR (715) 469-3356 W5987 CTH D SARONA, WI 54870 E-mail: jeraquam@awin.com License Number: 3122 Expiration Date: 09/30/2008 Activity Description: Landfill 50,000-500,000 Cu Yd Contact: DAVID LESKY, LEAD CHEMIST (608) 787-1492 PO BOX 817 3200 EAST AVE S LA CROSSE, WI 54602 E-mail: License Number: 2927 Expiration Date: 09/30/2008 Activity Description: Landfill > 500,000 Cu Yd - Monofill Contact: DAVID E LESKY, LEAD CHEM (608) 787-1371 PO BOX 817 LA CROSSE, WI 54602-0817 E-mail: dle@dairynet.com License Number: 4126 Expiration Date: 09/30/2008 Activity Description: Landfill > 500,000 Cu Yd - Monofill Contact: DAVID E LESKY, LEAD CHEM (608) 787-1371 PO BOX 817 LA CROSSE, WI 54602-0817 E-mail: dle@dairynet.com License Number: 3018 Expiration Date: 09/30/2008
Loc. Addr.: W5987 CTH D SARONA TN, WI 54870 DNR Region: Northern Region County: Washburn DNR Fac. ID: 866065310 EPA ID: Fac. Name: DAIRYLAND POWER COOP Loc. Addr.: STH 133 CASSVILLE TN, WI DNR Region: South Central Region County: Grant DNR Fac. ID: 122035980 EPA ID: Fac. Name: DAIRYLAND POWER COOP OFF-SITE ASH DISPOSAL Loc. Addr.: STH 35 ALMA, WI DNR Region: West Central Region County: Buffalo DNR Fac. ID: 606009360 EPA ID: WID982420036 Fac. Name: DAIRYLAND POWER COOP PHASE IV - BELVIDERE Loc. Addr.: STH 35 ALMA, WI 54610 DNR Region: West Central Region County: Buffalo DNR Fac. ID: 606043900 EPA ID: Fac. Name: DANE CNTY LF #2 RODEFELD Loc. Addr.: 7102 USH 12 & 18	License Number: 3474 Expiration Date: 09/30/2008 Activity Description: Landfill > 500,000 Cu Yd Contact: JASON A ERAQUAM, FACILITY MGR (715) 469-3356 W5987 CTH D SARONA, WI 54870 E-mail: jeraquam@awin.com License Number: 3122 Expiration Date: 09/30/2008 Activity Description: Landfill 50,000-500,000 Cu Yd Contact: DAVID LESKY, LEAD CHEMIST (608) 787-1492 PO BOX 817 3200 EAST AVE S LA CROSSE, WI 54602 E-mail: License Number: 2927 Expiration Date: 09/30/2008 Activity Description: Landfill > 500,000 Cu Yd - Monofill Contact: DAVID E LESKY, LEAD CHEM (608) 787-1371 PO BOX 817 LA CROSSE, WI 54602-0817 E-mail: dle@dairynet.com License Number: 4126 Expiration Date: 09/30/2008 Activity Description: Landfill > 500,000 Cu Yd - Monofill Contact: DAVID E LESKY, LEAD CHEM (608) 787-1371 PO BOX 817 LA CROSSE, WI 54602-0817 E-mail: dle@dairynet.com
Loc. Addr.: W5987 CTH D SARONA TN, WI 54870 DNR Region: Northern Region County: Washburn DNR Fac. ID: 866065310 EPA ID: Fac. Name: DAIRYLAND POWER COOP Loc. Addr.: STH 133 CASSVILLE TN, WI DNR Region: South Central Region County: Grant DNR Fac. ID: 122035980 EPA ID: Fac. Name: DAIRYLAND POWER COOP OFF-SITE ASH DISPOSAL Loc. Addr.: STH 35 ALMA, WI DNR Region: West Central Region County: Buffalo DNR Fac. ID: 606009360 EPA ID: WID982420036 Fac. Name: DAIRYLAND POWER COOP PHASE IV - BELVIDERE Loc. Addr.: STH 35 ALMA, WI 54610 DNR Region: West Central Region County: Buffalo DNR Fac. ID: 606043900 EPA ID: Fac. Name: DANE CNTY LF #2 RODEFELD Loc. Addr.: 7102 USH 12 & 18 MADISON, WI 53718	License Number: 3474 Expiration Date: 09/30/2008 Activity Description: Landfill > 500,000 Cu Yd Contact: JASON A ERAQUAM, FACILITY MGR (715) 469-3356 W5987 CTH D SARONA, WI 54870 E-mail: jeraquam@awin.com License Number: 3122 Expiration Date: 09/30/2008 Activity Description: Landfill 50,000-500,000 Cu Yd Contact: DAVID LESKY, LEAD CHEMIST (608) 787-1492 PO BOX 817 3200 EAST AVE S LA CROSSE, WI 54602 E-mail: License Number: 2927 Expiration Date: 09/30/2008 Activity Description: Landfill > 500,000 Cu Yd - Monofill Contact: DAVID E LESKY, LEAD CHEM (608) 787-1371 PO BOX 817 LA CROSSE, WI 54602-0817 E-mail: dle@dairynet.com License Number: 4126 Expiration Date: 09/30/2008 Activity Description: Landfill > 500,000 Cu Yd - Monofill Contact: DAVID E LESKY, LEAD CHEM (608) 787-1371 PO BOX 817 LA CROSSE, WI 54602-0817 E-mail: dle@dairynet.com License Number: 3018 Expiration Date: 09/30/2008 Activity Description: Landfill > 500,000 Cu Yd Contact: MICHAEL DIMAGGIO, SW MGR (608) 266-4990
Loc. Addr.: W5987 CTH D SARONA TN, WI 54870 DNR Region: Northern Region County: Washburn DNR Fac. ID: 866065310 EPA ID: Fac. Name: DAIRYLAND POWER COOP Loc. Addr.: STH 133 CASSVILLE TN, WI DNR Region: South Central Region County: Grant DNR Fac. ID: 122035980 EPA ID: Fac. Name: DAIRYLAND POWER COOP OFF-SITE ASH DISPOSAL Loc. Addr.: STH 35 ALMA, WI DNR Region: West Central Region County: Buffalo DNR Fac. ID: 606009360 EPA ID: WID982420036 Fac. Name: DAIRYLAND POWER COOP PHASE IV - BELVIDERE Loc. Addr.: STH 35 ALMA, WI 54610 DNR Region: West Central Region County: Buffalo DNR Fac. ID: 606043900 EPA ID: Fac. Name: DANE CNTY LF #2 RODEFELD Loc. Addr.: 7102 USH 12 & 18	License Number: 3474 Expiration Date: 09/30/2008 Activity Description: Landfill > 500,000 Cu Yd Contact: JASON A ERAQUAM, FACILITY MGR (715) 469-3356 W5987 CTH D SARONA, WI 54870 E-mail: jeraquam@awin.com License Number: 3122 Expiration Date: 09/30/2008 Activity Description: Landfill 50,000-500,000 Cu Yd Contact: DAVID LESKY, LEAD CHEMIST (608) 787-1492 PO BOX 817 3200 EAST AVE S LA CROSSE, WI 54602 E-mail: License Number: 2927 Expiration Date: 09/30/2008 Activity Description: Landfill > 500,000 Cu Yd - Monofill Contact: DAVID E LESKY, LEAD CHEM (608) 787-1371 PO BOX 817 LA CROSSE, WI 54602-0817 E-mail: dle@dairynet.com License Number: 4126 Expiration Date: 09/30/2008 Activity Description: Landfill > 500,000 Cu Yd - Monofill Contact: DAVID E LESKY, LEAD CHEM (608) 787-1371 PO BOX 817 LA CROSSE, WI 54602-0817 E-mail: dle@dairynet.com License Number: 3018 Expiration Date: 09/30/2008 Activity Description: Landfill > 500,000 Cu Yd Activity Description: Landfill > 500,000 Cu Yd

Fac. Name: DOMTAR AW CORP ASH BARK SITE License Number: 1365 Expiration Date: 09/30/2008 Loc. Addr.: PARTS GOVT LOTS 4 & 5 Activity Description: Landfill > 500,000 Cu Yd - Monofill NEKOOSA, WI Contact: SUSAN MOLINAROLO, MGR ENV & TECH (715) 887-5523 DNR Region: West Central Region County: Wood 100 WISCONSIN RIVER DR PORT EDWARDS, WI 54469 DNR Fac. ID: 772046770 EPA ID: E-mail: License Number: 2613 Fac. Name: DOMTAR AW CORP WASTEWATER TREATMENT LF Expiration Date: 09/30/2008 Loc. Addr.: PARTS GOVT LOTS 4, 5, 8 & 9 Activity Description: Landfill > 500,000 Cu Yd - Monofill **SARATOGA TN, WI 54469** Contact: SUSAN MOLINAROLO, MGR-ENV & TECH (715) 887-5523 **DNR Region: West Central Region** County: Wood 100 WISCONSIN RIVER DRIVE PORT EDWARDS, WI 54469 DNR Fac. ID: 772046550 EPA ID: E-mail: Fac. Name: FALK LANDFILL License Number: 1882 Expiration Date: 09/30/2008 Loc. Addr.: 13TH AVE N OF RAWSON AVE Activity Description: Landfill > 500,000 Cu Yd - Monofill **SOUTH MILWAUKEE, WI 53172** Contact: DONALD PAULUS, ENV ENGR (414) 937-4372 DNR Region: Southeast Region County: Milwaukee PO BOX 492 MILWAUKEE, WI 53201 DNR Fac. ID: 241514790 EPA ID: E-mail: dpaulus@falkcorp.com Fac. Name: GENERAL CHEMICAL CORP ALUM LF License Number: 1907 Expiration Date: 09/30/2008 Loc. Addr.: Activity Description: Landfill 50,000-500,000 Cu Yd **NEENAH TN, WI 54956** Contact: LARRY KNUTH, PLANT SUPERVISOR (618) 274-4363 DNR Region: Northeast Region County: Winnebago P.O. BOX 229 MENASHA, WI 54952 DNR Fac. ID: 471015270 EPA ID: E-mail: Fac. Name: GEORGIA PACIFIC CONSUMER PROD LP GB NORTHLA License Number: 2893 Expiration Date: 09/30/2008 Loc. Addr.: Activity Description: Landfill > 500,000 Cu Yd - Monofill **GREEN BAY, WI 54305** Contact: RICHARD F JONES, LANDFILL MGR (920) 438-2190 DNR Region: Northeast Region County: Brown PO BOX 19130 GREEN BAY, WI 54307-9130 DNR Fac. ID: 405017250 EPA ID: E-mail: richard.jones@gapac.com Fac. Name: GEORGIA-PACIFIC CONSUMER PROD LP GB WEST LF License Number: 2332 Expiration Date: 09/30/2008 Loc. Addr.: SEC 6 - T23N - R20E Activity Description: Landfill > 500,000 Cu Yd - Monofill **GREEN BAY, WI 54300** Contact: RICHARD F JONES, LANDFILL MGR (920) 438-2190 DNR Region: Northeast Region County: Brown PO BOX 19130 GREEN BAY, WI 54307-9130 DNR Fac. ID: 405016150 EPA ID: E-mail: richard.jones@gapac.com Fac. Name: GREDE - REEDSBURG FOUNDRY License Number: 2974 Expiration Date: 09/30/2008 Activity Description: Landfill > 500,000 Cu Yd - Monofill Contact: DAVID WILLIAMSON, ENV ENGR (608) 524-6424 REEDSBURG, WI 53959 **DNR Region: South Central Region** (County: Sauk 700 ASH STREET REEDSBURG, WI 53959 DNR Fac. ID: 157050850 ÈPA ID: E-mail: dwilliamson@grede.com Fac. Name: HWY G SANITARY LF License Number: 3100 Expiration Date: 09/30/2008 Loc. Addr.: CNTY HWY G Activity Description: Landfill 50,000-500,000 Cu Yd **CLOVERLAND TN, WI** Contact: MARK BUSHA, FACILITY MGR (715) 479-2938 DNR Region: Northern Region County: Vilas BOX 938 EAGLE RIVER, WI 54521 DNR Fac. ID: 764122040 EPA ID: E-mail: highwayg@newnorth.net Fac. Name: JANESVILLE CTY LF (NEW) License Number: 3939 Expiration Date: 09/30/2008

Loc. Addr.: 225 BLACK BRIDGE RD

JANESVILLE, WI 53545

DNR Region: South Central Region DNR Fac. ID: 354000350

Fac. Name: JUNEAU CNTY LF #2 Loc. Addr.: W7611 CEYLON RD

MAUSTON, WI 53948 **DNR Region: West Central Region**

DNR Fac. ID: 729040840

County: Juneau

County: Rock

EPA ID:

EPA ID:

Activity Description: Landfill > 500,000 Cu Yd

Contact: LINDSAY MOTL, ENVIR TECHNICIAN (608) 755-3110

PO BOX 5005 JANESVILLE, WI 53547-5005

E-mail: motll@ci.janesville.wi.us

License Number: 3070

Expiration Date: 09/30/2008

Activity Description: Landfill 50,000-500,000 Cu Yd Contact: WILLIAM FRISCH, DPW (608) 847-9444 930 E STATE ST MAUSTON, WI 53948

E-mail:

Unless specified in the activity description, information about the commercial availability of the licensee is not known.

Fac. Name: KESTREL HAWK LF Loc. Addr.: 1989 OAKES RD		License Number: 572 Expiration Date: 09/30/2008 Activity Description: Landfill > 500,000 Cu Yd
RACINE, WI 53406		Contact: MICHAEL ETTNER, GEN MGR (262) 884-7080
DNR Region: Southeast Region	County: Racine	1989 OAKES RD RACINE, WI 53406
DNR Fac. ID: 252076990	EPA ID: WID076171008	E-mail: ettnerm@repsrvcentral
Fac. Name: KEWAUNEE CNTY SW BA	ALEFILL & COMPOST SITE	License Number: 2975 Expiration Date: 09/30/2008
Loc. Addr.: E3726 CTH L		Activity Description: Landfill > 500,000 Cu Yd
WEST KEWAUNEE, WI 54	216	Contact: DALE JANDRAIN, SW MGR (920) 388-2223
DNR Region: Northeast Region	County: Kewaunee	E4280 CTH F KEWAUNEE, WI 54216
DNR Fac. ID: 431006070	EPA ID:	E-mail: jandraid@kewauneeco.org
Fac. Name: KOHLER CO LF		License Number: 1508 Expiration Date: 09/30/2008
Loc. Addr.: CNTY HWY PP		Activity Description: Landfill > 500,000 Cu Yd - Monofill
KOHLER VIL, WI 53044		Contact: RICHARD PFARRER ENGINEER (920) 457-4441
DNR Region: Southeast Region DNR Fac. ID: 460015380	County: Sheboygan	444 HIGHLAND DRIVE KOHLER, WI 53044
	EPA ID:	E-mail: dick.pfarrer@kohler.com
Fac. Name: LA CROSSE CNTY MSW L	F & ASH MONOFILL	License Number: 3253 Expiration Date: 09/30/2008
Loc. Addr.: 6500 STATE RD 16		Activity Description: Landfill > 500,000 Cu Yd
LA CROSSE, WI 54601 DNR Region: West Central Region	County La Cranca	Contact: BRIAN TIPPETTS, SW DIRECTOR (608) 785-9572
DNR Fac. ID: 632063630	County: La Crosse EPA ID:	6500 STATE RD 16 LA CROSSE, WI 54601
	_ `	E-mail: tippetts.brian@co.la-crosse.wi.us
Fac. Name: LINCOLN CNTY SANITAR	YLF	License Number: 3141 Expiration Date: 09/30/2008
Loc. Addr.: N4750 LANDFILL LN MERRILL TN, WI 54452		Activity Description: Landfill > 500,000 Cu Yd Contact: ROBERT REICHELT, MANAGER (715) 536-9636
DNR Region: Northern Region	County: Lincoln	N 4750 LANDFILL LANE MERRILL, WI 54452
DNR Fac. ID: 735051460	EPA ID:	E-mail:
F. N. W. MALLADD DIDGE DECYCL	LUIO A DIODOCAL FACILITY	
Fac. Name: MALLARD RIDGE RECYCL Loc. Addr.: W8470 STATE RD 11	LING & DISPOSAL FACILITY	License Number: 3244 Expiration Date: 09/30/2008 Activity Description: Landfill > 500,000 Cu Yd
DARIEN TN, WI 53115	County: Walworth	Contact: MICHAEL WILLIAMS, GEN MGR (262) 724-3257
	County: Walworth EPA ID:	
DARIEN TN, WI 53115 DNR Region: Southeast Region	•	Contact: MICHAEL WILLIAMS, GEN MGR (262) 724-3257 W 8470 STATE RD 11 DELAVAN, WI 53115
DARIEN TN, WI 53115 DNR Region: Southeast Region DNR Fac. ID: 265089770	•	Contact: MICHAEL WILLIAMS, GEN MGR (262) 724-3257 W 8470 STATE RD 11 DELAVAN, WI 53115 E-mail: williamsmi@repsrv.com
DARIEN TN, WI 53115 DNR Region: Southeast Region DNR Fac. ID: 265089770 Fac. Name: MAR-OCO LF	EPA ID:	Contact: MICHAEL WILLIAMS, GEN MGR (262) 724-3257 W 8470 STATE RD 11 DELAVAN, WI 53115 E-mail: williamsmi@repsrv.com License Number: 3095 Expiration Date: 09/30/2008
DARIEN TN, WI 53115 DNR Region: Southeast Region DNR Fac. ID: 265089770 Fac. Name: MAR-OCO LF Loc. Addr.: N7785 SHAFFER RD STEPHENSON TN, WI 5414 DNR Region: Northeast Region	EPA ID: 43 County: Marinette	Contact: MICHAEL WILLIAMS, GEN MGR (262) 724-3257 W 8470 STATE RD 11 DELAVAN, WI 53115 E-mail: williamsmi@repsrv.com License Number: 3095 Expiration Date: 09/30/2008 Activity Description: Landfill > 500,000 Cu Yd
DARIEN TN, WI 53115 DNR Region: Southeast Region DNR Fac. ID: 265089770 Fac. Name: MAR-OCO LF Loc. Addr.: N7785 SHAFFER RD STEPHENSON TN, WI 5414	EPA ID:	Contact: MICHAEL WILLIAMS, GEN MGR (262) 724-3257 W 8470 STATE RD 11 DELAVAN, WI 53115 E-mail: williamsmi@repsrv.com License Number: 3095 Expiration Date: 09/30/2008 Activity Description: Landfill > 500,000 Cu Yd Contact: JOHN LEFEBVRE, SW ADMIN (715) 732-7535
DARIEN TN, WI 53115 DNR Region: Southeast Region DNR Fac. ID: 265089770 Fac. Name: MAR-OCO LF Loc. Addr.: N7785 SHAFFER RD STEPHENSON TN, WI 5414 DNR Region: Northeast Region	EPA ID: 43 County: Marinette EPA ID:	Contact: MICHAEL WILLIAMS, GEN MGR (262) 724-3257 W 8470 STATE RD 11 DELAVAN, WI 53115 E-mail: williamsmi@repsrv.com License Number: 3095 Expiration Date: 09/30/2008 Activity Description: Landfill > 500,000 Cu Yd Contact: JOHN LEFEBVRE, SW ADMIN (715) 732-7535 1926 HALL AVE MARINETTE, WI 54143-1717 E-mail: jlefebvre@marinettecounty.com License Number: 3338 Expiration Date: 09/30/2008
DARIEN TN, WI 53115 DNR Region: Southeast Region DNR Fac. ID: 265089770 Fac. Name: MAR-OCO LF Loc. Addr.: N7785 SHAFFER RD STEPHENSON TN, WI 5414 DNR Region: Northeast Region DNR Fac. ID: 438080940 Fac. Name: MARATHON CNTY LF ARE Loc. Addr.: R18500 E STH 29	EPA ID: 43 County: Marinette EPA ID:	Contact: MICHAEL WILLIAMS, GEN MGR (262) 724-3257 W 8470 STATE RD 11 DELAVAN, WI 53115 E-mail: williamsmi@repsrv.com License Number: 3095 Expiration Date: 09/30/2008 Activity Description: Landfill > 500,000 Cu Yd Contact: JOHN LEFEBVRE, SW ADMIN (715) 732-7535 1926 HALL AVE MARINETTE, WI 54143-1717 E-mail: jlefebvre@marinettecounty.com License Number: 3338 Expiration Date: 09/30/2008 Activity Description: Landfill > 500,000 Cu Yd
DARIEN TN, WI 53115 DNR Region: Southeast Region DNR Fac. ID: 265089770 Fac. Name: MAR-OCO LF Loc. Addr.: N7785 SHAFFER RD STEPHENSON TN, WI 5414 DNR Region: Northeast Region DNR Fac. ID: 438080940 Fac. Name: MARATHON CNTY LF ARE Loc. Addr.: R18500 E STH 29 RINGLE, WI 54471	EPA ID: 43 County: Marinette EPA ID:	Contact: MICHAEL WILLIAMS, GEN MGR (262) 724-3257 W 8470 STATE RD 11 DELAVAN, WI 53115 E-mail: williamsmi@repsrv.com License Number: 3095 Expiration Date: 09/30/2008 Activity Description: Landfill > 500,000 Cu Yd Contact: JOHN LEFEBVRE, SW ADMIN (715) 732-7535 1926 HALL AVE MARINETTE, WI 54143-1717 E-mail: jlefebvre@marinettecounty.com License Number: 3338 Expiration Date: 09/30/2008 Activity Description: Landfill > 500,000 Cu Yd Contact: EILEEN GUTHRIE, SW FAC SUPV (715) 446-3339
DARIEN TN, WI 53115 DNR Region: Southeast Region DNR Fac. ID: 265089770 Fac. Name: MAR-OCO LF Loc. Addr.: N7785 SHAFFER RD STEPHENSON TN, WI 5414 DNR Region: Northeast Region DNR Fac. ID: 438080940 Fac. Name: MARATHON CNTY LF ARE Loc. Addr.: R18500 E STH 29 RINGLE, WI 54471 DNR Region: West Central Region	EPA ID: 43 County: Marinette EPA ID: EA B County: Marathon	Contact: MICHAEL WILLIAMS, GEN MGR (262) 724-3257 W 8470 STATE RD 11 DELAVAN, WI 53115 E-mail: williamsmi@repsrv.com License Number: 3095 Expiration Date: 09/30/2008 Activity Description: Landfill > 500,000 Cu Yd Contact: JOHN LEFEBVRE, SW ADMIN (715) 732-7535 1926 HALL AVE MARINETTE, WI 54143-1717 E-mail: jlefebvre@marinettecounty.com License Number: 3338 Expiration Date: 09/30/2008 Activity Description: Landfill > 500,000 Cu Yd Contact: EILEEN GUTHRIE, SW FAC SUPV (715) 446-3339 R18500 E \$TH 29 RINGLE, WI 54471-9754
DARIEN TN, WI 53115 DNR Region: Southeast Region DNR Fac. ID: 265089770 Fac. Name: MAR-OCO LF Loc. Addr.: N7785 SHAFFER RD STEPHENSON TN, WI 5414 DNR Region: Northeast Region DNR Fac. ID: 438080940 Fac. Name: MARATHON CNTY LF ARE Loc. Addr.: R18500 E STH 29 RINGLE, WI 54471 DNR Region: West Central Region DNR Fac. ID: 737092730	EPA ID: 43 County: Marinette EPA ID: EA B County: Marathon EPA ID:	Contact: MICHAEL WILLIAMS, GEN MGR (262) 724-3257 W 8470 STATE RD 11 DELAVAN, WI 53115 E-mail: williamsmi@repsrv.com License Number: 3095 Expiration Date: 09/30/2008 Activity Description: Landfill > 500,000 Cu Yd Contact: JOHN LEFEBVRE, SW ADMIN (715) 732-7535 1926 HALL AVE MARINETTE, WI 54143-1717 E-mail: jlefebvre@marinettecounty.com License Number: 3338 Expiration Date: 09/30/2008 Activity Description: Landfill > 500,000 Cu Yd Contact: EILEEN GUTHRIE, SW FAC SUPV (715) 446-3339 R18500 E STH 29 RINGLE, WI 54471-9754 E-mail: eguthrie@co.marathon.wi.us
DARIEN TN, WI 53115 DNR Region: Southeast Region DNR Fac. ID: 265089770 Fac. Name: MAR-OCO LF Loc. Addr.: N7785 SHAFFER RD STEPHENSON TN, WI 5414 DNR Region: Northeast Region DNR Fac. ID: 438080940 Fac. Name: MARATHON CNTY LF ARE Loc. Addr.: R18500 E STH 29 RINGLE, WI 54471 DNR Region: West Central Region DNR Fac. ID: 737092730 Fac. Name: METRO LANDFILL & DEVE	EPA ID: 43 County: Marinette EPA ID: EA B County: Marathon EPA ID:	Contact: MICHAEL WILLIAMS, GEN MGR (262) 724-3257 W 8470 STATE RD 11 DELAVAN, WI 53115 E-mail: williamsmi@repsrv.com License Number: 3095 Expiration Date: 09/30/2008 Activity Description: Landfill > 500,000 Cu Yd Contact: JOHN LEFEBVRE, SW ADMIN (715) 732-7535 1926 HALL AVE MARINETTE, WI 54143-1717 E-mail: jlefebvre@marinettecounty.com License Number: 3338 Expiration Date: 09/30/2008 Activity Description: Landfill > 500,000 Cu Yd Contact: EILEEN GUTHRIE, SW FAC SUPV (715) 446-3339 R18500 E \$TH 29 RINGLE, WI 54471-9754 E-mail: eguthrie@co.marathon.wi.us License Number: 1099 Expiration Date: 09/30/2008
DARIEN TN, WI 53115 DNR Region: Southeast Region DNR Fac. ID: 265089770 Fac. Name: MAR-OCO LF Loc. Addr.: N7785 SHAFFER RD STEPHENSON TN, WI 5414 DNR Region: Northeast Region DNR Fac. ID: 438080940 Fac. Name: MARATHON CNTY LF ARE Loc. Addr.: R18500 E STH 29 RINGLE, WI 54471 DNR Region: West Central Region DNR Fac. ID: 737092730 Fac. Name: METRO LANDFILL & DEVE Loc. Addr.: 10712 S 124TH ST	EPA ID: 43 County: Marinette EPA ID: EA B County: Marathon EPA ID:	Contact: MICHAEL WILLIAMS, GEN MGR (262) 724-3257 W 8470 STATE RD 11 DELAVAN, WI 53115 E-mail: williamsmi@repsrv.com License Number: 3095 Expiration Date: 09/30/2008 Activity Description: Landfill > 500,000 Cu Yd Contact: JOHN LEFEBVRE, SW ADMIN (715) 732-7535 1926 HALL AVE MARINETTE, WI 54143-1717 E-mail: jlefebvre@marinettecounty.com License Number: 3338 Expiration Date: 09/30/2008 Activity Description: Landfill > 500,000 Cu Yd Contact: EILEEN GUTHRIE, SW FAC SUPV (715) 446-3339 R18500 E STH 29 RINGLE, WI 54471-9754 E-mail: eguthrie@co.marathon.wi.us License Number: 1099 Expiration Date: 09/30/2008 Activity Description: Landfill > 500,000 Cu Yd
DARIEN TN, WI 53115 DNR Region: Southeast Region DNR Fac. ID: 265089770 Fac. Name: MAR-OCO LF Loc. Addr.: N7785 SHAFFER RD STEPHENSON TN, WI 5414 DNR Region: Northeast Region DNR Fac. ID: 438080940 Fac. Name: MARATHON CNTY LF ARE Loc. Addr.: R18500 E STH 29 RINGLE, WI 54471 DNR Region: West Central Region DNR Fac. ID: 737092730 Fac. Name: METRO LANDFILL & DEVE Loc. Addr.: 10712 S 124TH ST FRANKLIN, WI 53132	EPA ID: 43 County: Marinette EPA ID: EA B County: Marathon EPA ID: ELOPMENT	Contact: MICHAEL WILLIAMS, GEN MGR (262) 724-3257 W 8470 STATE RD 11 DELAVAN, WI 53115 E-mail: williamsmi@repsrv.com License Number: 3095 Expiration Date: 09/30/2008 Activity Description: Landfill > 500,000 Cu Yd Contact: JOHN LEFEBVRE, SW ADMIN (715) 732-7535 1926 HALL AVE MARINETTE, WI 54143-1717 E-mail: jlefebvre@marinettecounty.com License Number: 3338 Expiration Date: 09/30/2008 Activity Description: Landfill > 500,000 Cu Yd Contact: EILEEN GUTHRIE, SW FAC SUPV (715) 446-3339 R18500 E \$TH 29 RINGLE, WI 54471-9754 E-mail: eguthrie@co.marathon.wi.us License Number: 1099 Expiration Date: 09/30/2008 Activity Description: Landfill > 500,000 Cu Yd Contact: MICHAEL HACKNEY, DIST MGR (414) 529-6180 x113
DARIEN TN, WI 53115 DNR Region: Southeast Region DNR Fac. ID: 265089770 Fac. Name: MAR-OCO LF Loc. Addr.: N7785 SHAFFER RD STEPHENSON TN, WI 5414 DNR Region: Northeast Region DNR Fac. ID: 438080940 Fac. Name: MARATHON CNTY LF ARE Loc. Addr.: R18500 E STH 29 RINGLE, WI 54471 DNR Region: West Central Region DNR Fac. ID: 737092730 Fac. Name: METRO LANDFILL & DEVE Loc. Addr.: 10712 S 124TH ST	EPA ID: 43 County: Marinette EPA ID: EA B County: Marathon EPA ID:	Contact: MICHAEL WILLIAMS, GEN MGR (262) 724-3257 W 8470 STATE RD 11 DELAVAN, WI 53115 E-mail: williamsmi@repsrv.com License Number: 3095 Expiration Date: 09/30/2008 Activity Description: Landfill > 500,000 Cu Yd Contact: JOHN LEFEBVRE, SW ADMIN (715) 732-7535 1926 HALL AVE MARINETTE, WI 54143-1717 E-mail: jlefebvre@marinettecounty.com License Number: 3338 Expiration Date: 09/30/2008 Activity Description: Landfill > 500,000 Cu Yd Contact: EILEEN GUTHRIE, SW FAC SUPV (715) 446-3339 R18500 E STH 29 RINGLE, WI 54471-9754 E-mail: eguthrie@co.marathon.wi.us License Number: 1099 Expiration Date: 09/30/2008 Activity Description: Landfill > 500,000 Cu Yd
DARIEN TN, WI 53115 DNR Region: Southeast Region DNR Fac. ID: 265089770 Fac. Name: MAR-OCO LF Loc. Addr.: N7785 SHAFFER RD STEPHENSON TN, WI 5414 DNR Region: Northeast Region DNR Fac. ID: 438080940 Fac. Name: MARATHON CNTY LF ARE Loc. Addr.: R18500 E STH 29 RINGLE, WI 54471 DNR Region: West Central Region DNR Fac. ID: 737092730 Fac. Name: METRO LANDFILL & DEVE Loc. Addr.: 10712 S 124TH ST FRANKLIN, WI 53132 DNR Region: Southeast Region DNR Fac. ID: 241168620	EPA ID: 43 County: Marinette EPA ID: EA B County: Marathon EPA ID: ELOPMENT County: Milwaukee EPA ID: WID098547854	Contact: MICHAEL WILLIAMS, GEN MGR (262) 724-3257 W 8470 STATE RD 11 DELAVAN, WI 53115 E-mail: williamsmi@repsrv.com License Number: 3095 Expiration Date: 09/30/2008 Activity Description: Landfill > 500,000 Cu Yd Contact: JOHN LEFEBVRE, SW ADMIN (715) 732-7535 1926 HALL AVE MARINETTE, WI 54143-1717 E-mail: jlefebvre@marinettecounty.com License Number: 3338 Expiration Date: 09/30/2008 Activity Description: Landfill > 500,000 Cu Yd Contact: EILEEN GUTHRIE, SW FAC SUPV (715) 446-3339 R18500 E \$TH 29 RINGLE, WI 54471-9754 E-mail: eguthrie@co.marathon.wi.us License Number: 1099 Expiration Date: 09/30/2008 Activity Description: Landfill > 500,000 Cu Yd Contact: MICHAEL HACKNEY, DIST MGR (414) 529-6180 x113 10712 S 124TH ST FRANKLIN, WI 53132 E-mail: jdunham@wm.com
DARIEN TN, WI 53115 DNR Region: Southeast Region DNR Fac. ID: 265089770 Fac. Name: MAR-OCO LF Loc. Addr.: N7785 SHAFFER RD STEPHENSON TN, WI 5414 DNR Region: Northeast Region DNR Fac. ID: 438080940 Fac. Name: MARATHON CNTY LF ARE Loc. Addr.: R18500 E STH 29 RINGLE, WI 54471 DNR Region: West Central Region DNR Fac. ID: 737092730 Fac. Name: METRO LANDFILL & DEVE Loc. Addr.: 10712 S 124TH ST FRANKLIN, WI 53132 DNR Region: Southeast Region	EPA ID: 43 County: Marinette EPA ID: EA B County: Marathon EPA ID: ELOPMENT County: Milwaukee EPA ID: WID098547854	Contact: MICHAEL WILLIAMS, GEN MGR (262) 724-3257 W 8470 STATE RD 11 DELAVAN, WI 53115 E-mail: williamsmi@repsrv.com License Number: 3095 Expiration Date: 09/30/2008 Activity Description: Landfill > 500,000 Cu Yd Contact: JOHN LEFEBVRE, SW ADMIN (715) 732-7535 1926 HALL AVE MARINETTE, WI 54143-1717 E-mail: jlefebvre@marinettecounty.com License Number: 3338 Expiration Date: 09/30/2008 Activity Description: Landfill > 500,000 Cu Yd Contact: EILEEN GUTHRIE, SW FAC SUPV (715) 446-3339 R18500 E STH 29 RINGLE, WI 54471-9754 E-mail: eguthrie@co.marathon.wi.us License Number: 1099 Expiration Date: 09/30/2008 Activity Description: Landfill > 500,000 Cu Yd Contact: MICHAEL HACKNEY, DIST MGR (414) 529-6180 x113 10712 S 124TH ST FRANKLIN, WI 53132 E-mail: jdunham@wm.com License Number: 3660 Expiration Date: 09/30/2008
DARIEN TN, WI 53115 DNR Region: Southeast Region DNR Fac. ID: 265089770 Fac. Name: MAR-OCO LF Loc. Addr.: N7785 SHAFFER RD STEPHENSON TN, WI 5414 DNR Region: Northeast Region DNR Fac. ID: 438080940 Fac. Name: MARATHON CNTY LF ARE Loc. Addr.: R18500 E STH 29 RINGLE, WI 54471 DNR Region: West Central Region DNR Fac. ID: 737092730 Fac. Name: METRO LANDFILL & DEVE Loc. Addr.: 10712 S 124TH ST FRANKLIN, WI 53132 DNR Region: Southeast Region DNR Fac. ID: 241168620 Fac. Name: MONROE CNTY RIDGEVIL	EPA ID: 43 County: Marinette EPA ID: EA B County: Marathon EPA ID: ELOPMENT County: Milwaukee EPA ID: WID098547854	Contact: MICHAEL WILLIAMS, GEN MGR (262) 724-3257 W 8470 STATE RD 11 DELAVAN, WI 53115 E-mail: williamsmi@repsrv.com License Number: 3095 Expiration Date: 09/30/2008 Activity Description: Landfill > 500,000 Cu Yd Contact: JOHN LEFEBVRE, SW ADMIN (715) 732-7535 1926 HALL AVE MARINETTE, WI 54143-1717 E-mail: jlefebvre@marinettecounty.com License Number: 3338 Expiration Date: 09/30/2008 Activity Description: Landfill > 500,000 Cu Yd Contact: EILEEN GUTHRIE, SW FAC SUPV (715) 446-3339 R18500 E \$TH 29 RINGLE, WI 54471-9754 E-mail: eguthrie@co.marathon.wi.us License Number: 1099 Expiration Date: 09/30/2008 Activity Description: Landfill > 500,000 Cu Yd Contact: MICHAEL HACKNEY, DIST MGR (414) 529-6180 x113 10712 S 124TH ST FRANKLIN, WI 53132 E-mail: jdunham@wm.com
DARIEN TN, WI 53115 DNR Region: Southeast Region DNR Fac. ID: 265089770 Fac. Name: MAR-OCO LF Loc. Addr.: N7785 SHAFFER RD STEPHENSON TN, WI 5414 DNR Region: Northeast Region DNR Fac. ID: 438080940 Fac. Name: MARATHON CNTY LF ARE Loc. Addr.: R18500 E STH 29 RINGLE, WI 54471 DNR Region: West Central Region DNR Fac. ID: 737092730 Fac. Name: METRO LANDFILL & DEVE Loc. Addr.: 10712 S 124TH ST FRANKLIN, WI 53132 DNR Region: Southeast Region DNR Fac. ID: 241168620 Fac. Name: MONROE CNTY RIDGEVIL Loc. Addr.: 20890 JUNCO RD	EPA ID: 43 County: Marinette EPA ID: EA B County: Marathon EPA ID: ELOPMENT County: Milwaukee EPA ID: WID098547854	Contact: MICHAEL WILLIAMS, GEN MGR (262) 724-3257 W 8470 STATE RD 11 DELAVAN, WI 53115 E-mail: williamsmi@repsrv.com License Number: 3095 Expiration Date: 09/30/2008 Activity Description: Landfill > 500,000 Cu Yd Contact: JOHN LEFEBVRE, SW ADMIN (715) 732-7535 1926 HALL AVE MARINETTE, WI 54143-1717 E-mail: jlefebvre@marinettecounty.com License Number: 3338 Expiration Date: 09/30/2008 Activity Description: Landfill > 500,000 Cu Yd Contact: EILEEN GUTHRIE, SW FAC SUPV (715) 446-3339 R18500 E \$TH 29 RINGLE, WI 54471-9754 E-mail: eguthrie@co.marathon.wi.us License Number: 1099 Expiration Date: 09/30/2008 Activity Description: Landfill > 500,000 Cu Yd Contact: MICHAEL HACKNEY, DIST MGR (414) 529-6180 x113 10712 S 124TH ST FRANKLIN, WI 53132 E-mail: jdunham@wm.com License Number: 3660 Expiration Date: 09/30/2008 Activity Description: Landfill > 500,000 Cu Yd

Fac. Name: NORTHERN STATES POW Loc. Addr.: 30750 WOODLAND RD EILEEN TN, WI 54806 DNR Region: Northern Region DNR Fac. ID: 804047420	VER CO - WOODFIELD ASH LE County: Bayfield EPA ID:	License Number: 3233 Expiration Date: 09/30/2008 Activity Description: Landfill 50,000-500,000 Cu Yd Contact: LEROY WILDER, SR ENV ANALYST (715) 839-2691 PO BOX 8 EAU CLAIRE, WI 54702 E-mail: leroy.j.wilder@xcelenergy.com
Fac. Name: OUTAGAMIE CNTY SW DI' Loc. Addr.: 3600 E NORTHLAND AVE GRAND CHUTE&VANDEN DNR Region: Northeast Region DNR Fac. ID: 445012370	· -	License Number: 2484 Expiration Date: 09/30/2008 Activity Description: Landfill > 500,000 Cu Yd Contact: PHILIP P STECKER, SW DIR (920) 832-5277 1419 HOLLAND RD APPLETON, WI 54911 E-mail: steckepp@co.outagamie.wi.us
Fac. Name: PACKAGING CORP OF AN Loc. Addr.: N9090 CTH E BRADLEY TN, WI 54487 DNR Region: Northern Region DNR Fac. ID: 735050580	County: Lincoln EPA ID:	License Number: 3114 Expiration Date: 09/30/2008 Activity Description: Landfill > 500,000 Cu Yd - Monofill Contact: BRUCE A RIDLEY, MILL MGR (715) 453-2131 N9090 COUNTY RD E TOMAHAWK, WI 54487 E-mail:
Fac. Name: PORTAGE CNTY LF Loc. Addr.: CTH QQ CUSTER TN, WI 54423 DNR Region: West Central Region DNR Fac. ID: 750031370	County: Portage EPA ID:	License Number: 2966 Expiration Date: 09/30/2008 Activity Description: Landfill > 500,000 Cu Yd Contact: MELEESA JOHNSON, ADMINISTRATOR (715) 345-5970 600 MOORE RD PLOVER, WI 54467 E-mail: johnsome@co.portage.wi.us
Fac. Name: RED HILLS LANDFILL - PH Loc. Addr.: 1701 CTH Z KAUKAUNA CTY, WI 54130 DNR Region: Northeast Region DNR Fac. ID: 445093440		License Number: 3251 Expiration Date: 09/30/2008 Activity Description: Landfill > 500,000 Cu Yd - Monofill Contact: THOMAS G JAYNE, MGR ENV SERVICES (920) 766-8656 600 THILMANY RD KAUKAUNA, WI 54130 E-mail: thomas.jayne@thilmany.com
Fac. Name: RHINELANDER PAPER CO Loc. Addr.: HWY 17 PINE LAKE TN, WI 54501 DNR Region: Northern Region DNR Fac. ID: 744012280	County: Oneida EPA ID:	License Number: 2965 Expiration Date: 09/30/2008 Activity Description: Landfill 50,000-500,000 Cu Yd Contact: JIM COMBS, MGR-ENV CNTRL (715) 369-4160 515 W DAVENPORT ST RHINELANDER, WI 54501 E-mail: jcombs@wausaupaper.com
Fac. Name: SANITARY NORTHWOODS Loc. Addr.: 23RD ST S OFF CTH M STANLEY TN, WI 53708 DNR Region: Northern Region DNR Fac. ID: 603066530	REFUSE DISPOSAL LLC County: Barron EPA ID:	License Number: 3212 Expiration Date: 09/30/2008 Activity Description: Landfill > 500,000 Cu Yd Contact: WILLIAM PROUD, PRESIDENT (715) 723-7161 14248 109TH AVENUE CHIPPEWA FALLS, WI 54729 E-mail: proud01@centurytel.net
Fac. Name: SHAWANO CTY PHASE 2 I Loc. Addr.: 1099 RUSCH RD SHAWANO, WI 54166 DNR Region: Northeast Region DNR Fac. ID: 459073340	County: Shawano EPA ID:	License Number: 3069 Expiration Date: 09/30/2008 Activity Description: Landfill > 500,000 Cu Yd Contact: RICK J STAUTZ, DIR PUB WKS (715) 526-3512 2905 E RICHMOND ST SHAWANO, WI 54166 E-mail:
Fac. Name: STORA ENSO NORTH AME Loc. Addr.: 2811 FIFTH AVE N WISCONSIN RAPIDS, WI 54 DNR Region: West Central Region DNR Fac. ID: 772039950		License Number: 2488 Expiration Date: 09/30/2008 Activity Description: Landfill > 500,000 Cu Yd - Monofill Contact: MATT WOJAHN, WQC SUPV (715) 422-3873 PO BOX 8050 WISCONSIN RAPIDS, WI 54495 E-mail: matt.wojahn@storaenso.com
Fac. Name: STORA ENSO NORTH AME Loc. Addr.: 2690 W RIVER DR LINWOOD TN, WI 54495 DNR Region: West Central Region DNR Fac. ID: 750031480	County: Portage	License Number: 1686 Expiration Date: 09/30/2008 Activity Description: Landfill > 500,000 Cu Yd - Monofill Contact: DEANNA HAEN, ENV SUPV (715) 345-6633 PO BOX 8050 WISCONSIN RAPIDS, WI 54495-8050 E-mail: deanna.haen@storaenso.com

Fac. Name: STORA ENSO NORTH AN	MERICA - WIS RAPIDS F&E LF	License Number: 1838 Expiration Date: 09/30/2008
Loc. Addr.: 950 FOURTH AVE N		Activity Description: Landfill > 500,000 Cu Yd - Monofill
WISCONSIN RAPIDS, WI		Contact: KI HARMON (715) 422-3568
DNR Region: West Central Region	County: Wood	PO BOX 8050 WISCONSIN RAPIDS, WI 54495-8050
DNR Fac. ID: 772040610	EPA ID:	E-mail: ki.harman@storaenso.com
Fac. Name: SUPERIOR CTY MOCCAS	SIN MIKE LF	License Number: 2627 Expiration Date: 09/30/2008
Loc. Addr.: MOCCASIN MIKE RD		Activity Description: Landfill > 500,000 Cu Yd
SUPERIOR, WI 54880		Contact: JEFF VITO, PW DIRECTOR (715) 394-0691
DNR Region: Northern Region	County: Douglas	1316 NORTH 14TH ST SUPERIOR, WI 54880
DNR Fac. ID: 816041600	EPA ID:	E-mail: creichhoff@sehinc.com
Fac. Name: TOMAHAWK LAND CO O	E DELAWARE LLC NORTULE	License Number: 3275 Expiration Date: 09/30/2008
Loc. Addr.: 3111 CTH G	F DELAWARE LLC NORTH LF	
		Activity Description: Landfill > 500,000 Cu Yd - Monofill
VINLAND TN, WI	County Winnsham	Contact: RICHARD F JONES, LANDFILL MGR (920) 438-2190
DNR Region: Northeast Region	County: Winnebago	1919 S BROADWAY GREEN BAY, WI 54307-9130
DNR Fac. ID: 471093040	EPA ID: WIR000115360	E-mail: richard.jones@gapac.com
Fac. Name: US ARMY BADGER AMM	UNITION PLT C & D LF	License Number: 3646 Expiration Date: 09/30/2008
Loc. Addr.: 2 BADGER RD		Activity Description: Landfill > 500,000 Cu Yd
BARABOO, WI 53913-500	0	Contact: JOAN M KENNEY, INSTALLATION DIRECTOR (608) 643-3361
DNR Region: South Central Region	County: Sauk	2 BADGER RD BARABOO, WI 53913-5000
DNR Fac. ID: 157053930	EPA ID:	E-mail: joan.m.kenney@us.army.mil
Fac. Name: US ARMY BADGER ARMY	Y AMMUNITION PLT LF	License Number: 3118 Expiration Date: 09/30/2008
Loc. Addr.: 2 BADGER RD		Activity Description: Landfill 50,000-500,000 Cu Yd
SUMPTER/MERRIMAC TO	I, WI 53913	Contact: JOAN M KENNEY, INSTALLATION DIR (608) 356-5525
DNR Region: South Central Region	County: Sauk	2 BADGER RD BARABOO, WI 53913
DNR Fac. ID: 157071420	EPA ID:	E-mail: joan.m.kenney@us.army.mil
Fac. Name: VEOLIA ES CRANBERRY	CREEK LF LLC	License Number: 2967 Expiration Date: 09/30/2008
Loc. Addr.: 2510 ENGEL RD		Activity Description: Landfill > 500,000 Cu Yd
WISCONSIN RAPIDS, WI		Contact: FRED FOLSOM, GEN MGR (715) 421-3966
DNR Region: West Central Region	County: Wood	2510 ENGEL RD WISCONSIN RAPIDS, WI 54495
DNR Fac. ID: 772057330	EPA ID: WID000779140	E-mail:
Fac. Name: VEOLIA ES EMERALD PA	RK LANDFILL LLC	License Number: 3290 Expiration Date: 09/30/2008
Loc. Addr.: W124 S10629 S 124TH ST	•	Activity Description: Landfill > 500,000 Cu Yd
MUSKEGO, WI 53150		Contact: TOM MARACH, SITE MGR (414) 529-1360
DNR Region: Southeast Region	County: Waukesha	W124 S10629 S 124TH ST MUSKEGO, WI 53150
DNR Fac. ID: 268244130	EPA ID: WIR00003012	E-mail: tamarach@onyxws.com
Fac. Name: VEOLIA ES GLACIER RID	GE LF LLC	License Number: 3068 Expiration Date: 09/30/2008
Loc. Addr.: RAASCHS HILL RD		Activity Description: Landfill > 500,000 Cu Yd
WILLIAMSTOWN TN, WI		Contact: JOHN KING, GEN MGR (920) 387-0987
DNR Region: South Central Region	County: Dodge	N7296 HWY V HORICON, WI 53032
DNR Fac. ID: 114063950	EPA ID:	E-mail: jhking@onyxws.com
Fac. Name: VEOLIA ES HICKORY ME	ADOWS LANDFILL LLC	License Number: 3134 Expiration Date: 09/30/2008
Loc. Addr.: W3105 SCHNEIDER RD		Activity Description: Landfill > 500,000 Cu Yd
CHILTON TN, WI 54129	'0	Contact: GARY MCLAREN, GEN MGR (920) 853-8553
DNR Region: Northeast Region	County: Calumet	W3105 SCHNEIDER RD HILBERT, WI 54129
DNR Fac. ID: 408042580	EPA ID:	E-mail:
Fac. Name: VEOLIA ES SEVEN MILE (CREEK LF LLC	License Number: 3097 Expiration Date: 09/30/2008
Loc. Addr.: 8001 OLSON DR		Activity Description: Landfill > 500,000 Cu Yd
EAU CLAIRE, WI 54703		Contact: MARK W VINALL, GEN MGR (715) 830-0284
DNR Region: West Central Region	County: Eau Claire	8001 OLSON DRIVE EAU CLAIRE, WI 54703
DNR Fac. ID: 618045450	EPA ID:	E-mail: mwvinall@onyxws.com

Solid Waste Landfills Licensed in Wisconsin Licensed for Year 2008 (Oct. 1, 2007 - Sept. 30, 2008)

Fac. Name: VERNON CNTY SOLID W. Loc. Addr.: S3705 CNTY RD LF VIROQUA, WI 54665 DNR Region: West Central Region DNR Fac. ID: 663038310	ASTE/RECYCLING FACILITY County: Vernon EPA ID: WID988642187	License Number: 3268 Expiration Date: 09/30/2008 Activity Description: Landfill 50,000-500,000 Cu Yd Contact: GAIL FRIE, SW MGR (608) 634-2900 S3705 CNTY RD LF VIROQUA, WI 54665 E-mail:
Fac. Name: W M W I - DEER TRACK F Loc. Addr.: N6756 WALDMANN LN FARMINGTON TN, WI 530 DNR Region: South Central Region DNR Fac. ID: 128062550		License Number: 3230 Expiration Date: 09/30/2008 Activity Description: Landfill > 500,000 Cu Yd Contact: DANIEL J LECLAIRE, ENVR ENGR (608) 837-9031 6002 NELSON RD SUN PRAIRIE, WI 53590 E-mail: dleclaire1@wm.com
Fac. Name: W M W I - MADISON PRAI Loc. Addr.: 6002 NELSON RD SUN PRAIRIE, WI 53590 DNR Region: South Central Region DNR Fac. ID: 113195280	RIE County: Dane EPA ID:	License Number: 3318 Expiration Date: 09/30/2008 Activity Description: Landfill > 500,000 Cu Yd Contact: DANIEL J LECLAIRE, ENVR ENGR (608) 837-9031 6002 NELSON RD SUN PRAIRIE, WI 53590 E-mail: dleclaire1@wm.com
Fac. Name: W M W I - PHEASANT RUI Loc. Addr.: 19414 60TH ST - HWY K & PARIS TN, WI 53104 DNR Region: Southeast Region DNR Fac. ID: 230069730		License Number: 3062 Expiration Date: 09/30/2008 Activity Description: Landfill > 500,000 Cu Yd Contact: THOMAS DIXON, DISTRICT MGR (262) 857-7956 19414 - 60TH ST BRISTOL, WI 53104 E-mail: tdixon@wm.com
		License Number: 3765 Expiration Date: 09/30/2008 Activity Description: Landfill > 500,000 Cu Yd Contact: THOMAS DIXON, DISTRICT MGR (262) 857-7956 19414 - 60TH ST BRISTOL, WI 53104 E-mail: tdixon@wm.com
Fac. Name: W M W I - RIDGEVIEW REL Loc. Addr.: 6207 HEMPTON LAKE RD FRANKLIN TN, WI 54247 DNR Region: Northeast Region DNR Fac. ID: 436020530		License Number: 3041 Expiration Date: 09/30/2008 Activity Description: Landfill > 500,000 Cu Yd Contact: KURT KIETZER, DISTRICT MGR (920) 732-4473 x228 PO BOX 227 WHITELAW, WI 54247 E-mail: kkietzer@wm.com
Fac. Name: W M W I - VALLEY TRAIL Loc. Addr.: N9101 WILLARD RD BERLIN TN, WI 54923 DNR Region: Northeast Region DNR Fac. ID: 424005010	County: Green Lake EPA ID:	License Number: 3066 Expiration Date: 09/30/2008 Activity Description: Landfill > 500,000 Cu Yd Contact: TODD HARTMAN, GEN MGRDIV PRES (920) 361-4995 PO BOX 286 BERLIN, WI 54923 E-mail: thartman@wm.com
Fac. Name: WASHINGTON ISLAND LF Loc. Addr.: EAST SIDE RD/GUNNLAU WASHINGTON ISLAND, W DNR Region: Northeast Region DNR Fac. ID: 415010530	GSSON RD	License Number: 2837 Expiration Date: 09/30/2008 Activity Description: Landfill 0-50,000 Cu Yd Contact: VALERIE CARPENTER, CLERK/TREASURER (920) 847-2522 PO BOX 220 WASHINGTON ISLAND, WI 54246. E-mail:
Fac. Name: WASTE MANAGEMENT W Loc. Addr.: N4581 HUTCHINSON RD STUBBS TN, WI 54819 DNR Region: Northern Region DNR Fac. ID: 855040230	I - TIMBERLINE TRAIL RDF County: Rusk EPA ID:	License Number: 3455 Expiration Date: 09/30/2008 Activity Description: Landfill > 500,000 Cu Yd Contact: TREVOR A WILSON, SITE MGR (715) 868-7000 x103 PO BOX 160 BRUCE, WI 54818-0160 E-mail: twilson5@wm.com
Fac. Name: WAUPACA FOUNDRY INC Loc. Addr.: ELM VALLEY RD WAUPACA TN, WI 54981 DNR Region: Northeast Region	LF#3	License Number: 3412 Expiration Date: 09/30/2008 Activity Description: Landfill > 500,000 Cu Yd - Monofill Contact: JEFFREY P LOEFFLER, ENV COORD (715) 258-1966 PO BOX 249 WAUPACA, WI 54981

DNR Fac. ID: 737054120

EPA ID:

Solid Waste Landfills Licensed in Wisconsin Licensed for Year 2008 (Oct. 1, 2007 - Sept. 30, 2008)

Fac. Name: WAUSAU PAPER PRINTING & WRITING LLC BROKAW License Number: 3350 Expiration Date: 09/30/2008 Loc. Addr.: 202 SECOND ST Activity Description: Landfill 50,000-500,000 Cu Yd BROKAW, WI Contact: STEVEN LEWENS, ENV MGR (715) 675-5169 **DNR Region: West Central Region** County: Marathon PO BOX 305 BROKAW, WI 54417 DNR Fac. ID: 737106590 EPA ID: E-mail: slewens@wausaupaper.com Fac. Name: WAUSAU PAPER SPECIALTY PRODUCTS LLC LF License Number: 2806 Expiration Date: 09/30/2008 Loc. Addr.: E 1/2 OF S 1/2, NW QTR S32 Activity Description: Landfill 50,000-500,000 Cu Yd Contact: JAMES N PAULS, MGR ENV SERVICES (715) 692-3330 MOSINEE, WI **DNR Region: West Central Region** County: Marathon 100 MAIN ST MOSINEE, WI 54455 DNR Fac. ID: 737056650 EPA ID: E-mail: jpauls@wausaupaper.com Fac. Name: WEPCO CALEDONIA LF License Number: 3232 Expiration Date: 09/30/2008 Loc. Addr.: 8719 DOUGLAS AVE Activity Description: Landfill > 500,000 Cu Yd - Monofill **CALEDONIA TN, WI 53108** Contact: TIMOTHY MUEHLFELD, PROJ MGR (414) 221-2206 DNR Region: Southeast Region County: Racine PO BOX 2046 - A539 MILWAUKEE, WI 53201 DNR Fac. ID: 252108450 EPA ID: E-mail: tim.muehlfeld@we-energies.com Fac. Name: WEPCO HWY 32 LF License Number: 2801 Expiration Date: 09/30/2008 Loc. Addr.: HWY 32 Activity Description: Landfill > 500,000 Cu Yd - Monofill **GRAFTON TN, WI 53024** Contact: TIMOTHY MUEHLFELD, PROJ ENGR (414) 221-2206 County: Ozaukee DNR Region: Southeast Region PO BOX 2046 MILWAUKEE, WI 53201 DNR Fac. ID: 246049100 EPA ID: E-mail: tim.muehlfeld@we-energies.com Fac. Name: WEPCO PLEASANT PRAIRIE LF License Number: 2786 Expiration Date: 09/30/2008 Loc. Addr.: Activity Description: Landfill > 500,000 Cu Yd - Monofill PLEASANT PRAIRIE TN, WI 53158 Contact: TIMOTHY MUEHLFELD, PROJECT MGR (414) 221-2438 DNR Region: Southeast Region County: Kenosha BOX 2046 - A539 MILWAUKEE, WI 53201-2046 DNR Fac. ID: 230056310 EPA ID: E-mail: tim.muehlfeld@we-energies.com Fac. Name: WI POWER & LIGHT CO ROCK RIVER GEN STN License Number: 728 Expiration Date: 09/30/2008 Loc. Addr.: 827 WBR TOWNLINE RD Activity Description: Landfill 50,000-500,000 Cu Yd **BELOIT TN, WI 53511** Contact: ROBERT M WEIMER, LF MGR/ENVR & SFTY SPEC (608) 364-6238 **DNR Region: South Central Region** County: Rock 827 WBR TOWNLINE RD BELOIT, WI 53511-8822 DNR Fac. ID: 154053900 EPA ID: E-mail: robertweimer@alliantenergy.com Fac. Name: WINNEBAGO CNTY SUNNYVIEW LF License Number: 3175 Expiration Date: 09/30/2008 Loc. Addr.: 100 W COUNTY RD Y Activity Description: Landfill > 500,000 Cu Yd **OSHKOSH, WI 54901** Contact: JAMES MORRIS, LANDFILL MGR (920) 232-1800 **DNR Region: Northeast Region** County: Winnebago 100 W COUNTY RD Y OSHKOSH, WI 54901 DNR Fac. ID: 471083910 EPA ID: WI0000918425 E-mail: jmorris@co.winnebago.wi.us Fac. Name: WIS POWER & LIGHT CO EDGEWATER GEN STN/I-43 License Number: 2853 Expiration Date: 09/30/2008 Loc. Addr.: 5400 FRONTAGE RD Activity Description: Landfill > 500,000 Cu Yd - Monofill WILSON TN, WI 53082 Contact: GREG NEAL - PLANT MANAGER (920) 459-6190 **DNR Region: Southeast Region** County: Sheboygan 3739 LAKESHORE DR SHEBOYGAN, WI 53081-7233 DNR Fac. ID: 460022090 EPA ID: E-mail: gregneal@alliantenergy.com Fac. Name: WIS PUBLIC SERV CORP-WESTON ASH DISP SITE #3 License Number: 3067 Expiration Date: 09/30/2008 Loc. Addr.: LEGNER RD Activity Description: Landfill > 500,000 Cu Yd - Monofill **KNOWLTON TN, WI 54307** Contact: BRIAN F BARTOSZEK, SEN ENV ENG (920) 433-2643 **DNR Region: West Central Region** County: Marathon PO BOX 19002 GREEN BAY, WI 54307-9002

E-mail: mvanden1@wpsr.com

State of Wisconsin Department of Natural Resources

Solid Waste Landfills Licensed in Wisconsin Licensed for Year 2008 (Oct. 1, 2007 - Sept. 30, 2008)

Fac. Name: WMWI-ORCHARD RIDGE RECYCLING & DISPOSAL

Loc. Addr.: W124 N9355 BOUNDARY RD MENOMONEE FALLS, WI 53051

DNR Region: Southeast Region

County: Waukesha

DNR Fac. ID: 268262940

EPA ID:

License Number: 3360

Expiration Date: 09/30/2008

Activity Description: Landfill > 500,000 Cu Yd

Contact: STEVE MEYER, DIST MGR (262) 253-8620 x114

W124 N9355 BOUNDARY RD MENOMONEE FALLS, WI 53051

E-mail:

Total number of facilities listed:

39

About

A-Z Index

Contact

WDNR BRRTS on the Web

BOTW Home >> Advanced Search >> Search Results

Remediation Activity Search Results

You searched for:

Columbia County

Activities w/Action Code 805

Cicensed Landfillor Historic Fill Sife

Sorted by Activity Number.

No Activities Found

Dissatisfied with your search results? Please check your search criteria, displayed above. BRRTS on the Web works best when you enter less detailed criteria. For example, if you enter 100 South Main Street and we've entered the address as 100 S Main St, your search won't find the correct facility, so try entering just Main. Narrow your search by selecting the county, municipality, activity type, etc. Check out Search Help for more information, including how we abbreviate. If you're still dissatisfied, help us improve our system. Simply use our BRRTS system feedback form and provide as much information as you can

Search Again

BRRTS data comes from various sources, both internal and external to DNR. There may be omissions and errors in the data and delays in updating new information. Please see the <u>BOTW disclaimers</u> page for more information.



dnr.wi.gov

The Official Internet site for the Wisconsin Department of Natural Resources

101 S. Webster Street . PO Box 7921 . Madison, Wisconsin 53707-7921 . 608.266.2621

Legal Notices and Disclaimers | Accessibility Notice | PDF Download Information Employment | Feedback | Sitemap

About

A-Z Index

Contact

WDNR BRRTS on the Web

BOTW Home >> Advanced Search >> Search Results

Remediation Activity Search Results

You searched for:

Activities W/Action Code 805 ~ Licensed Land Vill on Historic Fill Site

Sorted by Activity Number

No Activities Found

Dissatisfied with your search results? Please check your search criteria, displayed above. BRRTS on the Web works best when you enter less detailed criteria. For example, if you enter 100 South Main Street and we've entered the address as 100 S Main St, your search won't find the correct facility, so try entering just Main. Narrow your search by selecting the county, municipality, activity type, etc. Check out Search Help for more information, including how we abbreviate. If you're still dissatisfied, help us improve our system. Simply use our BRRTS system feedback form and provide as much information as you can

Search Again

BRRTS data comes from various sources, both internal and external to DNR. There may be omissions and errors in the data and delays in updating new information. Please see the <u>BOTW disclaimers page</u> for more information.



dnr.wi.gov

The Official Internet site for the Wisconsin Department of Natural Resources

101 S. Webster Street . PO Box 7921 . Madison, Wisconsin 53707-7921 . 608.266.2621

Legal Notices and Disclaimers | Accessibility Notice | PDF Download Information Employment | Feedback | Sitemap



APPENDIX I / WISCONSIN BROWNFIELD SITES





Site Search	The second secon					
			•			
Field:	Criteria:					
Site City	wisconsin dells			Search		
	(Do not use hypho	ens in Comr	nerce ID		,	
				:		
Please enter search criteria.						
				The Handal March - 1 to 11 The Handal		and MRATINE A COMMON AND AND AND AND AND AND AND AND AND AN

Commerce Number	Site Name	Site Address	Occ ID	Occurrence Name	Occ No
53965140319	Coca Cola Bottling Of La Crosse	919 Bowman Ave , Wisconsin Dells	<u>5400</u>	Coca Cola Bottling Of La Crosse	A
53965150625	Flying Lizard And Dungeon Of Horrors	325 Broadway, Wisconsin Dells	9633	Flying Lizard And Dungeon Of Horrors	A
53965150801	Amoco Station #15356	401 Broadway Ave, Wisconsin Dells	4428	Amoco Station #15356	A
53965155700	Soo Line Railroad Co	100 La Crosse St, Wisconsin Dells	6037	Soo Line Railroad Co	A
53965912494	Upham Woods	N194 County Rd N, Wisconsin Dells	10240	Upham Woods	A
53965970104	Greg Van Wie/Standrock Road Lot #3	Standrock Rd & Brdway , Wisconsin Dells	<u>5143</u>	Greg Van Wie/Standrock Road Lot #3	A
53965970411	Fitzgerald Property	911 Fitzgerald Rd , Wisconsin Dells	3117	Fitzgerald Property	A
53965972611	Inn Of The Dells Property	611 WI Dells Pky, Wisconsin Dells	<u>9542</u>	Inn Of The Dells Property	A
53965975920	Model Log Homes	1520 Wisconsin Dells Pkwy, Wisconsin Dells	3283	Model Log Homes	A

53965975990	Wisconsin Ducks Inc	1890 Wisconsin Dells Pkwy , Wisconsin Dells	1472	Wisconsin Ducks Inc	A
53965980182	Dells Concrete	Route 1, Wisconsin Dells	2152	Dells Concrete	A
53965999913	Balsmeider Distributing	State Hwy 13N, Wisconsin Dells	8223	Balsmeider Distributing	A
53965999934	T&R Properties/Dell's Oasis	E1034 Hwy 23, Wisconsin Dells	<u>5326</u>	T&R Properties/Dell's Oasis	A
53965999957	Crawford Oil Co Bulk Plant	Finnegan Ave, Wisconsin Dells	<u>8613</u>	Crawford Oil Co Bulk Plant	A
53965160202	Broadway Mobil	802 Broadway, Wisconsin Dells	<u>12026</u>	Broadway Mobil	A
53965184420	Wisconsin Dells High School	520 Race St, Wisconsin Dells	<u>12819</u>	Wisconsin Dells High School	A
53965976811	Uncle Dan's Shell	911 US Hwy 12, Wisconsin Dells	12889	Uncle Dan's Shell	Α
53965965710	Fred's Lower Dells Mobil	710 Trout Rd, Wisconsin Dells	12948	Fred's Lower Dells Mobil	A
53965840000	Riverview Maintenance Shop	300 Pioneer Dr, Wisconsin Dells	13264	Riverview Maintenance Shop	A
53965885216	Eves Country Store Inc	3716 Hwy 13, Wisconsin Dells	<u>14618</u>	Eves Country Store Inc	A
53965942556	Parkside Rentals	W14856 State Rd 16, Wisconsin Dells	15092	Parkside Rentals	A
53965888265	Wimmer's Coldwater Canyon Golf Course Maintenance	4065 River Rd, Wisconsin Dells	<u>15203</u>	Wimmer's Coldwater Canyon Golf Course Maintenance	Α
53965999999	Marks Power & Equipment	County Rd G & Golden Ave, Wisconsin Dells	<u>16026</u>	Marks Power & Equipment	Α
53965999910	Dick Reiter Chevrolet-Buick Inc	W15210 Hwy 16, Wisconsin Dells	5082	Dick Reiter Chevrolet-Buick Inc	A
53965999908	Riverview Boat Lines	708 Hwy 12, Wisconsin Dells	12688	Riverview Boat Lines	A
53965835555	Holiday Inn	655 N Frontage Rd , Wisconsin Dells	13542	Holiday Inn	A
53965150415	HH Bennett Foundation Property	215 Broadway , Wisconsin Dells	15347	HH Bennett Foundation Property	A
53965861419	Hanson Property	4019 County Rd G, Wisconsin Dells	<u>7698</u>	Hanson Property	A
53965910433	Olde Kilbourn Amusements	N633 US Hwy 12 & 16, Wisconsin Dells	10786	Olde Kilbourn Amusements	$\mathbf{A}_{\mathbf{a}}^{\mathbf{b}}$

53965999911	Kilbourn Agronomy Facility	W14211 State Rd 16, Wisconsin Dells	<u>17163</u>	Kilbourn Agronomy Facility	A
53965150526	Splish Splash Beach Store	326 Broadway , Wisconsin Dells	<u>17300</u>	Splish Splash Beach Store	A
53965999900	Kilbourn Coop Bulk Plant-Former	Finnegan Ave, Wisconsin Dells	18237	Kilbourn Coop Bulk Plant-Former	A
53965999901	Phillip Oil Co Former	Finnegan Ave, Wisconsin Dells	18294	Phillip Oil Co Former	A
53965071216	Loonery Arts & Crafts Mall	712-716 Oak St, Wisconsin Dells	6145	Loonery Arts & Crafts Mall	A
53965978264	Town Of Delton	E10064 Xanadu Rd , Wisconsin Dells	15025	Town Of Delton	A
53965900688	Easter Seals Camp Wawbeek	N9888 Highway 13, Wisconsin Dells	<u>19159</u>	Easter Seals Camp Wawbeek	A

APPENDIX J / WISCONSIN VOLUNTARY PARTY LIABILITY EXEMPTION SITES

About

A-Z Index

Contact

WDNR BRRTS on the Web

BOTW Home >> Basic Search >> Search Results

Remediation Activity Search Results

You searched for:

Municipality begins with WISCONSIN DELLS

Columbia County

Activity Type of VPLE

Sorted by Activity Number

No Activities Found

Dissatisfied with your search results? Please check your search criteria, displayed above. BRRTS on the Web works best when you enter less detailed criteria. For example, if you enter 100 South Main Street and we've entered the address as 100 S Main St, your search won't find the correct facility, so try entering just Main. Narrow your search by selecting the county, municipality, activity type, etc. Check out Search Help for more information, including how we abbreviate. If you're still dissatisfied, help us improve our system. Simply use our BRRTS system feedback form and provide as much information as you can

Search Again

BRRTS data comes from various sources, both internal and external to DNR. There may be omissions and errors in the data and delays in updating new information. Please see the BOTW disclaimers page for more information.



dnr.wi.gov

The Official Internet site for the Wisconsin Department of Natural Resources

101 S. Webster Street . PO Box 7921 . Madison, Wisconsin 53707-7921 . 608.266.2621

Legal Notices and Disclaimers | Accessibility Notice | PDF Download Information Employment | Feedback | Sitemap

About

A-Z Index

Contact

WDNR BRRTS on the Web

BOTW Home >> Basic Search >> Search Results

Remediation Activity Search Results

You searched for: Municipality begins with WISCONSIN DELLS Sauk County Activity Type of VPLE

Sorted by Activity Number

No Activities Found

Dissatisfied with your search results? Please check your search criteria, displayed above. BRRTS on the Web works best when you enter less detailed criteria. For example, if you enter 100 South Main Street and we've entered the address as 100 S Main St, your search won't find the correct facility, so try entering just Main. Narrow your search by selecting the county, municipality, activity type, etc. Check out Search Help for more information, including how we abbreviate. If you're still dissatisfied, help us improve our system. Simply use our BRRTS system feedback form and provide as much information as you can

Search Again

BRRTS data comes from various sources, both internal and external to DNR. There may be omissions and errors in the data and delays in updating new information. Please see the <u>BOTW disclaimers page</u> for more information.



dnr.wi.gov

The Official Internet site for the Wisconsin Department of Natural Resources

101 S. Webster Street . PO Box 7921 . Madison, Wisconsin 53707-7921 . 608.266.2621

Legal Notices and Disclaimers | Accessibility Notice | PDF Download Information Employment | Feedback | Sitemap

APPENDIX K/ WISCONSIN INSTITUTIONAL CONTROL SITES

About

A-Z Index

Contact

WDNR BRRTS on the Web

BOTW Home >> Advanced Search >> Search Results

Remediation Activity Search Results

You searched for: Columbia County ERP and LUST Activity Types Activities w/Action Code 56

Land Use Controls

Sorted by Activity Number

No Activities Found

Dissatisfied with your search results? Please check your search criteria, displayed above. BRRTS on the Web works best when you enter less detailed criteria. For example, if you enter 100 South Main Street and we've entered the address as 100 S Main St, your search won't find the correct facility, so try entering just Main. Narrow your search by selecting the county, municipality, activity type, etc. Check out Search Help for more information, including how we abbreviate. If you're still dissatisfied, help us improve our system. Simply use our BRRTS system feedback form and provide as much information as you can

Search Again

BRRTS data comes from various sources, both internal and external to DNR. There may be omissions and errors in the data and delays in updating new information. Please see the <u>BOTW disclaimers page</u> for more information.



dnr.wi.gov

The Official Internet site for the Wisconsin Department of Natural Resources

101 S. Webster Street . PO Box 7921 . Madison, Wisconsin 53707-7921 . 608.266.2621

Legal Notices and Disclaimers | Accessibility Notice | PDF Download Information Employment | Feedback | Sitemap

About

A-Z Index

Contact

WDNR BRRTS on the Web

BOTW Home >> Advanced Search >> Search Results

Remediation Activity Search Results

You searched for: Columbia County Activity Type of SPILL Activities w/Action Code 56

= Loud Use Controls

Sorted by Activity Number

No Activities Found

Dissatisfied with your search results? Please check your search criteria, displayed above. BRRTS on the Web works best when you enter less detailed criteria. For example, if you enter 100 South Main Street and we've entered the address as 100 S Main St, your search won't find the correct facility, so try entering just Main. Narrow your search by selecting the county, municipality, activity type, etc. Check out Search Help for more information, including how we abbreviate. If you're still dissatisfied, help us improve our system. Simply use our BRRTS system feedback form and provide as much information as you can

Search Again

BRRTS data comes from various sources, both internal and external to DNR. There may be omissions and errors in the data and delays in updating new information. Please see the <u>BOTW disclaimers page</u> for more information.



dnr.wi.gov

The Official Internet site for the Wisconsin Department of Natural Resources

101 S. Webster Street . PO Box 7921 . Madison, Wisconsin 53707-7921 . 608.266.2621

Legal Notices and Disclaimers | Accessibility Notice | PDF Download Information Employment | Feedback | Sitemap

About A-Z Index

Contact

WDNR BRRTS on the Web

BOTW Home >> Advanced Search >> Search Results

Remediation Activity Search Results

Sorted by Activity Number

No Activities Found

Dissatisfied with your search results? Please check your search criteria, displayed above. BRRTS on the Web works best when you enter less detailed criteria. For example, if you enter 100 South Main Street and we've entered the address as 100 S Main St, your search won't find the correct facility, so try entering just Main. Narrow your search by selecting the county, municipality, activity type, etc. Check out Search Help for more information, including how we abbreviate. If you're still dissatisfied, help us improve our system. Simply use our BRRTS system feedback form and provide as much information as you can

Search Again

BRRTS data comes from various sources, both internal and external to DNR. There may be omissions and errors in the data and delays in updating new information. Please see the <u>BOTW disclaimers page</u> for more information.



dnr.wi.gov

The Official Internet site for the Wisconsin Department of Natural Resources

101 S. Webster Street . PO Box 7921 . Madison, Wisconsin 53707-7921 . 608.266.2621

Legal Notices and Disclaimers | Accessibility Notice | PDF Download Information Employment | Feedback | Sitemap

Home About A-Z Index Contact

WDNR BRRTS on the Web

BOTW Home >> Advanced Search >> Search Results

Remediation Activity Search Results

You searched for:
Columbia County
Activity Type of General Property
Activities w/Action Code 56

a hand the Controls

Sorted by Activity Number

No Activities Found

Dissatisfied with your search results? Please check your search criteria, displayed above. BRRTS on the Web works best when you enter less detailed criteria. For example, if you enter 100 South Main Street and we've entered the address as 100 S Main St, your search won't find the correct facility, so try entering just Main. Narrow your search by selecting the county, municipality, activity type, etc. Check out Search Help for more information, including how we abbreviate. If you're still dissatisfied, help us improve our system. Simply use our BRRTS system feedback form and provide as much information as you can

Search Again

BRRTS data comes from various sources, both internal and external to DNR. There may be omissions and errors in the data and delays in updating new information. Please see the <u>BOTW disclaimers page</u> for more information.

WISCORSIN
DEPT. OF NATURAL RESOURCES

dnr.wi.gov

The Official Internet site for the Wisconsin Department of Natural Resources

101 S. Webster Street . PO Box 7921 . Madison, Wisconsin 53707-7921 . 608.266.2621

Legal Notices and Disclaimers | Accessibility Notice | PDF Download Information Employment | Feedback | Sitemap

APPENDIX L / USEPA NATIONAL PRIORITIES LIST - SUPERFUND



National Priorities List (NPL)

You are here: EPA Home Superfund Basic Site Query Results

National Priorities List (NPL) Basic Query

http://oaspub.epa.gov/oerrpage/basicqry Last updated on Friday, May 23rd, 2008.

Basic Site Query Results

Active Superfund Sites

On May 23, 2008 at 3:51:10 PM ET, you searched for the following Superfund criteria:

Region: 05 State: WI

County: columbia City: wisconsin dells

0 records found matching your criteria - [Disclaimer | Data Source]

To revise your query, click the "Back" button in your browser to return to the search options form.

This page was generated on May 23, 2008 at 3:51:10 PM ET



National Priorities List (NPL)

You are here: <u>EPA Home</u> <u>Superfund</u> <u>Site</u> Basic Site Query Results http://oaspub.epa.gov/oerrpage/basicqry Last updated on Friday, May 23rd, 2008.

National Priorities List (NPL) Basic Query

Basic Site Query Results

Active Superfund Sites

On May 23, 2008 at 3:52:37 PM ET, you searched for the following Superfund criteria:

Region: 05 State: WI County: sauk

County: Sauk City: wisconsin

City: wisconsin dells

0 records found matching your criteria - [Disclaimer | Data Source]

To revise your query, click the "Back" button in your browser to return to the search options form.

This page was generated on May 23, 2008 at 3:52:37 PM ET



National Priorities List (NPL)

http://oaspub.epa.gov/oerrpage/basicqry Last updated on Friday, May 23rd, 2008.

You are here: EPA Home Superfund
Basic Site Query Results

<u>Sites</u>

National Priorities List (NPL) Basic Query

Basic Site Query Results

Active Superfund Sites

On May 23, 2008 at 3:53:14 PM ET, you searched for the following Superfund criteria:

Region: 05 State: WI County: sauk

2 records found matching your criteria - [Disclaimer | Data Source]

Click on any of the checkmarks in the following table to view more information about each site, including the Site Listing Narrative, Site Progress Profile, ROD Information, and <u>Area Map</u> for NPL Sites.

If you would like to revise your query, click the "Back" button in your browser to return to the search options form.

State	City	Site Name	NPL Status	Site Listing Narrative	Site Progress Profile	ROD Info	Area Map
WI	BARABOO	US ARMY BADGER ARMY AMMO PLT	Non-NPL	- -	-	-	-
WI	EXCELSIOR	SAUK COUNTY LANDFILL	Final	~	~	~	•

No

Νč

This page was generated on May 23, 2008 at 3:53:14 PM ET

APPENDIX M / USEPA FRS SITE LIST

__type=all&all_programs=YES&sysname=&page_no=1&output_sql_switch=TRUE&report=1&database_type=FII Last updated on Friday, May 23rd, 2008.

Facility Registry System (FRS)

You are here: EPA Home Envirofacts FRS Query Results



Query Results

Report Re

FRS

City Name: wisconsin dells County Name: columbia State Abbreviation: WI EPA Region Code: 05

Program Categories: Chemical Release Programs, Chemical Storage Programs, Ground Water Programs, Hazardous Waste Programs, Remediation And Redevelopment Programs, Solid Waste Programs, Underground Storage Tank Programs, Waste Water Programs

Note: Click on the underlined FACILITY NAME to view a detailed facility information report for the Facility Site.

Go To Bottom Of The Page

List of National System Records

FACILITY NAME	LOCATION ADDRESS	CITY NAME	COUNTY NAME	STATE	ZIP CODE
ADAMS COUNTY HIGHWAY COMM	3275 HIGHWAY 13	WISCONSIN DELLS	COLUMBIA	WI	53965
ALLIANT ENERGY WP&L	1 FINNEGAN AVE	WISCONSIN DELLS	COLUMBIA	WI	53965
BIG JOE MFG CO	E10786 COMMERCIAL AVE	WISCONSIN DELLS	COLUMBIA	WI	539650470
BLUE HILLS PRINTING INK	805 BUSINESS PARK RD	WISCONSIN DELLS	COLUMBIA	WI	53965
CHULA VISTA CHEESE	420 STATE HIGHWAY 13	WISCONSIN DELLS	COLUMBIA	WI	53965
CITY OF WISCONSIN DELLS - OLD RR PROP	50 YDS SOUTH OF 600 FINNEGAN	WISCONSIN DELLS	COLUMBIA	WI	53965
DEA DRUG LAB CLEANUP - WIS DELLS PD	729 RACE ST	WISCONSIN DELLS	COLUMBIA	WI	53965
DELLS BOAT COMPANY INC	50 W ILLINOIS AVE	WISCONSIN DELLS	COLUMBIA	WI	53965
DICK REITER CHEV BUICK GEO INC	HWY 16& VINE ST	WISCONSIN DELLS	COLUMBIA	WI	53965
EVES COUNTRY STORE	3716 HWY 13	WISCONSIN DELLS	COLUMBIA	WI	539658852
HWY 13 AUTO AND TRUCK SALVAGE	HWY 13 N	WISCONSIN DELLS	COLUMBIA	WI	53965
<u>KIBOURN</u> AMUSEMENTS	633 HIGHWAY 12	WISCONSIN DELLS	COLUMBIA	WI	53965
KILBOURN ACADEMY	520 RACE ST	WISCONSIN DELLS	COLUMBIA	WI	53965

LARK AUTO	E10704A PIONEER	WISCONSIN	COLUMBIA	WI	53965
MUNROE AVENUE	DR	DELLS WISCONSIN			
MOBIL	532 MUNROE AVE	DELLS	COLUMBIA	WI	53965
POLYNESIAN HOTEL	857 N FRONTAGE RD	WISCONSIN DELLS	COLUMBIA	WI	53965
SAINT CECILIA SCHOOL		WISCONSIN DELLS NORTH	COLUMBIA	WI	
SHEPARD AUTO BODY	733 STH 12	WISCONSIN DELLS	COLUMBIA	WI	53965
SHOWTIME PICTURES	1890 WISCONSIN DELLS PKWY	WISCONSIN DELLS	COLUMBIA	WI	53965
SPRING HILL EL	300 VINE ST	WISCONSIN DELLS	COLUMBIA	WI	53965
SPRING HILL MID	300 VINE ST	WISCONSIN DELLS	COLUMBIA	WI	53965
WI DELLS VORTAC	TOWNSHIP ROAD	WISCONSIN DELLS	COLUMBIA	WI	53965
WI DELLS WASTEWATER TREATMENT PLT	880 S BOWMAN RD	WISCONSIN DELLS	COLUMBIA	WI	53965
WI DNR WISCONSIN DELLS RANGER STATION	1242 RIVER RD	WISCONSIN DELLS	COLUMBIA	WI	53965
WI DOT BRIDGE B11-1-B11-104	STH 13 AND 16 23 OVER WISC RVR	WISCONSIN DELLS	COLUMBIA	WI	53965
WI DOT BRIDGE B29-19	I90 94 BRIDGE OVER 500 LINE	WISCONSIN DELLS	COLUMBIA	WI	53965
WI DOT BRIDGE B56-11-1	HWY 13 OVER WIS RIVER AT COLUM	WISCONSIN DELLS	COLUMBIA	WI	53965
WI DOT BRIDGE B56-39/40	IH90/94 OVER STH 13	WISCONSIN DELLS	COLUMBIA	WI	53965
WIDOT BRIDGE B-29-18 & 19	I90/94 E & W BND OVER CPRR	WISCONSIN DELLS	COLUMBIA	WI	53965
WIDOT BRIDGE B-29-20	63RD ST OVER 190/94	WISCONSIN DELLS	COLUMBIA	WI	53965
WIDOT BRIDGE B5639	INTERSTATE 90 AND 94 19MI E OF	WISCONSIN DELLS	COLUMBIA	Wİ	53965
WISCONSIN DELLS HIGH SCHOOL	520 RACE STREET	WISCONSIN DELLS	COLUMBIA	WI	53965
WISCONSIN DELLS HIGH SCHOOL		WISCONSIN DELLS SOUTH	COLUMBIA	WI	
WISCONSIN DELLS SCHOOL DIST	400 WASHINGTON AVE	WISCONSIN DELLS	COLUMBIA	WI	53965
WISCONSIN SANITATION AND PEST CONTROL	RT 3 BOX 104	WISCONSIN DELLS	COLUMBIA	WI	53965

Go To Top Of The Page

Total Number of Facilities Displayed: 35

:h_type=a|l&all_programs=YES&sysname=&page_no=1&output_sql_switch=TRUE&report=1&database_type=FII Last updated on Friday, May 23rd, 2008.

Facility Registry System (FRS)

You are here: <u>EPA Home</u> <u>Envirofacts</u> <u>FRS</u> Query Results



Query Results



RS.

City Name: wisconsin dells County Name: columbia State Abbreviation: WI EPA Region Code: 05.

Interest Types: Asbestos Abatement Program, Brownfields Property, Brownfields Site, Cesqg, Compliance Activity, Enforcement/Compliance Activity, Environmental Cleanup Study Area, Ground Water Program, Hazardous Waste Program, Leaking Storage Tank, Lqg, Material Recycling, Npdes Major, Npdes Non-Major, Npdes Permit, Npdes Pretreatment Program, Npdes Stormwater Permit, Onsite Wastewater Treatment, Refuse Disposal, Release Assessment, Residual Waste, Sqg, Superfund, Surface Water Site, Targeted Brownfields Assessment, Tsd, Underground Storage Tank Program, Used Oil Program, Voluntary Clean Up Program

Note: Click on the underlined FACILITY NAME to view a detailed facility information report for the Facility Site.

Go To Bottom Of The Page

List of National System Records

FACILITY NAME	LOCATION ADDRESS	CITY NAME	COUNTY NAME	STATE	ZIP CODE
ADAMS COUNTY HIGHWAY COMM	3275 HIGHWAY 13	WISCONSIN DELLS	COLUMBIA	WI	53965
ALLIANT ENERGY WP&L	1 FINNEGAN AVE	WISCONSIN DELLS	COLUMBIA	WI	53965
BIG JOE MFG CO	E10786 COMMERCIAL AVE	WISCONSIN DELLS	COLUMBIA	WI	539650470
BLUE HILLS PRINTING INK	805 BUSINESS PARK RD	WISCONSIN DELLS	COLUMBIA	WI	53965
CHULA VISTA CHEESE	420 STATE HIGHWAY 13	WISCONSIN DELLS	COLUMBIA	·WI	53965
DEA DRUG LAB CLEANUP - WIS DELLS PD	729 RACE ST	WISCONSIN DELLS	COLUMBIA	WI	53965
DELLS BOAT COMPANY INC	50 W ILLINOIS AVE	WISCONSIN DELLS	COLUMBIA	WI	53965
DICK REITER CHEV BUICK GEO INC	HWY 16& VINE ST	WISCONSIN DELLS	COLUMBIA	WI	53965
HWY 13 AUTO AND TRUCK SALVAGE	HWY 13 N	WISCONSIN DELLS	COLUMBIA	WI	53965
KIBOURN AMUSEMENTS	633 HIGHWAY 12	WISCONSIN DELLS	COLUMBIA	WI	53965
LARK AUTO	E10704A PIONEER DR	WISCONSIN DELLS	COLUMBIA	WI	53965
MUNROE AVENUE MOBIL	532 MUNROE AVE	WISCONSIN DELLS	COLUMBIA	WI	53965
POLYNESIAN HOTEL	857 N FRONTAGE RD	WISCONSIN DELLS	COLUMBIA	WI	53965
SD OF WISCONSIN DELLS	811 COUNTY TRUNK H	WISCONSIN DELLS	COLUMBIA	WI	53965
SHEPARD AUTO BODY	733 STH 12	WISCONSIN DELLS	COLUMBIA	WI	53965
SHOWTIME PICTURES	1890 WISCONSIN DELLS PKWY	WISCONSIN DELLS	COLUMBIA	WI	53965
WI DELLS VORTAC	TOWNSHIP ROAD	WISCONSIN DELLS	COLUMBIA	WI	53965
WI DELLS WASTEWATER TREATMENT PLT	880 S BOWMAN RD	WISCONSIN DELLS	COLUMBIA	WI	53965
WI DNR WISCONSIN DELLS RANGER STATION	1242 RIVER RD	WISCONSIN DELLS	COLUMBIA	WI	53965
WIDOT BRIDGE B-29-18 & 19	I90/94 E & W BND OVER CPRR	WISCONSIN DELLS	COLUMBIA	WI	53965
WIDOT BRIDGE B-29-20	63RD ST OVER 190/94	WISCONSIN DELLS	COLUMBIA	WI	53965
WISCONSIN DELLS MUNICIPAL UTILITY	300 LACROSSE ST	WISCONSIN DELLS	COLUMBIA	WI	53965
WISCONSIN DELLS SCHOOL DIST	400 WASHINGTON AVE	WISCONSIN DELLS	COLUMBIA	WI	53965

Go To Top Of The Page

Total Number of Facilities Displayed: 24

:h_type=all&all_programs=YES&sysname=&page_no=1&output_sql_switch=TRUE&report=1&database_type=FII Last updated on Friday, May 23rd, 2008.

Facility Registry System (FRS)

You are here: EPA Home Envirofacts Query Results



Query Results

City Name: wisconsin dells County Name: columbia **State Abbreviation:** WI EPA Region Code: 05

Interest Types: Unspecified Universe

Note: Click on the underlined FACILITY NAME to view a detailed facility information report for

the Facility Site.

Go To Bottom Of The Page

List of National System Records

List of National System Records						
FACILITY NAME	LOCATION ADDRESS	CITY NAME	COUNTY NAME	STATE	ZIP CODE	
ALLIANT ENERGY WP&L	1 FINNEGAN AVE	WISCONSIN DELLS	COLUMBIA	WI	53965	
CITY OF WISCONSIN DELLS - OLD RR PROP	50 YDS SOUTH OF 600 FINNEGAN	WISCONSIN DELLS	COLUMBIA	WI	53965	
EVES COUNTRY STORE	3716 HWY 13	WISCONSIN DELLS	COLUMBIA	WI	539658852	
KILBOURN ACADEMY	520 RACE ST	WISCONSIN DELLS	COLUMBIA	WI	53965	
LARK AUTO .	E10704A PIONEER DR	WISCONSIN DELLS	COLUMBIA	WI	53965	
SAINT CECILIA SCHOOL		WISCONSIN DELLS NORTH	COLUMBIA	WI		
SHOWTIME PICTURES	1890 WISCONSIN DELLS PKWY	WISCONSIN DELLS	COLUMBIA	WI	53965	
SPRING HILL EL	300 VINE ST	WISCONSIN DELLS	COLUMBIA	WI	53965	
SPRING HILL MID	300 VINE ST	WISCONSIN DELLS	COLUMBIA	WI	53965	
WI DELLS WASTEWATER TREATMENT PLT	880 S BOWMAN RD	WISCONSIN DELLS	COLUMBIA	WI	53965	
WI DNR WISCONSIN DELLS RANGER STATION	1242 RIVER RD	WISCONSIN DELLS	COLUMBIA	WI	53965	
WI DOT BRIDGE B11-1-B11-104	STH 13 AND 16 23 OVER WISC RVR	WISCONSIN DELLS	COLUMBIA	WI	53965	
WI DOT BRIDGE B29-19	I90 94 BRIDGE OVER 500 LINE	WISCONSIN DELLS	COLUMBIA	WI	53965	
WI DOT BRIDGE B56-11-1	HWY 13 OVER WIS RIVER AT COLUM	WISCONSIN DELLS	COLUMBIA	WI	53965	
WI DOT BRIDGE B56-39/40	IH90/94 OVER STH 13	WISCONSIN DELLS	COLUMBIA	WI	53965	
WIDOT BRIDGE B-29-18 & 19	I90/94 E & W BND OVER CPRR	WISCONSIN DELLS	COLUMBIA	WI	53965	
WIDOT BRIDGE B-29-20	63RD ST OVER 190/94	WISCONSIN DELLS	COLUMBIA	WI	53965	
WIDOT BRIDGE B5639	INTERSTATE 90 AND 94 19MI E OF	WISCONSIN DELLS	COLUMBIA	WI	53965	
WISCONSIN DELLS HIGH SCHOOL	520 RACE STREET	WISCONSIN DELLS	COLUMBIA	WI	53965	
WISCONSIN DELLS HIGH SCHOOL		WISCONSIN DELLS SOUTH	COLUMBIA	WI	·	
WISCONSIN SANITATION AND PEST CONTROL	RT 3 BOX 104	WISCONSIN DELLS	COLUMBIA	WI	53965	

Go To Top Of The Page

Total Number of Facilities Displayed: 21

APPENDIX N / USEPA CERCLIS SITE LIST



Site Documents

Data Element Dictionary (DED)

Order Superfund Products

U.S. ENVIRONMENTAL PROTECTION AGENCY

Superfund Information Systems

Recent Additions | Contact Us | Print Version Search:

ल

<u>EPA Home > Superfund > Sites > Superfund Information Systems > Search Superfund Site Information > Search Results</u>

Superfund Site Information

Search Results

Search Criteria:

Active vs. Archived:

Active What are active and archived sites?

City:

WISCONSIN DELLS

County:

COLUMBIA

State(s):

Wisconsin 05

Region(s):

Found 0 site(s) that match your search criteria listed above.

To conduct another search, return to the <u>Search Superfund Site Information</u> page or request a <u>Customized SIS Report</u>.

DISCLAIMER: Be advised that the data contained in these profiles are intended solely for informational purposes use by employees of the U.S. Environmental Protection Agency for management of the Superfund program. They are not intended for use in calculating Cost Recovery Statutes of Limitations and cannot be relied upon to create any rights, substantive or procedural, enforceable by any party in litigation with the United States. EPA reserves the right to change these data at any time without public notice.

OSWER Home | Superfund Home

EPA Home | Privacy and Security Notice | Contact Us

URL: http://cfpub2.epa.gov/supercpad/cursites/srchrslt.cfm
This page design was last updated on Tuesday, October 16, 2007
Content is dynamically generated by ColdFusion



Site Documents

Data Element
Dictionary (DED)

Order Superfund Products

U.S. ENVIRONMENTAL PROTECTION AGENCY

Superfund Information Systems

Recent Additions | Contact Us | Print Version

Search:

e(*

<u>EPA Home > Superfund > Sites > Superfund Information Systems > Search Superfund Site Information > Search Results</u>

Superfund Site Information

Search Results

Search Criteria:

Active vs. Archived:

Archived What are active and archived sites?

City:

WISCONSIN DELLS

County:

COLUMBIA

State(s):

Wisconsin

Region(s):

ound **0** site(s) that match your search criteria listed above.

To conduct another search, return to the <u>Search Superfund Site Information</u> page or request a <u>Customized SIS Report</u>.

DISCLAIMER: Be advised that the data contained in these profiles are intended solely for informational purposes use by employees of the U.S. Environmental Protection Agency for management of the Superfund program. They are not intended for use in calculating Cost Recovery Statutes of Limitations and cannot be relied upon to create any rights, substantive or procedural, enforceable by any party in litigation with the United States. EPA reserves the right to change these data at any time without public notice.

OSWER Home | Superfund Home

EPA Home | Privacy and Security Notice | Contact Us

URL: http://cfpub2.epa.gov/supercpad/cursites/srchrslt.cfm
This page design was last updated on Tuesday, October 16, 2007
Content is dynamically generated by ColdFusion



Site Documents

Data Element
Dictionary (DED)

Order Superfund Products

U.S. ENVIRONMENTAL PROTECTION AGENCY

Superfund Information Systems

Recent Additions | Contact Us | Print Version

Search:

EPA Home > Superfund > Sites > Superfund Information Systems > Search Superfund Site Information >

Superfund Site Information

Search Results

Search Criteria:

Search Results

Active vs. Archived:

Active What are active and archived sites?

City:

WISCONSIN DELLS

County:

SAUK

State(s):

Wisconsin

Region(s):

05

Found **0** site(s) that match your search criteria listed above.

To conduct another search, return to the Search Superfund Site Information page or request a Customized SIS Report.

DISCLAIMER: Be advised that the data contained in these profiles are intended solely for informational purposes use by employees of the U.S. Environmental Protection Agency for management of the Superfund program. They are not intended for use in calculating Cost Recovery Statutes of Limitations and cannot be relied upon to create any rights, substantive or procedural, enforceable by any party in litigation with the United States. EPA reserves the right to change these data at any time without public notice.

OSWER Home | Superfund Home

EPA Home | Privacy and Security Notice | Contact Us

URL: http://cfpub2.epa.gov/supercpad/cursites/srchrslt.cfm
This page design was last updated on Friday, January 11, 2008
Content is dynamically generated by ColdFusion



Site Documents

Data Element Dictionary (DED)

Order Superfund Products

U.S. ENVIRONMENTAL PROTECTION AGENCY

Superfund Information Systems

Recent Additions | Contact Us | Print Version Search:

ल

<u>EPA Home</u> > <u>Superfund</u> > <u>Sites</u> > <u>Superfund Information Systems</u> > <u>Search Superfund Site Information</u> > Search Results

Superfund Site Information

Search Results

Search Criteria:

Active vs. Archived:

Archived What are active and archived sites?

City:

WISCONSIN DELLS

County:

<u>SAUK</u>

State(s):

Wisconsin

Region(s):

05

Found **0** site(s) that match your search criteria listed above.

To conduct another search, return to the <u>Search Superfund Site Information</u> page or request a <u>Customized SIS Report</u>.

DISCLAIMER: Be advised that the data contained in these profiles are intended solely for informational purposes use by employees of the U.S. Environmental Protection Agency for management of the Superfund program. They are not intended for use in calculating Cost Recovery Statutes of Limitations and cannot be relied upon to create any rights, substantive or procedural, enforceable by any party in litigation with the United States. EPA reserves the right to change these data at any time without public notice.

OSWER Home | Superfund Home

EPA Home | Privacy and Security Notice | Contact Us

URL: http://cfpub2.epa.gov/supercpad/cursites/srchrslt.cfm
This page design was last updated on Tuesday, October 16, 2007
Content is dynamically generated by ColdFusion

Phase I Environmental Site Assessment – August, 2008 City of Wisconsin Dells Former Nemitz Laundry and Dry Cleaning Property

APPENDIX O / USEPA RCRA GENERATORS LIST

:0&procname=&program_search=1&report=1&page_no=1&output_sql_switch=TRUE&database_type=RCRAINFO Last updated on Friday, May 23rd, 2008.

Resource Conservation and Recovery Act (RCRAInfo)

You are here: <u>EPA Home</u> <u>Envirofacts</u> <u>RCRAInfo</u> Query Results



Query Results



Data Disclaimer

Consolidated facility information (from multiple EPA systems) was searched to select facilities

City Name: wisconsin dells County Name: columbia State Abbreviation: wi EPA Region Code: 05 Handler Type: LQG

Results are based on data extracted on JUN-08-2006

Total Number of Facilities Displayed: 0

:0&procname=&program_search=1&report=1&page_no=1&output_sql_switch=TRUE&database_type=RCRAINFO Last updated on Friday, May 23rd, 2008.

Resource Conservation and Recovery Act (RCRAInfo)

You are here: EPA Home Envirofacts RCRAInfo Query Results



Query Results



Data Disclaimer ...

Consolidated facility information (from multiple EPA systems) was searched to select facilities

City Name: wisconsin dells County Name: columbia State Abbreviation: wi

EPA Region Code: 05

Handler Type: SQG

Results are based on data extracted on JUN-08-2006

Note: Click on the underlined CORPORATE LINK value for links to that company's

environmental web pages.

Click on the underlined MAPPING INFO value to obtain mapping information for the facility.

Go To Bottom Of The Page

HANDLER NAME: BIG JOE MFG CO

HANDLER ID:

WID006112569

STREET:

CORPORATE LINK:

E10786 COMMERCIAL AVE FACILITY INFORMATION: View Facility Information No

CITY:

WISCONSIN DELLS

COLUMBIA

STATE:

WI

COUNTY:

ZIP CODE:

539650470

MAPPING INFO:

MAP

EPA REGION:

CONTACT INFORMATION

NAME	STREET	CITY	STATE	ZIP CODE	PHONE	TYPE OF CONTACT
ROBERT HARTMAN	7225 N KOSTNER AVE	CHICAGO	IL	60646	6082531421	Public

No NAICS Codes are available for the facility listed above.

HANDLER NAME: BLUE HILLS PRINTING INK HANDLER ID:

WIR000103077

STREET:

805 BUSINESS PARK RD

FACILITY INFORMATION: View Facility Information

CITY: STATE: WISCONSIN DELLS

CORPORATE LINK:

COLUMBIA

No

WI

COUNTY:

ZIP CODE:

53965

MAPPING INFO:

MAP

EPA REGION:

5

CONTACT INFORMATION

NAME	STREET	CITY	STATE	ZIP CODE	PHONE	TYPE OF CONTACT
MICHAEL GARRISON	PO BOX 90	WISCONSIN DELLS	WI	53965	6082546350	Public

No NAICS Codes are available for the facility listed above.

HANDLER NAME: MUNROE AVENUE MOBIL HANDLER ID:

WIR000036228

STREET:

532 MUNROE AVE

FACILITY INFORMATION: View Facility Information

CITY:

WISCONSIN DELLS

CORPORATE LINK:

No **COLUMBIA**

STATE: ZIP CODE: WI 53965 COUNTY: MAPPING INFO:

MAP

EPA REGION:

5

CONTACT INFORMATION

NAME	STREET	CITY	STATE	ZIP CODE	PHONE	TYPE OF CONTACT
RANDY SCOTT	PO BOX 755	LAKE DELTON	WI	53940	6082542555	Public

No NAICS Codes are available for the facility listed above.

HANDLER NAME: POLYNESIAN HOTEL HANDLER ID:

WIR000039610

STREET:

WISCONSIN DELLS CORPORATE LINK:

857 N FRONTAGE RD FACILITY INFORMATION: View Facility Information No

CITY: STATE:

WI

COUNTY:

COLUMBIA

ZIP CODE:

53965

MAPPING INFO:

MAP

EPA REGION:

CONTACT INFORMATION

NAME	STREET	CITY	STATE	ZIP CODE	PHONE	TYPE OF CONTACT
STANLEY ANDERSON	PO BOX 570	WISCONSIN DELLS	WI	53965	6082542883	Public

No NAICS Codes are available for the facility listed above.

HANDLER

WI DNR WISCONSIN DELLS

NAME:

RANGER STATION

HANDLER ID:

WID988578902

STREET:

1242 RIVER RD

FACILITY INFORMATION: View Facility Information

CITY:

WISCONSIN DELLS

CORPORATE LINK:

No

STATE:

WI

COUNTY:

COLUMBIA

ZIP CODE:

53965

MAPPING INFO:

MAP

EPA REGION: 5

CONTACT INFORMATION

NAME	STREET	CITY	STATE	ZIP CODE	PHONE	TYPE OF CONTACT
ROBERT OXNEM		WISCONSIN DELLS	WI	53965	6082544451	Public

No NAICS Codes are available for the facility listed above.

HANDLER

WISCONSIN DELLS SCHOOL

HANDLER ID:

WID093019040

NAME: STREET:

400 WASHINGTON AVE

FACILITY INFORMATION: View Facility

CITY:

WISCONSIN DELLS

CORPORATE LINK:

Information

STATE:

COLUMBIA

No

WI

DIST

COUNTY:

ZIP CODE:

53965

MAPPING INFO:

MAP

EPA REGION:

CONTACT INFORMATION

NAME	STREET	CITY	STATE	ZIP CODE	PHONE	TYPE OF CONTACT
DOUG FISK	811 HWY H	WISCONSIN DELLS	WI	53965	6082533761	Public

No NAICS Codes are available for the facility listed above.

Go To Top Of The Page

Total Number of Facilities Displayed: 6

:0&procname=&program_search=1&report=1&page_no=1&output_sql_switch=TRUE&database_type=RCRAINFO Last updated on Friday, May 23rd, 2008.

Resource Conservation and Recovery Act (RCRAInfo)

You are here: EPA Home Envirofacts RCRAInfo Query Results



Query Results



, Data Disclaimer .

Consolidated facility information (from multiple EPA systems) was searched to select facilities

City Name: wisconsin dells County Name: columbia State Abbreviation: wi

EPA Region Code: 05

Handler Type: CEG

- Conditionally Execust Generalor - 11 He tel

Results are based on data extracted on JUN-08-2006

Note: Click on the underlined CORPORATE LINK value for links to that company's

environmental web pages.

Click on the underlined MAPPING INFO value to obtain mapping information for the facility.

Go To Bottom Of The Page

HANDLER NAME:

ADAMS COUNTY HIGHWAY COMM

HANDLER ID:

WID988580213

STREET:

3275 HIGHWAY 13

FACILITY INFORMATION: View Facility

CITY:

WISCONSIN DELLS

CORPORATE LINK:

Information No

STATE:

WI

COUNTY:

COLUMBIA

ZIP CODE:

53965

MAPPING INFO:

MAP

EPA REGION:

5

CONTACT INFORMATION

NAME	STREET	CITY	STATE	ZIP CODE	PHONE	TYPE OF CONTACT
COON MARSHALL	PO BOX 150	FRIENDSHIP	WI	53934	6083944255	Public

No NAICS Codes are available for the facility listed above.

HANDLER NAME: ALLIANT ENERGY WP&L HANDLER ID:

WID981950728

STREET:

1 FINNEGAN AVE

FACILITY INFORMATION: View Facility Information

CITY:

WISCONSIN DELLS

CORPORATE LINK:

No

STATE:

WI

COUNTY:

COLUMBIA

ZIP CODE:

53965

MAPPING INFO:

MAP

EPA REGION:

5

CONTACT INFORMATION

NAME	STREET	CITY	STATE	ZIP CODE	PHONE	TYPE OF CONTACT
PERRY ROLLA	BOX 205	WISCONSIN DELLS	WI	53965	6082531141	Public

No NAICS Codes are available for the facility listed above.

HANDLER

DEA DRUG LAB CLEANUP - WIS

HANDLER ID:

WIR000114439

NAME:

DELLS PD

729 RACE ST

FACILITY INFORMATION:

View Facility Information

STREET: CITY:

WISCONSIN DELLS

CORPORATE LINK:

No

STATE:

WI

COUNTY:

COLUMBIA

ZIP CODE:

53965

MAPPING INFO:

MAP

EDA DECIONA

EPA REGION: 5

Contact Information

There is no Core, Notification or BRS contact information available for this handler

No NAICS Codes are available for the facility listed above.

HANDLER NAME:

DELLS BOAT COMPANY

HANDLER ID:

WIR000020487

INC

W1R000020407

STREET:

50 W ILLINOIS AVE

FACILITY INFORMATION:

View Facility Information

CITY:

WISCONSIN DELLS

CORPORATE LINK:

No

STATE:

WI

COUNTY:

COLUMBIA

ZIP CODE:

53965

MAPPING INFO:

MAP

EPA REGION:

5

CONTACT INFORMATION

NAME	STREET	CITY	STATE	ZIP CODE	PHONE	TYPE OF CONTACT
MIKE BAUMGARTNER	50 W ILLINOIS AVE	WISCONSIN DELLS	WI	53960	6082548555	Public

No NAICS Codes are available for the facility listed above.

HANDLER NAME:

DICK REITER CHEV BUICK GEO HANDLER ID:

WID988618351

STREET:

HWY 16& VINE ST

FACILITY INFORMATION: View Facility Information

CITY:

WISCONSIN DELLS

CORPORATE LINK:

No

STATE:

WI

COUNTY:

COLUMBIA

ZIP CODE:

53965

MAPPING INFO:

MAP

EPA REGION: 5

Contact Information

There is no Core, Notification or BRS contact information available for this handler

No NAICS Codes are available for the facility listed above.

HANDLER NAME:

HWY 13 AUTO AND TRUCK

HANDLER ID:

WID154197875

SALVAGE HWY 13 N

FACILITY INFORMATION: View Facility

STREET:

WISCONSIN DELLS

CORPORATE LINK:

Information

CITY: STATE:

WI

COUNTY:

COLUMBIA

No

ZIP CODE:

53965

MAPPING INFO:

MAP

EPA REGION: 5

CONTACT INFORMATION

NAME	STREET	CITY	STATE	ZIP CODE	PHONE	TYPE OF CONTACT
GORDON BECKER	HWY 13 N	WISCONSIN DELLS	WI	53965	6082213999	Public

No NAICS Codes are available for the facility listed above.

HANDLER NAME: KIBOURN AMUSEMENTS HANDLER ID:

WIR000024331

STREET:

633 HIGHWAY 12

FACILITY INFORMATION: View Facility Information

CITY:

WISCONSIN DELLS

CORPORATE LINK:

No

STATE:

WI

COUNTY:

COLUMBIA

ZIP CODE:

53965

MAPPING INFO:

MAP

EPA REGION:

5

CONTACT INFORMATION

NAME	STREET	CITY	STATE	ZIP CODE	PHONE	TYPE OF CONTACT
JOHN TOLLAKSEN		WISCONSIN DELLS	WI	53965	6082542127	Public

No NAICS Codes are available for the facility listed above.

HANDLER NAME: LARK AUTO

HANDLER ID:

WIR000042002

STREET:

E10704A PIONEER DR FACILITY INFORMATION: View Facility Information

CORPORATE LINK:

No

CITY: STATE: WISCONSIN DELLS

COUNTY:

COLUMBIA

ZIP CODE:

WI 53965

MAPPING INFO:

MAP

EPA REGION:

CONTACT INFORMATION

NAME	STREET	<u>CITY</u>	STATE	ZIP CODE	PHONE	TYPE OF CONTACT
TODD GREGERSON	N9128 CTH O	WISCONSIN DELLS	WI	53965	6082542922	Public

No NAICS Codes are available for the facility listed above.

HANDLER NAME: SHEPARD AUTO BODY HANDLER ID:

WIR000035147

STREET:

733 STH 12

FACILITY INFORMATION: View Facility Information

CITY:

WISCONSIN DELLS

CORPORATE LINK:

No

STATE:

WI

COUNTY:

COLUMBIA

ZIP CODE:

53965

MAPPING INFO:

MAP

EPA REGION:

5

CONTACT INFORMATION

NAME	STREET	CITY	STATE	ZIP CODE	PHONE	TYPE OF CONTACT
MIKE SHEPARD	733 STH 12	WISCONSIN DELLS	WI	53965	6082548657	Public

No NAICS Codes are available for the facility listed above.

HANDLER NAME: WI DELLS VORTAC HANDLER ID:

WI0000086116

STREET:

TOWNSHIP ROAD

FACILITY INFORMATION: View Facility Information

CITY:

WISCONSIN DELLS CORPORATE LINK:

STATE: ZIP CODE: WI

53965

COUNTY:

COLUMBIA

MAPPING INFO:

MAP

EPA REGION: 5

CONTACT INFORMATION

NAME	STREET	CITY	STATE	ZIP CODE	PHONE	TYPE OF CONTACT
STANFORD SWALLOW	2021 AIRPORT DR	GREEN BAY	· WI	54313	4144315800	Public

No NAICS Codes are available for the facility listed above.

HANDLER

WI DELLS WASTEWATER

HANDLER ID:

WIR000024315

NAME: STREET:

880 S BOWMAN RD

TREATMENT PLT

FACILITY **INFORMATION:** View Facility

CITY:

WISCONSIN DELLS

CORPORATE LINK:

Information

STATE:

WI

COUNTY:

COLUMBIA

No

ZIP CODE:

53965

MAPPING INFO:

MAP

EPA REGION: 5

CONTACT INFORMATION

NAME	STREET	CITY	STATE	ZIP CODE	PHONE	TYPE OF CONTACT
LES GRANT	PO BOX 87	LAKE DELTON	WI	53940	6082539268	Public

No NAICS Codes are available for the facility listed above.

Go To Top Of The Page

Total Number of Facilities Displayed: 11

APPENDIX P / USEPA RCRA TREATMENT, STORAGE OR DISPOSAL (TSD) FACILITIES

:0&procname=&program_search=1&report=1&page_no=1&output_sql_switch=TRUE&database_type=RCRAINFO Last updated on Friday, May 23rd, 2008.

Resource Conservation and Recovery Act (RCRAInfo)

You are here: EPA Home Envirofacts RCRAInfo Query Results



Query Results



Data Disclaimer

Consolidated facility information (from multiple EPA systems) was searched to select facilities

City Name: wisconsin dells County Name: columbia State Abbreviation: wi EPA Region Code: 05

Handler Type: FULL_ENFORCEMENT - RCRA TSD Facilities

Results are based on data extracted on JUN-08-2006

Total Number of Facilities Displayed: 0

:0&procname=&program_search=1&report=1&page_no=1&output_sql_switch=TRUE&database_type=RCRAINFO Last updated on Friday, May 23rd, 2008.

Resource Conservation and Recovery Act (RCRAInfo)

You are here: EPA Home Envirofacts RCRAInfo Query Results



Query Results



Data Disclaimer

Consolidated facility information (from multiple EPA systems) was searched to select facilities

City Name: wisconsin dells

County Name: sauk
State Abbreviation: wi
EPA Region Code: 05

Handler Type: FULL_ENFORCEMENT - RCRA TSD Facilities

Results are based on data extracted on JUN-08-2006

Total Number of Facilities Displayed: 0

APPENDIX Q / ENVIRONMENTAL QUESTIONNAIRE

	Question	r Ci4	1 icha el for y of Wi Owner	Horkin sconsul	(Occupa: If applica		Obs	r Pigi ME erved D Site Vis	uring
	1) Is the <i>property</i> or any <i>adjoining property</i> used for an industrial use?	Yes	No	Unk	Yes	No	Unk	Yes	No	Unk
`	2) To the best of your knowledge, has the property or any adjoining property been used for an industrial use in the past?	Yes	No	Unk	Yes	No	Unk	Yes	No I	, Unk
	3) Is the <i>property</i> or any <i>adjoining property</i> used as a gasoline station, motor repair facility, commercial printing facility, dry cleaners, photo developing laboratory, junkyard or landfill, or as a waste treatment, storage, disposal, processing, or recycling facility?	Yes	No	Unk	Yes	No	Unk	Yes	(No) of Car	Unk rently
	4) To the best of your knowledge has the property or any adjoining property been used as a gasoline station, motor repair facility, commercial printing facility, dry cleaners, phot developming laboratory, junkyard or landfill, or as a waste treatment, storage, disposal, processing, or recycling facility?	Yes	No	Unk	Yes	No	Únk	Yes	No Copper	Unk (y
	5) Are there currently, or to the best of your knowledge have there been previously, any damaged or discarded automotive or industrial batteries, or pesticided, paints, or other chemicals in individual containers of greater than 5gal (19L) in volume or 50 gal (190L) in the	Yes	No	Unk	Yes	No	Unk	Yes	No	Unk

aggregate, stored on or used at the *property* or at

the facility?

Michael Herkon Ler: City of Wisconson Dells Owner

Occupants (if applicable)

Tom Pignet for METCO

	Ciry o	Owne	er er	,	Occupar	nts	Obse	erved I	During
Question					if applica			Site Vi	-
6) Are there currently, or to the best of your knowledge have there been previously, any industrial drums (typically 55 gak (208 L)) or sacks of chemicals located on the property or at the facility?	Yes	No	Unk	Yes	No	Unk	Yes	No	Unk
7) Has fill dirt been brought onto the property that originated from a contaminated site or that is of an unkown origin?	Yes	No	Unk	Yes	No	Unk	Yes	No	Unk
8) Are there currently, or to the best of your knowledge have there been previously, any pits, ponds, or lagoons located on the property in connection with waste treatment or waste disposal?	Yes	No	Unk	Yes	No	Unk	Yes	No	Unk
9) Is there currently, or to the best of your knowledge has there been previously, any stained soil on the property?	Yes	No	Unk 2	Yes	No	Unk	Yes	No	Unk
10) Are there currently, or to the best of your knowledge have there been previously, any registered or unregistered storage tanks (above or underground) located on the <i>property</i> ?	Yes	No	Unk	Yes	No	Unk	Yes	No	Unk
11) Are there currently, or to the best of your knowledge have there been previously any vent pipes, fill pipes, or access ways indicating a fill pipe protruding from the ground on the <i>property</i> or	Yes	No	Unk	Yes	No	Unk	Yes	No	Unk
adjacent to any structure									

adjacent to any structure located on the property?

Michael Herkan fir City of Wisconsin Dells

located on the property?

Tom Pignel for METCO

Question	Owner		Occup (if appli			rved Du Site Visi	
12) Are there currently, or to the best of your knowledge have there been previously, any flooring, drains, or walls located within the facility that are stained by substances other than water or are emitting foul odors?	Yes No	Unk	Yes No	Unk	Yes	No	Unk
13) If the <i>property</i> is served by a private well or non-public water system, have contaminants been identified in the well or system that exceed guidelines applicable to the water system or has the well been designated as contaminated by any government environmental/health agency?	Yes No	Unk	Yes No	Unk	Yes	No N/A	Unk
14) Does the owner or occupant of the property have any knowledge of environmental liens or governmental notification relating to past or recurrent violations of environmental laws with respect to the property or any facility located on the property?	Yes No	Unk	Yes No	Unk	Yes	No	Unk
15) Has the owner or occupant been informed of the past or current existence of hazardous substances or petroleum products or environmental violations with repect to the property or any facility	Yes	Unk	Yes No	Unk	Yes	No	Unk

Michael Harkan Far. City of Wisconsin Dells

Tom Pignel for METCO

Question	Owner	Occupants (if applicable)	Observed During Site Visit		
16) Does the owner or occupant of the property have any knowledge of any environmental site assessment of the property	Yes No Unk	Yes No Unk	Yes No Unk		
or facility that indicated the presence of hazardous substances or petroleum products on, or contamination of, the property or recommended further assessment of the property?					
17) Does the owner or occupant of the property know of any past, threatened, or pending lawsuits or administrative proceedings concerning a release or threatened release of any hazardous substance or petroleum products involving the property by any owner or occupant of the property?	Yes No Unk	Yes No Unk	Yes No Unk		
18) Does the <i>property</i> discharge waste water on or adjacent to the <i>property</i> other than storm water into a sanitary sewer system?	Yes No Unk	Yes No Unk	Yes No Unk Not Currently		
19) To the best of your knowledge, have any hazardous substances or petroleum products, unidentified waste materials, tires, automotive or industrial batteries or any othere waste materials been dumped above grade, buried and/or burned on the property?	Yes No Unk	Yes No Unk	Yes No Unk		
20) Is there a transformer, capacitor, or any hydraulic equipment for which there are any records indicating the presence of PCBs?	Yes No Unk	Yes No Unk	Yes No Unk		

Phase I Environmental Site Assessment – August, 2008 City of Wisconsin Dells Former Nemitz Laundry and Dry Cleaning Property

APPENDIX R / Phase 2 Property Assessment Report, 8/24/04

August 24, 2004

Joseph Hasler 110 Main Street P.O. Box 231 Reedsburg, WI 53959-0231

Subject: Phase 2 Property Assessment – Nemitz Laundry, 614 Michigan Avenue

Dear Mr. Hasler,

Enclosed is the Phase 2 Property Assessment for the Nemitz Laundry property at 614 Michigan Avenue.

A commercial laundry and dry cleaning facility was in operation on this property since at least the 1960's until approximately 2000. Potential sources of contamination at the property include the former dry cleaning facility that existed on the west side of the building and a 1,000 gallon fuel oil UST that existed on the east side of the building.

According to Wayne Nemitz, the former dry cleaning facility had an outdoor Tetrachloroethene AST that existed on the west side of the building. Barrels of Tetrachloroethene were also used and delivered through the door on the west side of the building. When the facility was in operation, used dry cleaning filters were reportedly tossed on the ground outside of this door.

On July 28, 2004, METCO collected nine soil samples with either a Geoprobe or hand auger to be analyzed for Volatile Organic Compounds (VOC's). The results of the soil sampling project are presented below:

See Site Map Appendix A

HS-1 (2.5 feet): 1,930 ppb Tetrachloroethene

HS-2 (2.5 feet): 507 ppb Tetrachloroethene

HS-3 (2.5 feet): 479 ppb Isopropylbenzene

341 ppb Tetrachloroethene

HS-4 (2.5 feet): 141 ppb Tetrachloroethene

HS-5 (2.5 feet): 527 ppb Tetrachloroethene

HS-6 (2.5 feet): 121 ppb Tetrachloroethene

HS-7 (2.5 feet): 32 ppb Tetrachloroethene

G-1 (3.5-5 feet): No VOC Detects

G-2 (5-6.5 feet): No VOC Detects

Native unconsolidated materials in this area generally consist of tan to brown to gray medium to coarse-grained sand to silty sand. Sandstone bedrock was found to exist as shallow as 2.5 feet in this area.

Soil borings G-1 and G-2 were conducted in the area of the former heating oil UST. Since the laboratory analysis of soil samples G-1 and G-2 did not show any detects for VOC's, METCO can only conclude that no petroleum products have been released in the areas sampled.

Hand samples HS-1 through HS-7 were collected in areas suspected of being impacted by the former dry cleaning facility. Since the laboratory analysis of these samples showed detects for Tetrachloroethene and Isopropylbenzene in the area of the former dry cleaning facility, METCO can only conclude that the operations there have caused the release of measurable amounts of contaminants into the areas sampled.

According to the Wisconsin Spills Law, the current owner/operator of the facility is required to report this contamination to the WDNR. They will then likely require an investigation, which will include at least determining the complete extent of contamination (using soil borings and monitoring wells) and a risk assessment.

According to Jeff Soellner of the WDNR, the city or county would not be eligible for the Dry Cleaner Environmental Response Fund (DERF) unless they owned the property at the time a licensed dry cleaner operated the site. However, the city or county could sign an agent agreement with an eligible applicant, either a historic operator, licensed operator, or the land owner of an operated licensed facility.

A Site Location Map, Site Layout Map, Data Table, and the Laboratory Document have been attached.

Please let us know if you would like METCO to proceed with any of the following:

- 1) Notify the WDNR of the contamination, including sending them a copy of this report.
- 2) Send you more information about the DERF program.
- 3) Proceed with an investigation to define the extent of Tetrachloroethene contamination.

If you have any questions or need further information please feel free to call (608) 781-8879. As always, I am available to assist you if needed.

Sincerely,

Ron Anderson Senior Hydrogeologist

Attachments

c: Deborah Raimer – Columbia County

Phase I Environmental Site Assessment – August, 2008 City of Wisconsin Dells Former Nemitz Laundry and Dry Cleaning Property

APPENDIX S / Asbestos Inspection Report (May, 2008)



ASBESTOS INSPECTION REPORT

For 614 Michigan Avenue Wisconsin Dells, Wisconsin

May 2008

Prepared by:

Wis. Insp. Consultants, Div. of GEC 916 Silver Lake Drive P.O. Box 340 Portage, WI 53901 Phone: (608) 745-4070 GEC No. I-A0508-24

Client:

Metco - La Crosse Attn: Jason Powell 1421 US Highway 16 La Crosse, WI 54601 Metco – La Crosse Attn: Jason Powell 1421 US Highway 16 La Crosse, WI 54601

Re:

Asbestos Inspection 5-1-2008#I-A0508-24

Dear Mr. Powell:

General Engineering Company, (GEC) was authorized to conduct an asbestos survey of the commercial structure located at 614 Michigan Avenue, Wisconsin Dells, WI. The structure lies within the DNR's South Central Region. The 50 year-old former laundry is a steel framed structure and is set on a concrete foundation.

The inspection and bulk sampling were conducted on May 1, 2008, by Wisconsin Certified Asbestos Inspector, Kevin Henrikson (Wis. Inspector #AII-115984). The purpose of the inspection is to determine if asbestos containing building materials are present. All samples were submitted for analysis to NAVLAP accredited laboratory #1182. Samples were analyzed using Polarized Light Microscopy, EPA Method 600/R-93/116.

This inspection tested the building structures and building components only. Please note that all personal items, appliances, business supplies and/or equipment present at the time of inspection were not tested for asbestos. All items should be removed prior to demolition/fire burn and disposed of properly; if not, then they should be tested for asbestos. Condition of the property is only certified for the date of the inspection.

Please notify the inspector <u>immediately</u> should material suspected of containing asbestos be discovered during the abatement or demolition process. Further testing will be required of the suspect material.

All estimates of quantity are only approximate and should not be used for bidding purposes by contractors. Contractors would need to make their own measurements.

The following homogenous areas of suspect material were identified (for purposes of the report, the main entrance of the former laundry faces north):

MISCELLANEOUS MATERIAL

Off-White 12"x12" Vinyl Floor Tile
Gray Cementious Wall Cover (Asbestos Detected)
Gray Cementious Wall Cover (Asbestos Detected)
Gray Insulation Blanket Wrap (Asbestos Detected)
Gray Pipe Insulation (Asbestos Detected)
Gray Mastic (Asbestos Detected)
Black Mastic (Asbestos Detected)
Brown Shingles
Gray 1'x2' Cementious Siding (Asbestos Detected)

Silver/Pink/Black Insulation & Backing White 12"x12" Ceiling Tiles Gray Insulation (Asbestos Detected) Gray Insulation Black Underlayment Gray Window Caulk (Asbestos Detected) Black Mastic & Roof Cover Green Shingles

DEMOLITION

All friable asbestos containing material (ACM) and ACM that may become friable during demolition must be removed prior to demolition and proper disposal records kept.

Sampolicy # autich Viellangh	location.	Quisinitity (Acquir) 2 misus
Sample #3 – Gray Cementious Wall Cover	North West Corner	150 Square Feet
Sample #5 – Gray Cementious Wall Cover	Boiler Room – Walls & On Floor	600 Square Feet
Sample #6 – Gray Insulation	Boiler Room – Exterior Coating	80 Square Feet
Sample #8 – Gray Insulation Blanket Wrap	Boiler Room – Boiler	20 Square Feet
Sample #9 – Gray Pipe Insulation	Boiler , Utility & Main Room	20 Linear Feet
Sample #11 – Gray Mastic	Around Windows & Jambs	20 Square Feet
Sample #12 – Gray Window Caulk	Windows (West)	5 Square Feet
Sample #13 – Black Mastic	Roof, Joints, Vents & Chimney	30 Square Feet
Sample #17 – Gray 1'x 2' Cementious Siding	Garage	40 Square Feet
	·	

FIRE BURN PRACTICE

All asbestos containing material must be removed and proper disposal records kept prior to fire burn.

The EPA's National Emission Standard for Hazardous Air Pollutants (NESHAP'S) dictates for demolition purposes that all friable asbestos containing material (ACM) (i.e., ceiling tile, thermal insulation) and non-friable ACM (Category II materials) that may become friable during demolition (i.e., transite/slate panels), be removed from the building prior to demolition if the demolition activities are expected to impact such materials. Friable ACM is defined as "any material that contains asbestos in the amount >1% that can be crumbled to a powder by hand pressure." The Wisconsin Dept. of Health and Family Services (DHFS) requires trained and certified asbestos workers conduct the asbestos removal activities.

Current regulations require all Category I non-friable left in place to be wetted during the demolition process to minimize the release of asbestos fibers and the demolition waste be deposited in the appropriate landfill. The cost for the disposal of non-friable asbestos is frequently the same as the cost for general demolition debris. The landfill should be notified that Category I materials are present which can be accepted as normal construction and demolition debris. The demolition contractor is also required by current regulations to have a "competent person" on-site during the process and the competent person will have the knowledge and expertise to assess the problem and take the necessary actions to prevent unintentional exposure to asbestos.

In conclusion, the services performed by GEC on this project have been conducted with that level of care and skill ordinarily exercised by reputable members of the profession practicing in the same locality and under similar time and budget restraints. No warranty is expressed or intended.

Please see the attached sampling data. GEC has also included a DNR Demolition/Fire Burn Notification form which must be submitted ten days prior to the actual demolition/burn. If you have any questions regarding this project or need additional sampling conducted, please do not hesitate to contact our company.

Sincerely,

Kevin Henrikson

Kevin Henrikson General Engineering Company

PLM Analytical Report 1 Sample #1A

Sampler: Kevin Henrikson Date Collected: 05/01/08

Company: General Engineering Company Date of Report: 05/05/08

Project Site: 614 Michigan Ave, Wisconsin Dells, WI Submitted by: Kevin Henrikson

Sample Location: Northwest Corner Sample Type: Bulk

Project Identification: I-A0508-24 Analysis Requested: Asbestos ID

Sample #: 1A

Material Type: 12"x12" Vinyl Floor Tile

Asbestos Category:

Approximate sq. ft.: 170

Color: Off-White

Asbestos Percentage: 0%

Other Fibrous Composition: 0%

Non-Fibrous Composition: 100%

Analyst: Christian H. Schaible

Analytical Method: PLM

PLM Analytical Report 2 Sample #1B

Sampler: Kevin Henrikson

Date Collected: 05/01/08

Company: General Engineering Company

Date of Report: 05/05/08

Project Site: 614 Michigan Ave, Wisconsin Dells, WI

Submitted by: Kevin Henrikson

Sample Location: Northwest Corner

Sample Type: Bulk

Project Identification: I-A0508-24

Analysis Requested: Asbestos ID

Sample #: 1B

Material Type: 12"x12" Vinyl Floor Tile Mastic

Asbestos Category:

Approximate sq. ft.: 170

Color: Yellow

Asbestos Percentage: 0%

Other Fibrous Composition: 2% Cellulose

Non-Fibrous Composition: 98%

Analyst: Christian H. Schaible

Analytical Method: PLM

PLM Analytical Report 3 Sample #2

Sampler: Kevin Henrikson Date Collected: 05/01/08

Company: General Engineering Company Date of Report: 05/05/08

Project Site: 614 Michigan Ave, Wisconsin Dells, WI Submitted by: Kevin Henrikson

Sample Location: Top ½ of Walls & Ceiling Sample Type: Bulk

Project Identification: I-A0508-24 Analysis Requested: Asbestos ID

Sample #: 2

Material Type: Insulation & Backing

Asbestos Category:

Approximate sq. ft.: 6,000

Color: Silver/Pink/Black

Asbestos Percentage: 0%

Other Fibrous Composition; 5% Cellulose

Other Fibrous Composition: 65% Fibrous Glass

Non-Fibrous Composition: 30%

Analyst: Christian H. Schaible

Analytical Method: PLM

PLM Analytical Report 4 (Asbestos Detected) Sample #3

Sampler: Kevin Henrikson Date Collected: 05/01/08

Company: General Engineering Company Date of Report: 05/05/08

Project Site: 614 Michigan Ave, Wisconsin Dells, WI Submitted by: Kevin Henrikson

Sample Location: Northwest Corner Sample Type: Bulk

Project Identification: I-A0508-24 Analysis Requested: Asbestos ID

Sample #: 3

Material Type: Cementious Wall Cover

Asbestos Category: II – Must be Removed Prior to Demo

Approximate sq. ft.: 150

Color: Gray

Asbestos Percentage: 20% Chrysotile

Other Fibrous Composition: 0%

Non-Fibrous Composition: 80%

Analyst: Christian H. Schaible

Analytical Method: PLM

PLM Analytical Report 5 Sample #4

Sampler: Kevin Henrikson Date Collected: 05/01/08

Company: General Engineering Company Date of Report: 05/05/08

Project Site: 614 Michigan Ave, Wisconsin Dells, WI Submitted by: Kevin Henrikson

Sample Location: Piled on the Floor Sample Type: Bulk

Project Identification: I-A0508-24 Analysis Requested: Asbestos ID

Sample #:4

Material Type: 12"x12" Ceiling Tiles

Asbestos Category:

Approximate sq. ft.: NA

Color: White

Asbestos Percentage: 0%

Other Fibrous Composition: 95% Cellulose

Non-Fibrous Composition: 5%

Analyst: Christian H. Schaible

Analytical Method: PLM

PLM Analytical Report 6 (Asbestos Detected) Sample #5

Sampler: Kevin Henrikson Date Collected: 05/01/08

Company: General Engineering Company Date of Report: 05/05/08

Project Site: 614 Michigan Ave, Wisconsin Dells, WI Submitted by: Kevin Henrikson

Sample Location: Boiler Room – Walls & On Floor Sample Type: Bulk

Project Identification: I-A0508-24 Analysis Requested: Asbestos ID

Sample #: 5

Material Type: Cementious Wall Cover

Asbestos Category: II – Must be Removed Prior to Demo

Approximate sq. ft.: 600

Color: Gray

Asbestos Percentage: 20% Chrysotile

Other Fibrous Composition: 0%

Non-Fibrous Composition: 80%

Analyst: Christian H. Schaible

Analytical Method: PLM

PLM Analytical Report 7 (Asbestos Detected) Sample #6

Sampler: Kevin Henrikson Date Collected: 05/01/08

Company: General Engineering Company Date of Report: 05/05/08

Project Site: 614 Michigan Ave, Wisconsin Dells, WI Submitted by: Kevin Henrikson

Sample Location: Boiler Rm. – Exterior Coating Sample Type: Bulk

Project Identification: I-A0508-24 Analysis Requested: Asbestos ID

Sample #: 6

Material Type: Insulation – On Drums

Asbestos Category: Friable – Must be Removed Prior to Demo

Approximate sq. ft.: 80

Color: Gray

Asbestos Percentage: 15% Chrysotile

Other Fibrous Composition: 30% Fibrous Glass

Non-Fibrous Composition: 55%

Analyst: Christian H. Schaible

Analytical Method: PLM

PLM Analytical Report 8 Sample #7

Sampler: Kevin Henrikson

Date Collected: 05/01/08

Company: General Engineering Company

Date of Report: 05/05/08

Project Site: 614 Michigan Ave, Wisconsin Dells, WI

Submitted by: Kevin Henrikson

Sample Location: Boiler Room – West Wall

Sample Type: Bulk

Project Identification: I-A0508-24

Analysis Requested: Asbestos ID

Sample #: 7

Material Type: Insulation

Asbestos Category:

Approximate cu. ft.: 30

Color: Gray

Asbestos Percentage: 0%

Other Fibrous Composition: 94% Fibrous Glass

Non-Fibrous Composition: 6%

Analyst: Christian H. Schaible

Analytical Method: PLM

PLM Analytical Report 9 (Asbestos Detected) Sample #8

Sampler: Kevin Henrikson Date Collected: 05/01/08

Company: General Engineering Company Date of Report: 05/05/08

Project Site: 614 Michigan Ave, Wisconsin Dells, WI Submitted by: Kevin Henrikson

Sample Location: Boiler Room - Boiler Sample Type: Bulk

Project Identification: I-A0508-24 Analysis Requested: Asbestos ID

Sample #: 8

Material Type: Insulation Blanket Wrap

Asbestos Category: Friable – Must be Removed Prior to Demo

Approximate sq. ft.: 20

Color: Gray

Asbestos Percentage: 45% Chrysotile

Other Fibrous Composition: 48% Cellulose

Non-Fibrous Composition: 7%

Analyst: Christian H. Schaible

Analytical Method: PLM

PLM Analytical Report 10 (Asbestos Detected) Sample #9

Sampler: Kevin Henrikson Date Collected: 05/01/08

Company: General Engineering Company Date of Report: 05/05/08

Project Site: 614 Michigan Ave, Wisconsin Dells, WI Submitted by: Kevin Henrikson

Sample Location: Boiler, Utility Rms. & Main Rm. Sample Type: Bulk

Project Identification: I-A0508-24 Analysis Requested: Asbestos ID

Sample #: 9

Material Type: Pipe Insulation

Asbestos Category: Friable – Must be Removed Prior to Demo

Approximate lin. ft.: 20

Color: Gray

Asbestos Percentage: <u>55% Chrysotile</u>

Other Fibrous Composition: 0%

Non-Fibrous Composition: 45%

Analyst: Christian H. Schaible

Analytical Method: PLM

PLM Analytical Report 11 Sample #10

Sampler: Kevin Henrikson Date Collected: 05/01/08

Company: General Engineering Company Date of Report: 05/05/08

Project Site: 614 Michigan Ave, Wisconsin Dells, WI Submitted by: Kevin Henrikson

Sample Location: East Side – Over Windows Sample Type: Bulk

Project Identification: I-A0508-24 Analysis Requested: Asbestos ID

Sample #: 10

Material Type: Underlayment

Asbestos Category:

Approximate sq. ft.: 100

Color: Black

Asbestos Percentage: 0%

Other Fibrous Composition: 95% Cellulose

Non-Fibrous Composition: 5%

Analyst: Christian H. Schaible

Analytical Method: PLM

PLM Analytical Report 12 (Asbestos Detected) Sample #11

Sampler: Kevin Henrikson Date Collected: 05/01/08

Company: General Engineering Company Date of Report: 05/05/08

Project Site: 614 Michigan Ave, Wisconsin Dells, WI Submitted by: Kevin Henrikson

Sample Location: Around Windows & Jambs Sample Type: Bulk

Project Identification: I-A0508-24 Analysis Requested: Asbestos ID

Sample #: 11

Material Type: Mastic

Asbestos Category: I – Must be Removed Prior to Demo

Approximate sq. ft.: 20

Color: Gray

Asbestos Percentage: 2% Chrysotile

Other Fibrous Composition: 0%

Non-Fibrous Composition: 98%

Analyst: Christian H. Schaible

Analytical Method: PLM

PLM Point Count Analytical Report 13 (Asbestos Detected) Sample #12

Sampler: Kevin Henrikson Date Collected: 05/01/08

Company: General Engineering Company Date of Report: 05/05/08

Project Site: 614 Michigan Ave, Wisconsin Dells, WI Submitted by: Kevin Henrikson

Sample Location: Windows (West)

Sample Type: Bulk

Project Identification: I-A0508-24 Analysis Requested: Asbestos ID

Sample #: 12

Material Type: Caulk

Asbestos Category: II – Must be Removed Prior to Demo

Approximate sq. ft.: 5

Color: Gray

Asbestos Percentage: 1.75% Chrysotile

Other Fibrous Composition: NA

Non-Fibrous Composition: NA

Analyst: Christian H. Schaible

Analytical Method: PLM Point Count

PLM Analytical Report 14 (Asbestos Detected) Sample #13

Sampler: Kevin Henrikson Date Collected: 05/01/08

Company: General Engineering Company Date of Report: 05/05/08

Project Site: 614 Michigan Ave, Wisconsin Dells, WI Submitted by: Kevin Henrikson

Sample Location: Roof, Joints, Vents & Chimney Sample Type: Bulk

Project Identification: I-A0508-24 Analysis Requested: Asbestos ID

Sample #: 13

Material Type: Mastic (Also Flashing)

Asbestos Category: I – Must be Removed Prior to Demo

Approximate sq. ft.: 30

Color: Black

Asbestos Percentage: 5% Chrysotile

Other Fibrous Composition: 0%

Non-Fibrous Composition: 95%

Analyst: Christian H. Schaible

Analytical Method: PLM

PLM Analytical Report 15 Sample #14

Sampler: Kevin Henrikson Date Collected: 05/01/08

Company: General Engineering Company Date of Report: 05/05/08

Project Site: 614 Michigan Ave, Wisconsin Dells, WI Submitted by: Kevin Henrikson

Sample Location: Northwest Corner of Building Sample Type: Bulk

Project Identification: I-A0508-24 Analysis Requested: Asbestos ID

Sample #: 14

Material Type: Mastic & Roof Cover

Asbestos Category:

Approximate sq. ft.: 410

Color: Black

Asbestos Percentage: 0%

Other Fibrous Composition: 0%

Non-Fibrous Composition: 100%

Analyst: Christian H. Schaible

Analytical Method: PLM

PLM Analytical Report 16 Sample #15

Sampler: Kevin Henrikson

Date Collected: 05/01/08

Company: General Engineering Company

Date of Report: 05/05/08

Project Site: 614 Michigan Ave, Wisconsin Dells, WI

Submitted by: Kevin Henrikson

Sample Location: Garage Roof

Sample Type: Bulk

Project Identification: I-A0508-24

Analysis Requested: Asbestos ID

Sample #: 15

Material Type: Shingles – Top Layer

Asbestos Category:

Approximate sq. ft.: 308

Color: Brown

Asbestos Percentage: 0%

Other Fibrous Composition: 30% Cellulose

Non-Fibrous Composition: 70%

Analyst: Christian H. Schaible

Analytical Method: PLM

PLM Analytical Report 17 Sample #16

Sampler: Kevin Henrikson Date Collected: 05/01/08

Company: General Engineering Company Date of Report: 05/05/08

Project Site: 614 Michigan Ave, Wisconsin Dells, WI Submitted by: Kevin Henrikson

Sample Location: Garage Roof Sample Type: Bulk

Project Identification: I-A0508-24 Analysis Requested: Asbestos ID

Sample #: 16

Material Type: Shingles – Bottom Layer

Asbestos Category:

Approximate sq. ft.: 308

Color: Green

Asbestos Percentage: 0%

Other Fibrous Composition: 30% Cellulose

Non-Fibrous Composition: 70%

Analyst: Christian H. Schaible

Analytical Method: PLM

PLM Analytical Report 18 (Asbestos Detected) Sample #17

Sampler: Kevin Henrikson Date Collected: 05/01/08

Company: General Engineering Company Date of Report: 05/05/08

Project Site: 614 Michigan Ave, Wisconsin Dells, WI Submitted by: Kevin Henrikson

Sample Location: Garage Sample Type: Bulk

Project Identification: I-A0508-24 Analysis Requested: Asbestos ID

Sample #: 17

Material Type: 1' x 2' Cementious Siding

Asbestos Category: II – Must be Removed Prior to Demo

Approximate sq. ft.: 40

Color: Gray

Asbestos Percentage: 20% Chrysotile

Other Fibrous Composition: 0%

Non-Fibrous Composition: 80%

Analyst: Christian H. Schaible

Analytical Method: PLM

DNR/USEPA ASBESTOS NESHAP REGULATIONS RENOVATION AND DEMOLITION

Chapter NR 447, Wisconsin Administrative Code, is entitled "Control of Asbestos Emissions." Significant portions of the regulation are as follows:

- Asbestos Containing Materials (ACM) designated as:
 - 1. Friable.
 - 2. Category I Nonfriable Includes resilient floor covering, asphalt roofing products, gaskets, and packing.
 - 3. Category II Nonfriable Any nonfriable ACM that is not in Category I.
- Any nonfriable ACM that is to be sanded, ground, cut or abraded is to be treated as friable. Mechanical chipping is also included.
- Category I ACM does not have to be removed prior to a normal demolition if it is not friable prior to starting the demolition. The resulting wastes can be handled as demolition material.
- Category II is a case-by-case determination; will the demolition cause the CAT II to become friable? Slate or transite type materials normally become friable during a demolition and must be removed prior to demolition.
- Uniform 10 working day notice for all projects that are required to file a notice. There is an exception for emergency renovations; notification must be no later than the following working day. A specific emergency incident report is also required.
- The owner or operator shall thoroughly inspect the affected facility or part of the facility where the demolition or renovation operation will occur for the presence of asbestos prior to commencing the project.
- The notice must identify all three categories present and actions/response to be taken if previously non-identified asbestos is found.
- Notification requirements, in addition to the 260 linear feet or 160 square feet, also apply to volumes greater than or equal to 35 cubic feet of facility components.
- Notification is required for all renovation and demolition projects of facilities or structures subject to the regulation. Residential structures and apartments with 4 or fewer dwelling units are the only exemptions. Residential structures and apartments with 4 or fewer dwelling units are included if the demolition is part of a D.O.T. Road Project, commercial or industrial development, or urban renewal project. A single, isolated, residential dwelling unit or structure with 4 or fewer dwelling units is exempt, regardless of ownership or the intended use of the property (all fire training burns are still subject facilities). This exemption does not apply if more than one structure is involved or where a single structure is part of a larger project involving non-residential buildings or as part of a large planned demolition project, such as urban renewal. (Individual demolitions planned at the same time or as part of the same planning schedule are part of a large project.)

- Notice must be given for any change in starting date prior to starting the project. Telephone notice followed by a written notice is acceptable. Revised notices to extend the end date must be filed by the original end date.
- Facsimile (FAX) copies are <u>not</u> acceptable for notification purposes.
- At least one on-site representative of the owner/operator must be trained on the regulation and ensure compliance.
- Each waste container must be labeled with the name of the generator and the location at which the waste was generated.
- Intentional burning of buildings is subject to the demolition regulations. All ACM <u>must</u> be removed prior to burning.
- The definition of asbestos-containing material has been changed to materials containing more than 1% asbestos by <u>area</u> as determined by Polarized Light Microscopy (PLM). Point counting must be done if less than 10% as done by PLM unless the material in question is assumed to be ACM.

DEMOLITIONS/ASBESTOS ABATEMENT PROJECTS

There is <u>no</u> minimum quantity of asbestos containing materials for demolition projects to be subject to the regulations.

- <u>The facility</u> must be subject to the regulations. Residential structures and apartments with 4 or fewer dwelling units are <u>included</u> if the demolition is part of a D.O.T. Road Project, commercial or industrial development, or urban renewal project.
- Fees The fee structure includes fees for both a permit exemption review and for compliance inspections. They apply to demolition projects where a notice is required to be filed. The facility type must also be subject to the regulations. The fees must be included with the notification and are not refundable. Single-family houses or farm structures, which are not part of a commercial or other developmental project and are being used for fire practice burns, are exempt from these fees.
 - ♦ \$50 If the project involves less than 260 lineal feet or less than 160 square feet of friable asbestos containing material. Removal is not required, but the resulting demolition wastes must be handled as asbestos containing material and disposed of at an approved landfill.
 - ♦ \$150 If the project involves the removal of at least 260 lineal feet or at least 160 square feet of <u>friable asbestos containing material</u> and a combined lineal and square footage of less than 1000.
 - ◆ \$325 If the project involves the removal of <u>friable asbestos containing material</u> with a combined lineal and square footage of equal to or greater than 1000.
- 10 Working day notice is required for all normal demolition projects. An ordered demolition can proceed if the notice is filed no later than 25 hours after the project is started. The notice must include a copy of the order that the structure is unsound and in danger of imminent collapse. An ordered demolition precludes the removal of asbestos containing materials prior to the demolition.

Notification is required for all demolition projects of subject facilities even if there is no asbestos present; this is termed a negative declaration.

• For fire training burns all asbestos containing material, both friable and nonfriable, must be removed prior to commencement of the practice burn.

ASBESTOS DISPOSAL FACTSHEET - November 1996

<u>GENERAL</u>: Proper management of asbestos containing material (ACM) depends on whether it is friable or nonfriable; if nonfriable, whether it is category I or II; and if category I, whether it is a construction & demolition (C&D) material. Definitions of asbestos types are provided here:

"Category I nonfriable ACM" is defined as "...packing, gaskets, resilient floor covering & asphalt roofing...containing...asbestos...that...cannot be crumbled...to powder by hand pressure." Category I ACM is pliable (not brittle), breaks by tearing rather than fracturing, and does not easily release asbestos fibers upon breaking.

"Category II nonfriable ACM" is defined as "any material, excluding category I nonfriable ACM, containing...asbestos...that...cannot be crumbled...to powder by hand pressure." This includes rigid exterior siding & boards known by the trade name "transite." Category II ACM is not pliable, breaks by fracturing rather than tearing, and does release some asbestos fiber release upon breaking.

"Friable ACM" is defined as "any material containing...asbestos...that...can be crumbled...to a powder by hand pressure." Common types of friable ACM include pipe insulation & sprayed on or tiled sound insulation materials. Friable ACM has little structural strength & contains asbestos fibers, which are readily released upon breaking.

The actual state of materials may vary, so the definition of "friable" must be referred to when classifying materials. Also, nonfriable materials may become friable during grinding, cutting, burning, crushing, & similar operations, including some types of building demolition, which may generate & release asbestos fibers.

REGULATORY PROGRAM AUTHORITY: Three different state regulatory programs have authority over ACM removal, transport & disposal.

Removal of ACM is regulated by:

- Department of Health & Family Services (DHFS), Division of Health.
- Department of Natural Resources (DNR), Air Management Program.

Transportation & disposal of ACM is regulated by:

- DNR Air Management Program.
- DNR Solid Waste Program.

Division of Health administers training & certification programs for inspectors and contractors performing ACM removal. Detailed information about these requirements is not provided in this fact sheet. For information about these requirements, contact Shelly Bruce at (608) 267-0928.

Air Management Program regulates friable ACM, & category II nonfriable ACM & I if it becomes friable. Air Management must be contacted if friable or nonfriable ACM removal is being considered, or if any building will be demolished. For information about these requirements, contact Bob Sloan at (608) 266-3658.

Solid Waste Program regulates transport & disposal of solid wastes, including any CAD material & any ACM for disposal. For information abut these requirements, contact Gretchen Wheat at (608) 267-0557.

REGULATORY REQUIREMENTS: This fact sheet only summarized DNR requirements & does not replace the rules regulating ACM or construction & demolition (C&D) materials:

Removal & packaging procedures to prevent asbestos fiber emission are prescribed:

- <u>Friable ACM</u> must always be removed before demolition, & wetted & placed immediately into leak tight containers or bags.
- <u>Category Transite</u> must usually be removed before demolition, & wetted as needed to prevent dusting & placed in covered containers.
- <u>Category Roofing & Flooring</u> must be removed before building demolition if the ACM has to will become friable.

Notification must be made to the Air Management program for all building demolitions (whether or not any ACM is present) & for all required ACM removal of at least 260 linear feet, 160 square feet or 35 cubic feet. When required, building demolition notice or ACM removal notice must be made at least 10 business days before the demolition or removal occurs.

Transport of all solid wastes must be by a licensed solid waste transporter. No other transport license is needed for ACM in Wisconsin. ACM can only be transported to proper disposal locations. All ACM must be transported to prevent any visible emission of dust from the load, & the following procedures must be met for the ACM type specified:

- Friable ACM must be wetted & bagged prior to transport.
- <u>Category Transite</u> may be transported in bulk containers, but must be wetted as needed to control dust, & containers must be covered to prevent spilling & dusting.
- <u>Category Roofing & Flooring</u> may be in bulk containers, but covers must be used to prevent spilling. Wetting is not required to prevent asbestos emissions during transport.

Disposal requirements for ACM are as follows:

- Category I ACM which is not a C&D material separate removal, all friable ACM & all category II ACM must be disposed at an approved landfill engineered with a liner & leachate collection, & the landfill must be specifically approved to accept asbestos. On a case-by-case basis, the Solid Waste Program may approve disposal of these ACM materials at other landfills, if the landfill operational practices will be consistent with the ACM disposal requirements in s. NR 506.10 (2), Wis. Adm. Code:
 - Dispose in a trench excavated into existing refuse & cover with at least 3 feet of non-asbestos waste or soil prior to compaction.
 - * Record each disposal location by vertical & horizontal coordinates.
 - Do not dispose within previous ACM disposal areas or in locations proposed for future construction of landfill components, such as leachate headwells or gas extraction wells.

- Category I ACM which is C&D material may be disposed at an approved C&D landfill, including an approved one-time disposal landfill, or at any other landfill with a plan of disposal of category I ACM.
- Burning is prohibited for all types of ACM.

REPRESENTATIVE LIST OF MATERIALS LIKELY TO CONTAIN ASBESTOS


SUSPECT MATERIALS	MATERIAL
	TYPES
Cement Asbestos Insulating Panels	M
Cement Asbestos Wallboard	M
Cement Asbestos Siding	M
Roofing, Asphalt Saturated Asbestos Felt	M
Roofing, Reinforced Asbestos Flashing Sheet	M
Roofing, Asbestos Base Felt	M
Roofing, Asbestos Finishing Felt	M
Roof, Paint	S
Roofing, Flashing (tar and felt)	M
Roofing, Flashing (plastic cement for sheet metal work)	M
Waterproofing, Asbestos Base Felt	M
Waterproofing, Asbestos Finishing Felt	M
Waterproofing, Flashing	M
Damp proofing	M
Putty and/or Caulk	M
Door Insulation	M
Flooring, Asphalt Tile	M
Flooring, Vinyl Asbestos Tile	M
Flooring, Vinyl Sheet	M
Flooring, Backing	M
Plaster, Acoustical or Decorative	S
Ceiling Tile	M
Insulation, Thermal sprayed-on	S
Blown-In Insulation	M
Insulation, Fireproofing	. S
Taping Compounds	S

REPRESENTATIVE LIST OF MATERIALS LIKELY TO CONTAIN ASBESTOS


SUSPECT MATERIALS (continued)	MATERIAL
	TYPES
Paints	S
Textured Coatings	S
Packing or rope (at penetrations thru floors or walls)	M
Laboratory Hoods	M
Laboratory Oven Gaskets	M
Laboratory Gloves	M
Laboratory Bench Tops	M
Fire Curtains	M
Elevators, Equipment Panels	M
Elevators, Brake Shoes	M
Elevators, Vinyl Asbestos Tiles	M
HVAC Piping Insulation	TSI
HVAC Gaskets	TSI
Boiler Block or Wearing Surface	TSI
Breaching Insulation	TSI
Fire Damper	M
Flexible Fabric Joints (vibration dampening cloth)	M
Duct Insulation	TSI
Ductwork Taping	M
Flue, Seam Taping	M
Cooling Tower, Fill	M
Cooling Tower, Baffles or Louvers	M
Valve Packing	TSI
Plumbing, Piping Insulation	TSI
Plumbing, Pipe Gaskets	M
Plumbing, Equipment Insulation	TSI

REPRESENTATIVE LIST OF MATERIALS LIKELY TO CONTAIN ASBESTOS

SUSPECT MATERIALS (continued)	MATERIAL
	TYPES
Electrical Ducts (cable chases)	M
Electrical Panel Partitions	M
Electrical Cloth	M
Insulation, Wiring	M
Stage Lighting	M
Incandescent Recessed Fixtures	M
Chalkboards	M




Front View of Building




Front View of Building



Side View of Building




Rear/Side View of Building



Rear View of Building



Front View of Garage




Rear View of Garage




Fire Door




Sample #3 – Gray Cementious Wall Cover




Sample #5 – Gray Cementious Wall Cover




Sample #6 – Gray Insulation




Sample #8 – Gray Insulation Blanket Wrap



Sample #11 – Gray Mastic



Sample #13 – Black Mastic



Sample #17 – Gray1'x 2' Cementious Siding

Intentionally Blank

Phase I Environmental Site Assessment — August, 2008 City of Wisconsin Dells Former Nemitz Laundry and Dry Cleaning Property

APPENDIX T / Lead-Based Paint Testing Summary Report (May, 2008)

ASSURANCE

Inspection · Services
LLC
P.O. BOX 620593
MIDDLETON, WI 53562-0593

May 1, 2008

Inspector - Richard P. Horan Wisconsin License # LRA-12683

LEAD-BASED PAINT TESTING SUMMARY REPORT Report Number 58001

for

614 Michigan Avenue Wisconsin Dells, WI

General Engineering P.O. Box 340 Portage, WI

EXPLANATION OF A LEAD INSPECTION

EQUIPMENT USED

The inspector used a X-Ray Fluorescence (XRF) Analyzer manufactured by Niton Corporation, serial number U661NR8924, to test for the presence of lead. This analyzer was operated by Richard Horan, a certified lead inspector in the State of Wisconsin. An XRF analyzer can read for the presence of lead-based paint on the surface of the component and under layers of surface coverings such as paneling, paint or wallpaper. The XRF highest lead concentration readings are listed as PbC readings and are reported as milligrams of lead per square centimeter of surface (mg/cm²). This data is recorded at the end of this report.

INSPECTION PROCEDURES

The United States Department of Housing and Urban Development (HUD) in the Guidelines for the Evaluation and Control of Lead-Based Paint in Housing (HUD Guidelines) defines lead-based paint as having a surface concentration of lead that is at or greater than 1 milligram of lead per square centimeter of surface or 0.5% or greater of lead per weight of a paint chip sample. These measurements will be referred to in this report as the HUD Standard. This inspection follows the procedures of the client as to the location of the testing. Due to the limited testing conducted, conclusions on the presence of lead-based paint can only be drawn on the areas tested. The presence or absence of lead-based paint in other areas not tested is unknown.

The Wisconsin Administrative Code (HFS 163) for lead-based paint is more protective and will be reference in this report where a potential lead poisoning hazard may be present. The Wisconsin Administrative Code defines lead-based paint as having a surface concentration of lead that is more than 0.7 milligrams of lead per square centimeter of surface or more than 0.06% of lead per weight of a paint chip sample. These measurements will be defined as the Wisconsin Standard.

The XRF analyzer was first calibrated with a known lead source containing 1.08 ± 0.1 milligrams of lead per square centimeter of surface (mg/cm²). (See Form 7.2 at the end of this report). The XRF analyzer was calibrated again at the end of the inspection.

The results of the XRF tests were then classified as follows:

POSITIVE (POS)

Any result above the Wisconsin Standard of 0.7 milligrams per square centimeter.

NEGATIVE (NEG)

Any result below the Wisconsin Standard of 0.7 milligrams per square centimeter.

The inspection will start on side "A", which is the side of the building facing the addressed street, and continue in a clockwise fashion labeling the next wall "B" and so on. Refer to the attached drawing for room identification.

The building is a metal clear span building with two rooms in the left rear that were used for mechanicals and boiler. There is a detached garage at the rear of the property had poured concrete, concrete block and a concrete siding on the exterior.

The exterior of the principle building is a poured concrete foundation with a concrete block wall above it. The top portion of the building is metal paneling with a metal roof.

Lead-based paint at or above the Wisconsin Standard was found on the exterior painted wood surfaces of the windows, doors and frames. The painted wood surfaces on the interior also were covered with lead-based paint. The poured concrete wall A of room 1 was covered with lead-based paint on the left side of the wall from the second window to the left of the front entry door to the AB corner. The ceiling of room 3 was covered with lead-based paint. The exterior of the garage was coated with lead-based paint on the concrete block and the concrete siding.

REPORT DISCLOSURE

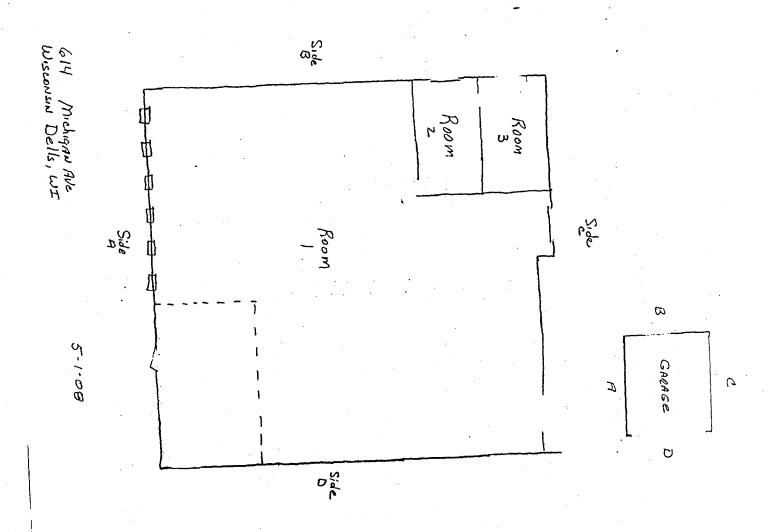
A copy of this summary must be provided to new lessees (tenants) and purchasers of this property under Federal law (24 CFR part 35 and 40 CFR part 745) before they become obligated under a lease or sales contract. The complete report must be provided to new purchasers and it must be made available to new tenants. Landlords (lessors) and sellers are also required to distribute an educational pamphlet and include standard warning language in their leases or sales contracts to ensure that parents have the information they need to protect their children from lead-based paint hazards.

Any work done to correct any hazard found in this report should be documented with a letter or receipts and kept with this report.

Richard P. Horan

President & Inspector

Richard Mr



Site: 614 Michigan Avenue Wisconsin Dells, WI Date: 5/1/2008 Ranges (NEG<INC<POS): Device PCS

Side	Room	Structure	Substrate	Feature	Condition	Color	Pb C(mg/cm²)	Result
Α	Outside	Ext Wall	Metal	Siding	Solid	Yellow	0.06	NEG
В	Outside	Ext Wall	Metal	Siding	Solid	Yellow	0.07	NEG
В	Outside.	Ext Wall	Wood	Siding	Solid	White	0.25	NEG
С	Outside	Ext Wall	Wood	Siding	Peeling	Yellow	0	NEG
С.	Outside	Ext Wall	Concrte	Siding	Peeling	White	0.03	NEG
D	Outside	Ext Wall	Concrte	Siding	Peeling	White	0.02	NEG
D	Outside	Ext Wall	Metal	Siding	Solid	Yellow	0.05	NEG
D	Outside	Door	Metal	Door	Solid	Grey	0.14	NEG
D	Outside	Window	Wood	Casing Rht	Solid	White	1.68	POS
D	Outside	Ext Wall	Concrte	Foundation	Peeling	White	0.07	NEG
D	Outside	Window	Metal	Sash Ext	Peeling	Grey	0.03	NEG
D	Outside	Window	Wood	Sash Ext	Peeling	White	2.56	POS
С	Outside	Door	Wood	Jamb Rht	Peeling	Grey	0.8	POS
C	Outside	Door	Wood	Casing Rht	Peeling	White	5.1	POS
С	Outside	Support	Wood	Columns	Peeling	White	0.08	NEG
С	Outside	Window	Wood	Sash Lwr	Peeling	White	5.1	POS
С	Outside	Door	Wood	Vehicle	Peeling	White	1.57	POS
C	Outside	Door	Wood	Door	Peeling	White	0.77	POS
C	Outside	Door	Wood	Jamb Lft	Peeling	White	1.61	POS
В	Outside	Door	Wood	Jamb Lft	Peeling	White	2.56	POS
В	Outside	Support	Metal	Columns	Peeling	Red	0.01	NEG
В	Outside	Door	Metal	Vehicle	Peeling	White	0.75	POS
В	Outside	Door	Wood	Jamb Rht	Peeling	White	0.63	NEG
В	Outside	Eave	Metal	Soffit	Peeling	White	0.11	NEG
В	Outside	Roof	Metal		Peeling	White	0.12	NEG
Α	Outside	Window	Wood	Casing Rht	Peeling	White	1.68	POS
Α	Garage	Ext Wall	Concrte	-	Peeling	White	0.02	NEG
Α	Garage	Ext Wall	Concrte	Siding	Peeling	White	0.02	NEG
В	Garage	Ext Wall	Concrte	Block	Peeling	White	0.93	POS
В	Garage	Ext Wall	Concrte	Block	Peeling	White	2.24	POS
C	Garage	Ext Wall	Concrte	Siding	Peeling	White	1.46	POS
С	Garage	Ext Wall	Wood	Corner brd	Peeling	White	3.14	POS
				Rht				
С	Garage	Eave	Wood	Soffit	Peeling	White	2.95	POS
C	Garage	Rafters	Wood		Peeling	White	0	NEG
Α	Room 1	Wall	Wood	Midle Wall	Solid	Brown	0	NEG
Α	Room 1	Wall	Metal	Midle Wall	Solid	Grey	0.04	NEG
Α	Room 1	Wall	Concrte	Midle Wall	Peeling	Green	0.9	POS
Α	Room 1	Wall	Stucco	Midle Wall	Solid	Green	0	NEG
Α	Room 1	Wall Lft	Concrte	Midle Wall	Peeling	Green	3.3	POS

Site: 614 Michigan Avenue Wisconsin Dells, WI Date: 5/1/2008
Ranges (NEG<INC<POS): Device PCS

R	lange	s (NEG< Page 2		POS): Device P	CS					
5	Side	Řod		Structure	Substrate	Feature	Condition	Color	Pb C(mg/cm²)	Result
	Α	Room	1	Wall Rht	Concrte	Wall Upr	Peeling	Green	0.06	NEG
	Α	Room	1.	Wall Rht	Concrte	Wall Lwr	Peeling	Green	0.11	NEG
	Α	Room	1	Wall Rht	Concrte	Wall Lwr	Peeling	Green	0.05	NEG
	В	Room	1	Wall	Concrte	Midle Wall	Peeling	Green	0.01	NEG
	В	Room	1	Wall	Concrte	Foundation	Peeling	Green	0	NEG .
	С	Room	1	Wall	Concrte	Midle Wall	Peeling	Green	0	NEG
	С	Room	1	Wali	Concrte	Midle Wall	Peeling	Green	0	NEG
	D	Room	1	Wall '	Concrte	Midle Wall	Peeling	Green	0.02	NEG
	D	Room	1	Wall	Concrte	Midle Wall	Peeling	Green	. 0	NEG
	D	Room	1	Door	Metal	Door	Solid	Grey	0.09	NEG
	D	Room	1	Door	Metal	Jamb Rht	Solid	Green	0	NEG
	С	Room	1	Window	Wood	Stool	Peeling	Green	6.03	POS
	С	Room	1	Door	Wood	Vehicle	Peeling	Green	0.48	NEG
	В	Room	1	Door	Wood	Vehicle	Peeling	White	0.17	NEG
	В	Room	1	Door	Wood	Jamb Lft	Peeling	White	0.64	NEG
	В .	Room	1	Window	Wood	Stool	Peeling	Green	0.59	NEG
•	В	Room	1	Support	Wood	Columns	Peeling	Green	0.02	NEG
	Α	Room	1	Floor	Concrte		Peeling	Grey	0.05	NEG
	Α	Room	2	Wall	Concrte	Midle Wall	Peeling	Green	0.01	NEG
	В	Room	2	Wall	Concrte	Midle Wall	Solid	Green	. 0	NEG
	С	Room	2	Wall	Concrte	Midle Wall	Peeling	Green	0.01	NEG
	D	Room	2	Wall	Concrte	Midle Wall	Peeling	Green	0.02	NEG
	D	Room	2	Plumbing	Metal	Pipes	Peeling	Silver	0.01	NEG
	Α	Room	2	Tank	Metal	Overhead	Peeling	Green	0.02	NEG
	Α	Room	2	Door	Wood	Jamb Rht	Peeling	Green	3.16	POS
	В	Room	2	Door	Wood	Vehicle	Peeling	Green	0.25	NEG
	Α	Room	3	Wall	Concrte	Midle Wall	Peeling	Green	0	NEG
	В	Room	3	Wall	Concrte	Midle Wall	Peeling	Green	0	NEG
	C	Room	3	Wall	Concrte	Midle Wall	Peeling	Green	0.01	NEG
	D	Room	3	Wall	Concrte	Midle Wall	Peeling	Green	0	NEG
	С	Room	3	Door	Wood	Door	Peeling	Green	0.33	NEG
	Α	Room	3	Door	Metal	Door	Solid	Grey	0.06	NEG
	Α	Room	3	Door	Metal	Jamb Lft	Solid	Grey	0.04	NEG
	Α	Room	3	Ceiling	Concrte		Peeling	Green	1.13	POS

-	Calik	oration Chec	ck Test Results	Page Of
Address/Unit 6	14 Michigan Avenue	e		
	Visconsin Dells, WI			
Device Nito	on Corp. Model XL	. 309		
Date 5/1/08		XRF Serial N	lo. U661NR8924	Source Date 6/15/07
	Assurance Inspection			
Inspector Name	Richard P. Ho		Signatu	0 0 PM -
, ,,,,,,,,,,,,,,,,,,,,,,,,,,,,,,,,,,,,,			R	6/2-1.10 P
NIOTODALI				
NIST SRM Us		g/cm Calibr	ation Check Toleranc	e Used .9 to 1.1 mg/cm
First Calibration				Difference between First
First	NIST Second	Third	- First	Average and NIST SRM*
.99	1.0	1.05	1.01	
<u> </u>		<u> </u>		
Second Calibr	ation			
First	NIST Second	Third	Second	Difference Between Second Average and NIST SRM*
			11.00	
1.14	11.01	1.94	11.03	l i
1.14	1.01	.94	1.03	
1.14	1.01	.94	1.03	
1.14	1.01	.94	1.03	
		.94	1.03	
Third Calibration	on (If required)	.94	1.03	Difference Debutes Third
Third Calibratio	on (If required) NIST		Third	Difference Between Third Average and NIST SRM*
	on (If required)	Third		
Third Calibratio	on (If required) NIST			
Third Calibratio	on (If required) NIST			
Third Calibratio	on (If required) NIST			
Third Calibration	on (If required) NIST Second			
Third Calibratio	on (If required) NIST Second tion Check (If		Third	Average and NIST SRM* Difference Between Fourth
Third Calibration	on (If required) NIST Second			Average and NIST SRM*
Third Calibration First Fourth Calibrat	on (If required) NIST Second tion Check (If	Third	Third	Average and NIST SRM* Difference Between Fourth
Third Calibration First Fourth Calibration First	on (If required) NIST Second tion Check (If NIST Second	Third	- Third Fourth	Average and NIST SRM* Difference Between Fourth
First Fourth Calibrat First First	on (If required) NIST Second Tion Check (If NIST Second Second	Third Third Average from the	- Third - Fourth NIST SRM film value Is	Average and NIST SRM* Difference Between Fourth Average and NIST SRM*
First Fourth Calibrate First First • If the difference of greater than the specific speci	NIST Second tion Check (If NIST Second the Calibration Check cified Calibration Check	Third Third Average from the eck Tolerance for the	Fourth NIST SRM film value Is nis device, consult the manu	Difference Between Fourth Average and NIST SRM*
First Fourth Calibrat First • If the difference of greater than the sper recommendations to	NIST Second tion Check (If NIST Second the Calibration Check cified Calibration Check	Third Third Average from the eck Tolerance for the back into control.	- Third - Fourth NIST SRM film value Is	Difference Between Fourth Average and NIST SRM*

Filename:

Lead Testing 614 Michigan Ave Wisc Dells

Directory:

C:\Documents and Settings\Dick Horan\My Documents\Old

G\XRF Data\Lead Calibration forms

Template:

C:\Documents and Settings\Dick Horan\Application

Data\Microsoft\Templates\Normal.dotm

Title: Subject:

Author:

Information Technology

Keywords: Comments:

Creation Date:

5/6/2008 8:04:00 PM

Change Number:

11

Last Saved On:

5/6/2008 9:39:00 PM

Last Saved By:

Dick Horan

Total Editing Time:

92 Minutes

Last Printed On:

5/6/2008 9:39:00 PM

As of Last Complete Printing

Number of Pages: 9

Number of Words:

1,567 (approx.)

Number of Characters:

8,936 (approx.)

Phase I Environmental Site Assessment – August, 2008 City of Wisconsin Dells Former Nemitz Laundry and Dry Cleaning Property

APPENDIX U / Tank Closure Site Assessment Report (July, 2008)



Tank Closure Site Assessment Report Former Nemitz Laundry Wisconsin Dells, Wisconsin

> July 24, 2008 by METCO



Excellence through experience™

This document was prepared by:

Ronald J. Anderson, P.G.

Senior Hydrogeologist/Project Manager



1421 State Road 16 → La Crosse, WI 54601 → 1-800-552-2932 → Fax (608) 781-8893 Email: rona@metcohq.com → www.metcohq.com

July 24, 2008

City of Wisconsin Dells Mike Horkan P.O. Box 655 300 La Crosse Street Wisconsin Dells, WI 53965

Dear Mr. Horkan,

Enclosed is our "Tank Closure Site Assessment Report" concerning the abandoned underground storage tank (UST) system at the Former Nemitz Laundry located in Wisconsin Dells, Wisconsin. This document presents the procedures, methods, observations, and documentation used to conduct such a project.

As required, a copy of this report will be sent to the WDNR.

We appreciate the opportunity to be of service on this project. Should you have any questions or require additional information, do not hesitate to contact me at our La Crosse office.

Sincerely,

Ronald J. Anderson PG

Senior Hydrogeologist/Project Manager

Cc: Dino Tsoris - WDNR

TABLE OF CONTENTS

INTRODUCTION					1
SCOPE OF SERVICES			• .		1
PROJECT CONCERNED PARTIES		•			 1
SITE INFORMATION		٠		٠.	 2
OBSERVATIONS					2
CONCLUSIONS		•			3
STANDARD OF CARE		•			3
APPENDIX A/ SITE MAP					4
APPENDIX B/ LABORATORY REPORT	\mathbf{r}				 5
APPENDIC C/ STATE FORM ERS – 895	51		***		6

Tank Closure Site Assessment Report - METCO Former Nemitz Laundry

INTRODUCTION

METCO was retained to perform a Tank Closure Site Assessment at the Former Nemitz Laundry located in Wisconsin Dells, Wisconsin. The purpose of this site assessment was to: 1) Document tank system abandonment, 2) Determine if petroleum products have spilled or leaked into the environment, and 3) Determine if additional investigations are needed. This report presents the data and results of this assessment.

SCOPE OF SERVICES

Duties included collecting background information, field observations, laboratory analysis of collected soil samples, and subsequent report generation. All work was done in accordance with the Department of Commerce (DCOMM) and the Department of Natural Resources (WDNR) approved methods.

PROJECT CONCERNED PARTIES

Tank System Owner

City of Wisconsin Dells Mike Horkan P.O. Box 655 300 La Crosse Street Wisconsin Dells, WI 53965 608-253-2542

General Contractor

METCO 102 Enterprise Drive P.O. Box 448 Hillsboro, WI 54634 608-489-2198

State Certified Site Assessor

METCO Ronald J. Anderson (#41861) 1421 State Road 16 La Crosse, WI 54601 608-781-8879

Tank Closure Site Assessment Report - METCO Former Nemitz Laundry

SITE INFORMATION

Site Address

614 Michigan Avenue, Wisconsin Dells, Wisconsin.

Tank Closure

On June 18, 2008, a 1,000 gallon fuel oil UST was abandoned in place. The tank could not be removed due to the existing building and underground natural gas lines. Approximately 300 gallons of fuel oil was pumped from the tank and disposed. The tank was then cut open, cleaned, and completely filled with sand.

The tank was constructed of bare steel. No cracks, leaks, or holes were noticed.

On July 14, 2008, METCO used a Geoprobe to collect two soil samples at 4-8 feet below ground surface in the area of the abandoned UST. No petroleum odors or staining were noticed in the collected soils.

OBSERVATIONS

Geology

Native soils consisted of a brown to tan, medium to coarse grained sand.

Groundwater was not encountered.

Bedrock was encountered at approximately 8 feet below ground surface.

Laboratory Results

SA-1 = 43.9 ppm DRO at 4-8 feet below ground surface.

SA-2 = <10 ppm DRO at 4-8 feet below ground surface.

Soil Sampling

The soil samples were collected for laboratory analysis with as little disturbance and exposure to the air as possible.

Using a clean shovel and gloved hand, each soil sample was collected and placed in a laboratory specified, clean, clear, glass container with a screw on, Teflon lined cap. The samples were then packed in a cooler containing ice and hand delivered to Synergy Environmental Labs located in Appleton, Wisconsin.

Tool Cleaning Methods

No sampling tools were cleaned on-site and no wastewater produced.

Tank Closure Site Assessment Report - METCO Former Nemitz Laundry

CONCLUSIONS

Soil sample SA-1 showed a low concentration 43.9 ppm DRO and soil sample SA-2 showed no detection of contamination. This was reported to Dino Tsoris of the WDNR on 7/23/08

A copy of this report will be sent to the WDNR.

STANDARD OF CARE

The analysis and conclusions expressed in this report are based upon data obtained from the subsurface evaluation at the indicated locations and from other information discussed in this report. Actual subsurface conditions may vary and may not become evident without further assessment.

The conclusions and recommendations contained in this report represent our professional opinions. All work conducted by METCO is in accordance with currently accepted hydrogeologic and engineering practices and they neither imply nor intend warranty.

We appreciate the opportunity to be of service on this project. If you have any questions or require additional information, please do not hesitate to contact us.

Former Nemitz Laundry

Appendix A/ Site Map

NEMITZ LAUNDRY 614 MICHIGAN AVENUE WISCONSIN DELLS, WISCONSIN

SITE LAYOUT

2956 ARPORT ROAD LA CROSSE W 54603 608/78-8879 608/78-8893 FAX METCO PO 80X 448 ENTERPRISE DRIVE HELLSBORO, W 54634 608/ 489-2198 608/ 489-2389

SCALE:

1 INCH = 20 FEI ENT RESULTS (7/14/08

DRAWN BY: ED DATE: 7/29/04 JOB NO: CIISI

O AT 4-8 FEET BGS AT 4-8 FEET BGS

)F 1.000 GALLON IL UST THAT 3ANDONED IN PLACE

Tank Closure Site Assessment Report - METCO Former Nemitz Laundry

Appendix B/ Laboratory Report

Synergy Environmental Lab, 1990 Prospect Ct., Appleton, WI 54914 *P 920-830-2455 * F 920-733-0631

RON ANDERSON METCO 1421 U.S. HIGHWAY 16 LA CROSSE, WI 54601

Report

22-Jul-08

Project Name	FMR NEMI	TZ PROPERTY			•	Invo	ice# E1750)4		
Project # Lab Sample ID Sample	5017504A SA-1 Soil 7/14/2008								·	<u>.</u>
Sample Date	7/14/2006	Result	Unit	LOD	LOQ Dil	Method	Ext Date	Run	Analyst	Code
General General Solids Percent		92.8	%	Lop	1	5021	EAT DATE	7/16/2008	MDK	l
Organic General Diesel Range Org	ganics	43.9	mg/kg	0.82	2.6 1	DRO95		7/21/2008	MJR	1
Lab Sample ID Sample Sample Date	5017504B SA-2 Soil 7/14/2008									
_		Result	Unit	LOD	LOQ Dil	Method	Ext Date	Run	Analyst	Code
General General		•								,
Solids Percent		88.6	%	4	1	5021		7/16/2008	MDK	1
Organic General			·							
Diesel Range Org	ganics	< 10	mg/kg	0.82	2.6 1	DRO95		7/21/2008	MJR	1

Project Name Project #

FMR NEMITZ PROPERTY

Invoice #

E17504

"J" Flag: Analyte detected between LOD and LOQ

LOD Limit of Detection

LOQ Limit of Quantitation

Code

Comment

1

Laboratory QC within limits.

All solid sample results reported on a dry weight basis unless otherwise indicated. All LOD's and LOQ's are adjusted for dilutions but not dry weight.

Authorized Signature

Michael J. Ricker

CHAIN C CUSTODY RECORD

Lab I.D. #

Synergy

vonmental lab les

Chain #	Nº		J253
Page	<u></u>	1	

Account No.: Quote No.: Project #:			_								Rush Analysis Date Required(Rushes accepted only with prior authorization) Normal Turn Around									
]	1990 Prospect Ct. • Appleton, WI 54914																
Sampler: (signature)				920-830-2455 • FAX 920-733-0				3-0631												
Project (Name / Location): Former New De				reper by				Analysis Request				sted Other Analysis								
				nv						İ										
	Address						95)					H								
		City Sta	ate Zip				Sep	3				HAL	524.2	C C	2					
		Phone			-			5		N T S S S S S S S S S S S S S S S S S S	A 802	되	PA:	8260 -TAI						
		FAX			Š		Mod				EP,	Ž L	× (E	EPA M		-				PID
10	IO -	np Grab	Filtered Y/N	No. of Containers	Sample Type (Matrix)*	Preservation	DRO (HON	LEAD	PAH	PVOC	PVOC	VOCE	VOC (5					FIC
7/14/01	920	X		1	5 ,		X													
7/14/00	940	一人		-/	<u> </u>		K	+			\parallel		+	- -	-				- -	
			 			1	╁┼	-	H	+	+	-	+-	\vdash	-	++-				+
					,		$\downarrow \downarrow$	4		_ _	- -		_		- -				- -	
					\ \ \ \ \ \ \ \ \ \ \ \ \ \ \ \ \ \ \	ļ	┼┼		H	- -	╀┤	-	- -	┼	+					
			 	<u> </u>			╁┼		H		╁┤		╫	\vdash	+	++-			+	
		_	Ī.				††	1	$ \cdot $	_	\top		\dagger	††	+		_		1-1-	1
	Collection of the state of the	Collection Date Time Cor	Invoice Compa Addres City Sta Phone FAX I.D. Collection Date Time Comp Grab	Invoice To: Company Address City State Zip Phone FAX I.D. Collection Date Time Comp Grab Filtered Y/N	Invoice To: New Yorker by Invoice To: New Yorker by Invoice To: New Yorker by Company Address City State Zip Phone FAX I.D. Collection Date Time Comp Grab Y/N Containers	920-830-2455 Former New Very Invoice To: New Company Address City State Zip Phone FAX I.D. Collection Date Time Comp Grab Y/N Containers (Matrix) 7/14/0 920 X / S	920-830-2455 • FAX 920-7 Former New Year by Invoice To: Plebeo Company Address City State Zip Phone FAX I.D. Collection Date Time Comp Grab Y/N Containers Type (Matrix)* Address Type (Matrix)* 920-830-2455 • FAX 920-733-06 Former New be Free by Invoice To: ple beco Company Address City State Zip Phone FAX I.D. Collection Date Time Comp Grab Filtered No. of Type (Matrix) Address Containers Type (Matrix) Address A Containers Type (Matrix) A Type (Matrix) A Type (Matrix) A Type (Matrix) A Type (Matrix) A Type (Matrix)	920-830-2455 • FAX 920-733-0631 Former New Fee Fy	Invoice To: Mebco Company Address City State Zip Phone FAX Collection Date Time Comp Grab Filtered No. of Type (Matrix) 7/14/03 940 X Analy Analy Analy	920-830-2455 • FAX 920-733-0631 Analysis F Invoice To: Plebco Company Address City State Zip Phone FAX I.D. Collection Date Time Comp Grab Filtered No. of Y/N Containers (Matrix) 7/11-9920 X / / 5	920-830-2455 • FAX 920-733-0631 Some New Year by	920-830-2455 • FAX 920-733-0631 Analysis Request Invoice To: Plebco Company Address City State Zip Phone FAX Collection Date Time Comp Grab Filtered No. of Y/N Containers (Matrix)* Analysis Request Sign Sign Sign Sign Sign Sign Sign Sign	920-830-2455 • FAX 920-733-0631 Some New Year by Analysis Requested	1990 Prospect Ct. • Appleton, WI 54914 920-830-2455 • FAX 920-733-0631 Analysis Requested Invoice To: Plebco Company Address City State Zip Phone FAX FAX Collection Date Time Comp Grab Filtered No. of Y/N Containers (Matrix)* (7/4/2) 930 (7/4/2) 940 (Rushes)	1990 Prospect Ct. • Appleton, WI 54914 920-830-2455 • FAX 920-733-0631 Promuer New Per Pry Analysis Requested Invoice To: Plebco Company Address City State Zip Phone FAX Collection Date Time Comp Grab Filtered No. of Y/N Containers Type (Matrix)* Type Type Type (Matrix)* Type Type Type Type Type Type (Matrix)* Type T	1990 Prospect Ct. • Appleton, WI 54914 920-830-2455 • FAX 920-733-0631 Analysis Requested Invoice To: Company	1990 Prospect Ct. • Appleton, WI 54914 920-830-2455 • FAX 920-733-0631 Analysis Requested Other Invoice To: Company Address City State Zip Phone FAX Collection Date Time Comp Grab Filtered Y/N Containers Type (Matrix) Type 930 X Type 940 Type 94	1990 Prospect Ct. • Appleton, WI 54914 920-830-2455 • FAX 920-733-0631 Former New Year Fry Analysis Requested Other Analys	1990 Prospect Ct. • Appleton, WI 54914 920-830-2455 • FAX 920-733-0631 Former New Step Preservation George Preservation Georg	

Sample Integrity To be completed by receiving lab.

Method of Shipment:

Temp, of Temp: Blank.

Cooler seal intact upon receipt:

Yes No

Received in Laboratory By:

Time Date Received By: (sign)

Tank Closure Site Assessment Report - METCO Former Nemitz Laundry

Appendix C/ State Form ERS - 8951

Tank Closure Site Assessment Report - METCO Former Nemitz Laundry

Appendix C/ State Form ERS - 8951

Forms P.	Pamite Hoper	44 - Wisc. R.	kt la
art B – To be completed by	y environmental professi	onal	
	EQUIRED SEE COMM 10. the procedures detailed in ASSE	SSMENT AND REPORTING OF SU TROLEUM STORAGE TANK SYSTE	
a. Has there been a previously	documented petroleum release a	at this site? TY TAN	
If yes, provide the Comme	rce# N/A	or DNR BRRT's#	02-11-537751
b. Number of active tanks ³ at fa	acility prior to completion of curre	, or DNR BRRT's # nt services USTs/	ASTs
(NOTE: 3. Do not include previous	ly closed systems or system compone	ents)	
c. Excavation/Trench Dimension	ons (in feet) (Photos must be prov	rided)	
EXCAVATION/TRENCH#	LENGTH	WIDTH	DEPTH
11/1			
/ Y//7\			
			
· · · · · · · · · · · · · · · · · · ·			
 3. Geology/Hydrogeology a. Depth to groundwater?(Note 4: Use these symbols 4. Receptors a. Water supply well(s) within b. Surface water(s) within 5. Sampling a. Follow the procedures de UNDERGROUND AND Alb. Complete Tables 1 and c. Attach a detailed Site Follows 	ration/Trench: Y N e. CO+ Ft b. India individually or in combination as ithin 500 ft of the facility? Y Y 1000 ft of the facility? Y 1000 ft of the facilit	appropriate. C = Clay; SLT = Silt; S If yes, specify If yes, specify PORTING OF SUSPECTED AND CONTROL TORAGE TANK SYSTEMS: A Reconficustody and laboratory analytical int of Commerce and the DNR must	DBVIOUS RELEASES FROM ommended Practice. reports).
	· · · · · · · · · · · · · · · · · · ·		
		·	
		·	
•			
······································			
	· · · · · · · · · · · · · · · · · · ·		
· · · · · · · · · · · · · · · · · · ·			
			•
· · · · · · · · · · · · · · · · · · ·			

y - 22	TAB	LE 1 SOIL F	IELD S					BORATORY AN	Field	SULTS		·
Sample ID.		ole Location & logic Descriptio	n	Sa Grab	Shelby Tube	llection Met Direct Push	Split Spoon	Depth Below Tank/Piping (feet)	Screening Result (ppm)	GR (mg/		DR((mg/k
5A-1	Mille	1/57 - 50	24,0					4-8	DIA?			43.
54-52	18/11/1	67 - 5	e. 1) a					4-3	PV/A			1. /
·									-	ļ		
· · ·				<u> </u>						<u> </u>		
-							_Ц_			 		·
				ᆜ	_出_		ᆜ					
				<u> </u>	_ 片	<u> </u>	井			 		
				౼	_片					 		
					_		- 片-					
		<u>-</u>		一	屵	_片						
· · · · · · · · · · · · · · · · · · ·			` -	十		-	붐					
	<u> </u>	ΤΔ	BLE 2	SOII	LARC	DRATOR'	V ANAL	YTICAL RESUL	TS	<u> </u>		
·								TRIMETHYL		· 		
Sample ID#	BENZENE	TOLUENE	ETHY	LBENZ	ZENE	MTE	BE.	BENZENES (TOTAL)			NAPHTALEN	
	ug/kg	ug/kg ug/kg		ug/kg		ug/kg		ug/kg	ug/kg		uç	g/kg
			<u> </u>		1			! 	·			
					1			1				
		1	1		+ +						<u> </u>	
		11/	1		1							
		. 11	. 1	\		1						
		11	7			7/ 1					<u>,,</u>	
		1	1	1		11						
		1 1				12 1						
i	(1	1	1						i i		
					1							· · · · · · · · · · · · · · · · · · ·
					70 Year							
				\frac{1}{2}	100 To 170							
					10 mm 2 mm 2 mm 2 mm 2 mm 2 mm 2 mm 2 mm							
					1 1 1 1 1 1 1 1 1 1 1 1 1 1 1 1 1 1 1							
					1							
(. TANK S)	(STEM SITE A		COMPA	NY INF	FORMA	TION		7 ,				
(. TANK S)	STEM SITE A		COMPA	NY INF	FORMA	TION States		Vidersin		91	86/	
(. TANK S)	STEM SITE A	SSESSMENT	COMPA	NY INF	ik Syste	m Sițe Ass	essor Sig			Certification		
ank System	STEM SITE A	SSESSMENT (COMPA	NY INF	ik Syste	TION Site Ass	essor Sig		C			

APPENDIX V / List of On-Site Chemicals & Disposal Invoice (May, 2008)

Subject: Chemical Inventory at Nemitz Laundry **From:** Ron Anderson <rona@metcohq.com> **Date:** Fri, 02 May 2008 10:36:09 -0500 **To:** "2-Jason P." <jasonp@metcohq.com>

Here is a list of the inventoried chemicals. Please get pickup and disposal costs. Thanks, Ron

- 1) 2 gallons of Staticol (w/PCE).
- 2) 1 quart of Spray-on mop oil.
- 3) 1 pint of Cal Strip (w/Titanium Sulfate and Sulfuric Acid).
- 4) 1 pint of Skid.
- 5) 4-12 ounce bottles of Bongo Tannin Removal.
- 6) 1 cup of General Formula 209 (w/Mulsolite).
- 7) 1 pint and 1 cup of Street #3 Solution (w/Condusol).
- 8) 0.5 cup of Street #2 Solution.
- 9) 0.5 cup of Street #1 Charge Solvent.
- 10) 15 pounds of Dry Powder Nugard.
- 11) 15 gallons (in drum) of Street #?.
- 12) 15 gallons (in plastic jug) of unknown liquid.
- 13) 15 gallons (in 3 buckets) of DW Davies Boiler Oxygen Avenger (Corrosive 8).
- 14) 2 gallons of Antifreeze.
- 15) 2 gallons of Titanium Stripper.
- 16) 30 gallons of Perc located in dry cleaning machine (will need to be pumped out).
- 17) 16 dry filters with Perc.

Mitch (608) 221-0744

Mitch Oalgleish

@ Society-kleen.com

Dino
NewitzWhydrite
Chief Kleen



SAFETY-KLEEN SYSTEMS, INC 5400 LEGACY DRIVE PLANO, TX 75024

DUNS NO: 05-397-6551 FED ID NO: 39-6090019 ORIGINAL INVOICE

Account Number Invoice Number Invoice Date Terms

0003246602 M004985190 07/08/08 Net 30

BILL TO ADDRESS METCO 1421 STATE ROAD 16 LA CROSSE, WI 54601-2980 SERVICE LOCATION
NEMITZ LAUNDRY COMPANY
614 MICHIGAN AVE
WISCONSIN DELLS, WI 53965-1132

SK Service Facility
BR MADISON

Special Billing Code # 003 52

Facility Phone 608-221-0714

TOTAL TAX

TOTAL AMOUNT DUE

Service Date 07/03/2008

Service Number 0003246603

0.00

\$3,454.00

Department #	Department	Release #	Transporter	Manifest #	Tax Status/#	PO Number
QUANTITY	DESC./REFERENC	E NUMBER	·	RICE PER	SALES TAX	ITEM TOTAL
1.000	TOTAL PROJECT MAN 0000088844-13-000		·	0.0000 EA	0.00	0.00
3454.000	TOTAL PROJECT MAN 0000010224-00-000			1.0000 EA	0.00	3,454.00
				SUBTOTAL		3.454.00

ok R 1/15/08 Please Pay be billed. Client to be

Comments

The leading provider of responsible cleaning, environmental and re-refining solutions.

Please detach and enclose this coupon with your payment



SAFETY-KLEEN SYSTEMS, INC 5400 LEGACY DRIVE PLANO, TX 75024
Safety-kleen

Account Number

Invoice Number

Invoice Date

Service Number

0003246602

M004985190

07/08/08

0003246603

PLEASE RETURN THIS PORTION WITH PAYMENT.
MAKE ANY ADDRESS CORRECTIONS BELOW.

Date Due

Amount Due

08/07/08

\$3,454.00

OMOO49851900003246602200003454001

3041 1 MB 0.369

11 12 140E000

SAFETY-KLEEN
PO BOX 650509
DALLAS, TX 75265-0509

METCO
1421 STATE ROAD 16
LA CROSSE WI 54601-2980